Document Stage: Draft Project Number: 55346-001 July 2023

Nepal: Urban Resilience and Livability Improvement Project – Improvement to Road, Drains and Other Infrastructure in Five Towns (Tilottama, Devdaha, Sainamaina, Lumbini and Sidharthnagar) in Western Urban Corridor

Prepared by the Department of Urban Development and Building Construction, Government of Nepal for the Asian Development Bank.

# CURRENCY EQUIVALENTS (as of 20 May 2023)

| Currency unit | - | Nepalese rupee (NPR) |
|---------------|---|----------------------|
| NPR 1.00      | = | \$ 0.01              |
| \$ 1.00       | = | NPR 131.91           |

# ABBREVIATIONS

| ADB<br>BES<br>BOQ<br>CBD<br>CBS<br>CHS<br>CRO<br>DSC<br>DOTM<br>ECC<br>EHSO<br>EIA<br>EMP<br>EPA<br>EPA<br>EPR<br>GoN<br>GRM<br>IBAT<br>IEE<br>ISCPC |   |   |
|--|---|---|
| IUCN<br>IUDP   | - | International Union for Conservation of Nature                |
| LPG  | - | Integrated Urban Development Plans<br>Liquefied Petroleum Gas |
| MoFE   | - | Ministry of Forests and Environment                           |
| MOM  | - | Management, Operation and Maintenance                         |
| MoUD   | _ | Ministry of Urban Development                                 |
| NWP  | _ | National Water Plan   |
| OHS  | _ | Occupational Health and Safety                                |
| PCR  | - | Physical Coordination Unit                                    |
| PIU  | - | Project Implementation Unit                                   |
| PMCDC  | - | Project Management and Capacity Development Consultant        |
| PCU  | - | Project Management Unit                                       |
| PPE  | - | Personal Protective Equipment                                 |
| REA  | - | Rapid Environmental Assessment                                |
| RM   | - | Rural Municipality  |
| RoW  | - | Right of Way  |
| RPs<br>RUDP  | - | Resettlement Plans<br>Regional Urban Development Project      |
| SDC  | - | Supervision and Design Consultants                            |
| SECs   | _ | Small Ethnic Communities                                      |
| SPS  | - | Safeguard Policy Statement, 2009                              |
|  |   |   |

- WHO World Health Organization
- WUC Western Urban Corridor

#### WEIGHTS AND MEASURES

| %              | _ | Percentage                |
|----------------|---|---------------------------|
| °C             | _ | degree Celsius            |
| µg/m³          | - | Microgram per cubic meter |
| dBA            | _ | decibels audible          |
| ha             | _ | Hectare                   |
| km             | _ | Kilometer                 |
| m <sup>3</sup> | _ | cubic meter               |
| mm             | _ | Millimeter                |

#### NOTE

In this report, "\$" refers to United States dollars.

This initial environmental examination is a document of the borrower. The views expressed herein do not necessarily represent those of ADB's Board of Directors, Management, or staff, and may be preliminary in nature. Your attention is directed to the "terms of use" section on ADB's website.

In preparing any country program or strategy, financing any project, or by making any designation of or reference to a particular territory or geographic area in this document, the Asian Development Bank does not intend to make any judgments as to the legal or other status of any territory or area.

## CONTENTS

|      |          |  | Pages      |
|------|----------|--|------------|
| EXE  | CUTIVE   | SUMMARY  | I          |
| I.   | INTRO    | DDUCTION   | 1          |
|      | A.       | Background   | 1          |
|      | B.       | Subproject Scope and Location  | 2          |
|      | C.       | Purpose of Initial Environmental Examination   | 4          |
|      | D.<br>E. | Methodology<br>Structure of IEE Report   | 4<br>5     |
| II.  |          | CY, LEGAL AND ADMINISTRATIVE FRAMEWORK   |            |
| 11.  |          |  | 5          |
|      | А.<br>В. | ADB Safeguard Policy Statement, 2009<br>National Environmental Legislations                                | 5<br>8     |
|      | C.       | International Environmental Agreements   | 15         |
|      | D.       | Applicable Environmental Standards   | 16         |
| III. | DESC     | RIPTION OF THE PROJECT   | 18         |
|      | A.       | Tilottama Municipality Subprojects   | 18         |
|      | B.       | Siddharthanagar Municipality Subprojects   | 27         |
|      | C.       | Devdaha Municipality Subprojects   | 32         |
|      | D.<br>E. | Sainamaina Municipality Subprojects<br>Lumbini Sanskritik Municipality Subprojects                         | 38<br>42   |
| IV.  |          | RIPTION OF BASELINE ENVIRONMENT  | 51         |
|      | А.       | Project Influence Area   | 51         |
|      | B.       | Physical Environment   | 51         |
|      | C.       | Biological Environment   | 64         |
|      | D.       | Socio-economic and Cultural Environment  | 77         |
|      | E.       | Site Environmental Features  | 86         |
| V.   |          | CIPATED ENVIRONMENTAL IMPACTS AND MITIGATION MEASURES  | 118        |
|      | A.       | Planning and Design Phase  | 118        |
|      | В.<br>С. | Pre-Construction Phase Impact and Mitigation Measures<br>Construction Phase Impact and Mitigation Measures | 123<br>125 |
|      | D.       | Operational Phase Impacts and Mitigation Measures  | 123        |
|      | E.       | Cumulative Impacts and Mitigation Measures   | 139        |
|      | F.       | Unanticipated Impacts during Construction and Operation  | 139        |
| VI.  | ENVIF    | RONMENTAL MANGEMENT PLAN   | 140        |
|      | Α.       | Institutional Arrangement  | 140        |
|      | B.       | Environmental Management Plan (EMP)  | 146        |
|      | C.<br>D. | Environmental Monitoring Program<br>Capacity Development Training  | 172<br>174 |
|      | E.       | Environmental Management and Monitoring Plan Implementation Cost   | 1/4        |
|      |          | (Indicative)   | 176        |
| VII. | INFOF    | RMATION DISCLOSURE, CONSULTATION AND PARTICIPATION   | 179        |
|      | A.       | Consultation and Participation   | 179        |
|      | B.       | Public Consultation Conducted  | 179        |
|      | C.       | Future Consultations during Detailed Design Stage  | 182        |
|      | D.       | Information Disclosure   | 182        |

| VIII. | GRIEVANCE REDRESS MECHANISM   | 183 |
|-------|-------------------------------|-----|
| IX.   | MONITORING AND REPORTING      | 187 |
| Х.    | CONCLUSION AND RECOMMENDATION | 188 |

# TABLES

| <ul> <li>Table 1: Subprojects Requiring Environment Assessment as per GoN-EPR, 2020</li> <li>Table 2: Relevant Government Laws and Regulations</li> <li>Table 3: International Environmental Agreements and standards ratified by GoN</li> <li>Table 4: Standards for Ambient Air Quality</li> <li>Table 5: Standards for noise levels for both GoN and WHO</li> <li>Table 6: Existing Condition and Proposed Scope of the Drivertole – Shivapur</li> <li>Table 7: Existing Condition and Proposed Scope of Pathardanda -Tinau Road</li> <li>Table 8: Proposed Scope for Cold Storage</li> <li>Table 9: Agricultural produce to be Stored in Cold Storage</li> <li>Table 10: Bahluhipul Medical college Batatol Mukhiya Tol Piparahiya road section</li> <li>Table 11: Banchauki Mayadevi Path Mildanda Buddha Circuit Road Section</li> <li>Table 12: Ward 8 Hat Bazar – Maya Devi Marga - Banaha Devdaha - Judhapani Link Road</li> <li>Table 13: Existing Condition and Proposed Saina Maina Ring Road 2 (Duimuhan Chowk- The Composed Scient Action Action Scient Action Action Scient Action Scient Action Scient Action Action Scient Action Action Action Action Action Action Scient Action A</li></ul> |  |
|--|--|
| Table 15: Description of FAO's Soil Type<br>Table 16: Community Forest along and nearby Panbari-Saljhandi Road -Sainamaina<br>Table 17: Community Forest along and nearby the road alignments -Devdaha<br>Table 18: Major Vegetation found in the Project Area<br>Table 19: List of Mammals found in the Project Area<br>Table 20: List of Birds found in the Project Area<br>Table 21: List of Herpetofauna found in the Project Area<br>Table 22: List of Fishes found in the Project Area<br>Table 23: List of Fishes found in the Project Area<br>Table 23: List of trees to be cut down and saved in the Road Subprojects<br>Table 24: Key Biodiversity Areas<br>Table 25: Details of Protected Areas<br>Table 26: Species with Potential to Occur<br>Table 27: Present Land Use in Project Area<br>Table 28: Population Distribution in the Project Affected Municipality (Caste/ Ethnicity)<br>Table 29: List of Monuments around the Project Area within Rupandehi District  | 40<br>62<br>65<br>70<br>70<br>71<br>71<br>71<br>71<br>71<br>71<br>74<br>77<br>81 |
| Table 30: Site Environmental Features of the Road Projects Proposed in Devdaha Municipal   | 89   |
| Table 31: Site Environmental Features of the Road Projects Proposed in Lumbini Sanskri   | ithik  |
| Municipality   | 92   |
| Table 32: Site Environmental Features of the Road Projects Proposed in Saina Maina Municipal   | ality  |
| Table 33: Site Environmental Features of the Road Projects Proposed in Tilottama Municipal   | 98   |
| Table 34: Site Environmental Features of the Road Projects Proposed in Siddharthana  | 101  |
| Municipality   | agar   |
| Table 35: Environmental Management Plan Matrix (Construction Phase) – Applicable for   | 104  |
| Project Components   | r all  |
| Table 36: Environmental Management Plan – Operational Phase – Roads and Dra  | 147  |

| Table 38: Environmental Monitoring ProgramTable 39: Environmental Monitoring Plan (Sampling & Analysis)Table 40: Sample Lecture and Seminar Training Program for Environmental ManagementTable 41: Indicative Environmental Management Plan Budget for Bill of Quantities (BOQ)Table 42: Summary of Public consultations conducted for the subprojects in Western Ur  | 170<br>172<br>174<br>175<br>177  |
|---|--|
| FIGURES   |  |
| Figure 1: Location of Project Towns<br>Figure 2: Proposed Roads, Drains and Infrastructures in Five Municipalities<br>Figure 3: Location of Subprojects in Tilottama Municipality<br>Figure 4: Location of Proposed Cold Storage Site & Access Roads<br>Figure 5: Location of Proposed Cold Storage Site & Access Roads<br>Figure 6: Layout Plan of the Proposed Cold Storage with other Facilities<br>Figure 7: Location of Subprojects in Siddharthanagar Municipality<br>Figure 8: Typical Cross Section of Road of Bimanghaat to North Road<br>Figure 9: Location of Subprojects in Devdaha Municipality<br>Figure 10: Location of Subprojects in Sainamaina Municipality   | 3<br>4<br>22<br>25<br>26<br>27<br>31<br>32<br>37   |
| Figure 10: Location of Subprojects in Samamana Municipality<br>Figure 11: Location of Subprojects in Lumbini Sanskritik Municipality<br>Figure 12: Location of Proposed Bus Terminal Area<br>Figure 13: Layout of Lumbini Bus Terminal Development Plan<br>Figure 14: Conceptual drainage design at Bus Terminal<br>Figure 15: Location of Proposed Bus Terminal Area<br>Figure 16: Proposed Municipal Building Site, Access Road and Building Footprint<br>Figure 17: Photographs of the Road Sections proposed in Municipalities of West Urban Corr   |  |
| Figure 18: Tilottama Municipality<br>Figure 19: General View of Timottama Town<br>Figure 20: Devdaha Municipality<br>Figure 21: General View of DevdahaTown<br>Figure 22: Sainamaina Municipality<br>Figure 23: General View of Sainamaina Town<br>Figure 24: Lumbini Municipality<br>Figure 25: General View of Subarthnagar Town<br>Figure 26: Sidharthnagar Municipality<br>Figure 27: General View of Sidharthnagar Town<br>Figure 28:Soil Classification of the Rupandehi District<br>Figure 29: Monthly Climatology in the Project Area<br>Figure 30: Integrated hydrological hazard map of the Rupandehi District<br>Figure 31: Community Forest along and nearby the Panbari-Saljhandi Road (Sainamaina)<br>Figure 33: Community Forest nearby the Drivertole-Shivapur Road (Tilottama)<br>Figure 35: Lumbini Crane Sanctuary with in Lumbini Master Plan Area<br>Figure 36: Present Land Use of the 5 Municipalities<br>Figure 37: Lumbini World Heritage Site<br>Figure 38: Lumbini Master Plan | $\begin{array}{c} 49\\ 52\\ 53\\ 56\\ 57\\ 58\\ 59\\ 61\\ 62\\ 63\\ 64\\ 76\\ 88\\ 69\\ 74\\ 78\\ 84\\ 85\\ \end{array}$ |

| Figure 39: Monuments around the Project Area within Rupandehi District  | 87  |
|---|-----|
| Figure 40: Subproject components nearby the Lumbini World Heritage Site | 88  |
| Figure 41: Implementation Arrangement for Safeguard Implementation      | 141 |
| Figure 42: Public Consultation in the Western Urban Towns               | 181 |
| Figure 43: Grievance Redress Procedures – URLIP                         | 185 |

# APPENDICES

| Appendix 1: Details of Tree Survey                                   | 192 |
|--|-----|
| Appendix 2: COVID 19 Guideline                                       | 207 |
| Appendix 3: Minutes of Consultations at Western Urban Corridor Towns | 210 |
| Appendix 4: Sample Grievance Registration Form                       | 234 |
| Appendix 5: Sample Environmental Site Inspection Report              | 235 |

#### **EXECUTIVE SUMMARY**

The Urban Resilience and Livability Improvement Project (URLIP) will support to improve municipal infrastructures and governance of the selected project municipalities, thereby contributing to achieve inclusive economic growth and improved livability. This will be achieved through the following three outputs: (i) Output 1: Municipal infrastructure for resilience developed; (ii) Output 2: Tourism assets revitalized, and management improved; and (iii) Output 3: Capacity of municipalities, provincial governments, and Department of Urban Development and Building Construction (DUDBC) strengthened. The DUDBC under the Ministry of Urban Development (MOUD) is the executing agency and is responsible for technical and project management matters including engineering, safeguards, and social aspects. The project will support seven municipalities (Pokhara, Janakpur, Devdaha, Lumbini Sanskirtik, Sainamaina. Siddharthanagar, and Tilottama). The Implementing Agencies are municipalities.

**Subproject scope.** This sub-project covers the infrastructure improvements to be carried out under Output 1 of the URLIP at the five municipalities of Devdaha, Lumbini Sanskrithik, Sainamaina, Siddharthnagar and Tilottama. These five municipalities form part of West Urban Corridor (WUC). Proposed infrastructure improvements are as follows: **Tilottama Municipality** Improvements to Roads and Drains amounting to a total length of 13.17 km at two locations. Construction of a 40,000 metric ton (MT) Cold Storage Facility on a 35,576 sq. m land. **Siddharthnagar Municipality**. Improvements to roads and drains of total length 23.7 km at 27 road sections. **Devdaha Municipality**. Improvements to roads and drains of total length 16.18 km at 3 road sections. **Sainamaina Municipality**.Improvements to roads and drains of total length 14.73 km at two road section. **Lumbini Sanskritik Municipality** Improvements to roads and drains of total length 3.95 kms at two road sections; Bus terminal building and Municipality office building.

**Categorization.** The proposed WUC Sub-project is classified as Environmental Category "B" per ADB's Safeguards Policy Statement (SPS), 2009 and accordingly this initial environmental examination (IEE) has been prepared. Per Government of Nepal (GON) regulations, Roads and Drainage components, bus terminal, and municipal building require conducting a Brief Environmental Study (BES) while the Cold Storage Facility require preparation of the IEE Report. The implementing agency shall prepare and submit BES and IEE reports to the Ministry of Urban Development, the line agency, for review and issue of Environmental Clearance.

**Description of the Environment.** The improvement of roads and drains works under the subproject will be implemented along existing road alignments in urban and peri-urban areas in each of the five municipalities. The existing roads are either earthen, damaged bituminous carpet or damaged cement concrete road. Majority of the road lengths have suffered wear and tear with cracks, potholes, broken edges and depressions that impact the safety of the users. Additionally, the drainage system is poor that currently results in localized flooding in the low-lying areas. A brief profile of each of the municipalities is provided in the paragraphs below:

**Tilottama Municipality** is located in Rupandehi District of Lumbini zone. The municipality lies in Province No. 5 spreading between 27°33' to 27°39' N latitude and 83°25' to 83°33'E longitudes. Tilottama municipality has Rohini River and Devdaha municipality in the east, Tinau river and Siyari and Shuddhodhan village in the west, Butwal sub-metropolitan municipality in the north and Omasatiya village and Siddharthnagar municipality in the south. The total area of this municipality is 126.2 sq. km. There are 17 wards with a population of 149,657 (2021 census). Landuse of Tilottama Municipality is undergoing changes from agricultural / vacant / open areas to built-up areas. Large tracts are still under agriculture, and community forests.

**Siddharthanagar Municipality** lies on the southern part of Rupandehi District of Lumbini Province and is located at 83°26 E longitude and 27°31' N latitude. With the total area of 36.03 sq. km. the municipality is located at an altitude of 110 meters above MSL and has a tropical climate. The maximum temperature noted is 45.20°C and minimum temperature reached 2.40°C while average rainfall is 1436.5 mm. SIddharthnagar has 13 wards with a population of 76,307 (Census 2021 Initial Report). 77% of the land area is agricultural and rest are residential and public spaces. However, the Municipality is rapidly developing considering its proximity to the new International Airport and agricultural areas are being converted to residential and commercial areas. There are a number of park spaces within the Municipality besides the plantation along the bank of the Danda River.

**Devdaha municipality** lies in Rupandehi district of province 5. It is located 57 km east of Lumbini. The municipality has a population of 75,658 (Census 2011) and a number of households 14,667 with a population density of 552 person/ sq.km. The municipality is surrounded by Nawalparasi district in the east, Butwal sub-metropolis in the west, Tilotama municipality in the west, Palpa district in the north and Omsatiya rural municipality in the south. The total area covered by the municipality is 136.96 sq. km and is divided into 12 wards. Devdaha is a historically significant place as it is identified as the maternal hometown of Queen Mayadevi, the mother of Lord Sakyamuni Buddha. It is believed that Prince Siddhartha had spent few years of his childhood at Devdaha. The land use of this municipality is dominated by forest which covers approximately 74.89 sq.km (54.69%) followed by cultivation area of 47.41 sq. km (34.62%) and residential area of 9.33 sq. km (6.82%). Municipality has a sub-tropical climate with temperature ranging from minimum 6°C to 43°C. The average annual rainfall is 1174 mm.

**Sainamaina municipality** covers an area of 162.18 sq. km and has a population of 55822 based on the 2011 census the population and expected to reach to 66282 by 2019 on the basis of growth rate of 2.17% per year. It consists of 11 wards. The northern portion of the Municipality is hilly and forested (about 57% of the total area) while the southern portion is non-forested.

**Lumbini Sanskritik** is a municipality situated in Rupandehi District of Lumbini Province in Nepal. Lumbini, a Buddhist pilgrimage site where Lord Buddha was born, lies at the centre of this Municipality, making the area an important pilgrimage and tourist site. It has a population of 72497 (Census 2011) within a total area of 112.21 sq.m and is divided into 13 wards. Owing to its religious, cultural and archaeological importance, Lumbini was declared a UNESCO World Heritage Site in 1997. This site is located within the larger Lumbini Master Plan area developed in 1978. To assist in its economic development, it was declared a 'cultural municipality' in 2014, following a notification of the Government of Nepal. The declaration helped to boost tourism activities in the region, which is also one of the major sources of income for the local people. The tree survey along these road alignments has revealed the presence of 226 trees of various tree species.

In Sainamaina, Devdaha and Tilottama, a portion of the road alignments pass through community forest areas. Innovative design solutions such as splitting the road midway and creating tree islands, reducing width of road at certain sections and straightening road alignments etc. are incorporated locally to conserve the trees. In cases where it is not possible to retain, and the trees need to be cut, compensatory afforestation is proposed. Roads passing through forests included in the subproject are existing earthen roads that provide access to habilitations and schools located in forests within the municipal area. Project will improve all weather connectivity to local community. No notable impacts envisaged as these are existing, and there will be no notable increase in traffic.

Screening with Integrated Biodiversity Assessment Tool (IBAT) confirms that there is no ecologically sensitive area within 10-km radius of the subproject locations in each of the towns. Lumbini Crane sanctuary located within the Lumbini heritage master plan area and surrounding farmlands are habitat for threatened species of Sarus cranes (IUCN VU category) and is an important bird area. In Lumbini Sanskrithik, proposed municipal building site is about 600 m from the outer boundary of Lumbini master plan area within which UNESCO World Heritage Site (the birthplace of Lord Buddha) is located. The nearest project area i.e., access road from proposed bus terminal ends at Vishnupura Road that runs along the periphery wall of the Lumbini heritage area. The work on these project components do not impact the Heritage Site. Mitigation measures for addressing "chance-finds", dust, noise etc., have been included in the EMP.

Potential Environmental Impacts and Mitigation Measures. Potential negative impacts were identified, especially those concerning pre-construction, construction and operation phases. Planning principles and design considerations have been reviewed and incorporated into the site planning and design process wherever possible. Measures such as local changes in alignment and cross section design are considered for minimizing the removal of trees. However, 170 of total 226 trees would be impacted from the implementation of the road improvement sub-project. 56 trees including the Simal (Bombax cieba) tree species, which are considered protected species in Nepal, present in Lumbini and Siddharthnagar towns (6 number of trees along the project roads) are saved. No Simal trees will be cut for the project. There are also Sissoo (Darbargia sissoo) tress, which are popular for housing nests of mainly local birds, some of which are saved, and 11 trees, of which 8 are present in the Siddharthnagar sub-project area, needs to be removed for the project. Various measures such survey of trees for active nests prior to removal, avoiding breeding season etc., included in the EMP to avoid any impacts. Compensatory afforestation in the ratio of 1:10 (i.e., 10 trees to be planted for one tree cut) will be taken up. None of the components however are located close to Lumbini crane sanctuary or farmlands. Sites are in urban areas in Lumbini, and the sites of bus terminal and municipal building although has agricultural lands around, these are being converted into residential layouts. No impacts therefore envisaged. Various measures included to avoid any damage or disturbance to flora fauna while working in community forests or works close to agricultural lands in Lumbini.

The road designs are combined with improvements in drainage systems that are achieved by incorporating lateral drains and cross drainage structures to ensure safe conveyance of storm water during rainfall events. Appropriate drainage planning and design of municipal building and bus terminal compnents will be ensured to accommodate the existing drainage lines in the sites. Due to low-lying of proposed site with access road on higher elevation, detailed drainage assessment will be conducted during the detailed design of Bus Terminal Building in Lumbini, and a proper drainage system will be put in place to avoid flooding / water logging of the facility and the surrounding area. The existing drainage channel that runs thought the site will be suitably accommodated as lined open channel of adequate capacity, along with necessary provision of lateral drains and cross drainage works. Prior permission from Irrigation Department/Canal agency will be obtained. Various design considerations are already included in conceptual designs such as raising ground level of the site, providing a proper drainage channel section to convey water through existing coverts, and taking all necessary measures to avoid flooding in and around the site. These will be further reviewed and finalized during the detailed design. The proposed bus terminal, municipal building and cold storage facilities are provided with necessary amenities such as water supply, sanitation including on-site treatment, solid waste management facilities, parking etc. The measures taken up ensured that the environmental impacts arising due to the project design or location are not significant. The roads and drain works will involve straightforward construction. Works in densely populated areas and busy roads may have significant but temporary impacts. Potential construction-related impacts include noise, dust generation, silt generation, soil and water contamination from chemicals spills and leaks, construction waste generation, and occupational and community health and safety risks including the spread of COVID-19, among others. These are localized, temporary and avoidable, mitigated and/or minimized to acceptable limits with the implementation of mitigation measures in the Environmental Management Plan (EMP). All road works will be confined on existing road and side drains alignments, and within existing rights-of-way (ROWs). The construction of cold storage facility, bus terminal building and municipality building will be confined within the available area.

Environmental Management Plan. An Environmental Management Plan (EMP) has been developed and included as part of this IEE, which outlines the following: (i) mitigation measures for environmental impacts during implementation; and (ii) an environmental monitoring program, and the responsible entities for mitigating, monitoring, and reporting. Also, in accordance with this EMP, the Contractor will be required to prepare a site-specific environmental management plan (SEMP). Contractor will submit its SEMP for approval to the Project Implementation Unit (PIU). The EMP and SEMP will (i) ensure that the activities are undertaken in a responsible nondetrimental manner; (ii) provide a pro-active, feasible, and practical working tool to enable the measurement and monitoring of environmental performance on site; (iii) guide and control the implementation of findings and recommendations of the environmental assessment conducted for the subproject; (iv) detail specific actions deemed necessary to assist in mitigating the environmental impact of the subproject; and (v) ensure that safety recommendations are complied with. Copies of the EMP and SEMP shall be kept on-site during the construction phase. The Contractor will be responsible for the organization, direction, and execution of environmental management related activities during construction of the proposed subproject. The Contractor will also undertake all activities in accordance with the relevant environmental requirements, including consent documentation and other regulatory and/or statutory and contractual reguirements.

The Environmental Monitoring Program suggested in the EMP would need to be carried out by the Contractor during the construction period. The Environmental Monitoring Program would involve monitoring the air quality, surface water quality, groundwater quality, noise levels etc. The results of the Environmental Monitoring Program should be included in the periodic reports submitted by the Contractor to the PMCDC / PIU / PCU, as the case may be.

**Implementation Arrangement**. The Ministry of Urban Development acting through Department of Urban Development and Building Construction (DUDBC) will be the Executing Agency (EA) and the respective municipalities will be Implementing Agency (IA) of the WUC Sub-project. The Project Coordination Unit (PCU) under the DUDBC will be responsible for the overall implementation of the project and ensure compliance to ADB environmental safeguards requirements. The PCU will work closely with the Project Implementation Unit(s) (PIUs) at the Municipality level. The Project Management and Capacity Development Consultants (PMCDC) and Design and Supervision Consultant (DSC) will each include an Environmental Safeguard Specialist who will support in the efficient overall implementation of environmental safeguards of the project. The PMCDC will submit quarterly monitoring reports to PCU, and the PCU will send semi-annual monitoring reports to ADB. ADB will post the semi-annual environmental monitoring reports on its website as part of its disclosure requirements.

The Contractor will be required to (i) obtain all statutory clearances (other than Environmental Clearance) prior to commencement of civil works; (ii) establish an operational system for managing environmental impacts; (iii) prepare a SEMP based on the EMP of this IEE, and submit to PIU for approval; (iv) carry out all of the monitoring and mitigation measures set forth in the approved SEMP; and (v) implement any corrective or preventative actions set out in safeguards monitoring reports that the PCU will prepare from time to time to monitor implementation of this

IEE, EMP, and SEMP. The Contractor shall allocate an adequate budget and resources for compliance with these EMP measures, requirements and actions.

**Consultation, Information Disclosure and Grievance Redress Mechanism.** The WUC Subproject has undertaken meaningful consultations during the project preparatory stage Forty-one public consultations were conducted in all the municipalities put together to elicit the stakeholders view on the project. These consultations were held with the public representatives, elected members at the ward level and the residents during December 2022 - June 2023. As part of the process, information on the sub-project components were provided to the participants at these consultations. Their views were incorporated into the IEE and in the planning and development of the subproject. This draft IEE will be made available to the public through the ADB, DUDBC / PCU websites. The consultation process will be continued during project implementation, to ensure that stakeholders are fully engaged in the project and could participate in its development and implementation. A project-specific Grievance Redress Mechanism (GRM), described in this draft IEE, will be established to receive, record, and redress public complaints in a time bound and effective manner.

**Monitoring and Reporting**. PCU and PIU, with support from DSC and PMCDC, will be responsible for monitoring the project implementation and compliance with EMP requirements. The Contractor will submit monthly reports to the PIU with jurisdiction over the subproject. The PIU will submit quarterly environmental monitoring reports to PCU. The PCU shall consolidate quarterly reports from the PIUs and prepare semi-annual environmental monitoring report (SEMRs) which shall be submitted to ADB. PCU and ADB will post the cleared SEMRs on the project website and ADB website, respectively. ADB will monitor the project on an ongoing basis until a project completion report is issued.

Conclusion and Recommendations. The proposed subproject is unlikely to cause any significant adverse impacts to the environment and people. Potential negative environmental impacts are mainly associated with construction and can be mitigated through proper engineering practice and the mitigation measures included in the EMP. Various planning and design measures are integrated to mitigate operational phase impacts. Site specific drainage measures are needed at the proposed Bus Terminal in Lumbini, and these are included in the preliminary designs and specified in the EMP. The citizens of the five towns in WUC will be the major beneficiaries of this subproject that will result in key environmental benefits such as, but not limited to, reduction in flooding areas, improved road and pedestrian safety to users resulting from improved road infrastructure and drainage facilities. This IEE is prepared based on the preliminary designs of roads and drains, and feasibility study /conceptual designs of bus terminal, municipal building ang cold storage facilities. This IEE shall be updated by the PCU, with support from PMCDC, based on final detailed design and submitted to ADB for review, clearance, and disclosure. No work can commence until the updated IEE is approved by ADB and disclosed and provided to the Contractor, and the SEMP is approved by the PIU. Based on the findings of the IEE, the classification of the project as Category "B" is confirmed. PCU will obtain environmental clearance from the Ministry of Urban Development prior to invitation of bids or award of contract.

# I. INTRODUCTION

## A. Background

1. The Urban Resilience and Livability Improvement Project (the project) aims to improve livability and sustainability of urban services by project municipalities. The project is aligned with the following impact: inclusive economic growth and improved living standards.<sup>1</sup> The project will have the following outcome: improved resilience, livability and sustainability of urban service delivery by project municipalities. The project will develop municipal infrastructures aligned with the priorities set in the municipalities' investment plans. The project supports seven municipalities: Tilottama, Siddharthnagar, Sainamaina, Lumbini Sanskirtik, Devdaha, Janakpur and Pokhara. Five out of seven municipalities are from the West Urban Corridor (WUC) viz, Tilottama, Siddharthnagar, Sainamaina, Lumbini Sanskirtik and Devdaha. The Department of Urban Development and Building Construction (DUDBC) on behalf of Ministry of Urban Development (MoUD) will be the Executing Agency and individual project municipalities will be the Implementing Agency. The project will support the following three outputs.

2. **Output 1: Municipal infrastructure for resilience improved.** Investments will use an integrated approach by ensuring a well-coordinated urban infrastructure system and, where feasible, employing green solutions to reduce inundation, improve mobility, and promote nonmotorized transport through cycle lanes and footpaths. Together, these investments aim to improve the livability of residents, support the sustainable growth of tourism, and enhance local economies. The project will (a) construct or rehabilitate 150 kilometers (km) of stormwater drains; (b) reconstruct 100 km of the urban roads with at least 45 km of footpaths with old age, women, children, and people with disabilities responsive features and cycle lane to promote non-motorized transport, and (c) construct cold storage in Tilottama to ensure food security during climate and disaster events.

3. Output 2: Tourism assets revitalized, and management improved. The project adopts a combination of strategic planning, infrastructure development and customer service to support natural, cultural, and heritage-based tourism by enacting protective zoning around natural and heritage sites, expanding tourism activities and promoting visitor's universal access and positive experience.<sup>2</sup> Output 2 will support to: (a) prepare and execute seven natural and heritage management plans through gender equality and social (GESI)-responsive, participatory approaches, (b) improve seven cultural and natural heritage sites with GESI-responsive tourism infrastructure and recreation amenities such as cycle route connecting seven lakes of Pokhara municipality, Bindabasini area street, Phewa organic trail, Pokhara Santiban Batik (Forest) conservation, Janakpur Ratnasagar, Lumbini global park, and Panchase eco-development, (c) improve 150,000 square meters of green spaces – Siddharthnagar Dandha River Corridor and greening initiatives of public spaces in all municipalities - with gender and climate-resilient inclusive design feature, and (d) ensure at least 30% of the socio-economic development program spend on socioeconomic infrastructure and activities related to tourism and GESI. The project will construct at least seven GESI-friendly public toilets in cultural and natural heritage sites and support Lumbini Sarus Crane Conservation and Biodiversity Awareness.

4. **Output 3: Capacity of communities, municipalities, province, and Department of Urban Development and Building Construction strengthened**. The project supports implementing prioritized reforms, municipalities' digital transformation, institutional strengthening and capacity building actions. Key actions of output 3 include increasing own source revenue by

<sup>&</sup>lt;sup>1</sup> Government of Nepal, National Planning Commission. 2020. Fifteenth-Year. Kathmandu.

<sup>&</sup>lt;sup>2</sup> Cultural, natural, and heritage assets under municipalities' jurisdiction.

implementing a comprehensive financial management improvement plan (CFMIP) – an institutional reform measure for revenue enhancement (broadening own source revenue coverage, digital tax billing and collection, and tax administration), budgeting procedure for better expenditure management, internal and external audit, procurement and asset management, and financial management procedures. The second action is to address carbon emissions and climate and disaster-related risks by preparing decarbonization and risk-sensitive urban plans and enforcing development control<sup>3</sup>, preparing seven heat action plans to ensure well-coordinated response actions during an extreme heat event tailored to high-risk groups, establishing Pokhara municipal emergency operation center, installing an electronic building permit system that factors in climate and disaster-risk zoning and will also support the issuance of digital tax bills. The third action is strengthening institutions and capacity by establishing and equipping O&M units in each municipality, maintaining a robust database of public assets, including infrastructure, utilities, cultural and natural heritage sites, and public land, constructing an energy-efficient and disaster-

resilient municipal office building for Lumbini Sanskrithik municipality, conducting training and workshop for staff, including eligible women staff and female-elected representatives of cities, provinces, and DUDBC, on municipal finance, natural ecosystems, decarbonization, and urban resilience planning, and support internship, skill improvement in traditional and local art, and tourist guide certification programs for women and disadvantage group implemented.<sup>4</sup>

#### B. Subproject Scope and Location

5. This sub-project covers the infrastructure improvements carried out under Output 1 of the URLIP at the five municipalities of Devdaha, Lumbini Sanskrithik, Sainamaina, Siddharthnagar and Tilottama. These five municipalities are also known as the West Urban Corridor (WUC), and Figure 1 shows the location of towns. Towns are located close about 10-20 km from each other, The infrastructure improvements carried out under the WUC subproject in five municipalities include are as below: roads and drains works of 73 km long covering 38 roads in five WUC municipalities, a bus terminal and municipal office building in Lumbini Sankritik municipality and a cold storage facility in Tilottama municipality.

<sup>&</sup>lt;sup>3</sup> Including seismic microzoning and multi-hazard disaster risk assessment of Pokhara.

<sup>&</sup>lt;sup>4</sup> GESI action plan (accessible from the list of linked documents in Appendix 2).



Figure 1: Location of Project Towns

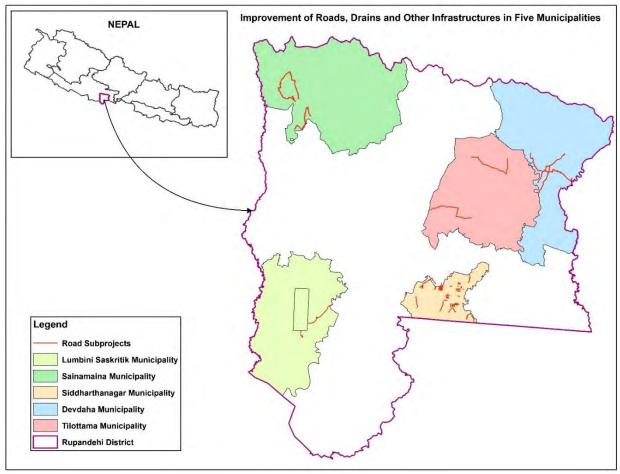


Figure 2: Proposed Roads, Drains and Infrastructures in Five Municipalities

# C. Purpose of Initial Environmental Examination

6. This subproject is classified as Category B for environment per ADB SPS 2009, and this IEE is prepared accordingly. The objective of the IEE is to provide an overview of the environmental issues viz., legal compliance, environmental impacts, mitigation measures to be employed, monitoring and reporting aspects to be covered during the implementation and operation of the WUC subproject by the PCU, PIU, its Consultants and Contractors. This is to ensure that the project is implemented in an environmentally responsible manner, ensuring that all negative effects are prevented or mitigated, and positive impacts are enhanced.

#### D. Methodology

7. This IEE report was prepared by carrying out site visits, conducting stakeholder consultations, and primary and secondary data collection, assessing the existing environmental conditions at the sub-project locations, identifying the potential environmental impacts that may occur during project implementation and developing the relevant mitigation measures including monitoring. Baseline environmental monitoring for air quality, noise level, surface water quality and groundwater quality will be done before the start of construction activities. The Integrated Biodiversity Assessment Tool (IBAT) was used to screen potential risks on the protected areas or critical habitat that may exist around the project sites.

8. During the IEE study, public consultations were conducted with the ward representative, officials of respective municipalities and community people. Their views were incorporated into the IEE and in the planning and development of the subproject. This IEE is prepared based on the preliminary designs of roads and drains, and feasibility study /conceptual designs of bus terminal, municipal building ang cold storage facilities.

# E. Structure of IEE Report

- 9. The report has been structured to include the following chapters:
  - (i) Introduction;
  - (ii) Policy, Legal, and Administrative Framework;
  - (iii) Description of the Project;
  - (iv) Description of the Environment;
  - (v) Anticipated Environmental Impacts and Mitigation Measures;
  - (vi) Environmental Management Plan;
  - (vii) Information Disclosure, Consultation, and Participation;
  - (viii) Grievance Redress Mechanism;
  - (ix) Monitoring and Reporting;
  - (x) Conclusion and Recommendations.

# II. POLICY, LEGAL AND ADMINISTRATIVE FRAMEWORK

# A. ADB Safeguard Policy Statement, 2009

10. ADB requires the consideration of environmental issues in all aspects of ADB's operations, and the requirements for environmental assessment are described in ADB SPS, 2009. ADB environmental safeguards are triggered if a project is likely to have potential environmental risks and impacts. A project is classified based on the most environmentally sensitive component, and assigned with one of the four environmental categories (A, B, C, or FI) defined in the SPS. These categories are as follows.

- (i) Category A: Project that is likely to have significant adverse environmental impacts which are irreversible, diverse, or unprecedented. These impacts may affect an area larger than the sites or facilities subject to physical works. An environmental impact assessment (EIA), including an environmental management plan (EMP), is required.
- (ii) Category B: Project with potential adverse environmental impacts that are less adverse than those of category A projects. These impacts are site-specific, few if any of them are irreversible, and in most cases mitigation measures can be designed more readily than for category A projects. An initial environmental examination (IEE), including an EMP, is required.
- (iii) **Category C:** Project that is likely to have minimal or no adverse environmental impacts. An EIA or IEE is not required, although environmental implications need to be reviewed.
- (iv) **Category FI**: Project is classified as category FI if it involves the investment of ADB funds to, or through, a financial intermediary.

11. Initial screening using ADB's rapid environmental assessment (REA) checklist was conducted for the subproject and results of the rapid assessment show that the project is unlikely to cause any significant adverse impacts, and therefore classified under Category B per ADB

SPS. Thus, this IEE report has been prepared following ADB SPS requirements for project with Category B classification.

12. **Environmental Assessment**. Environmental assessment shall include a description of environmental and social baseline to provide an understanding of current conditions forming the benchmark against which subproject impacts are assessed. Environmental impacts and risks will be analyzed for all relevant stages of the project cycle, including design and planning stage, construction, operations, decommissioning, and post-closure activities such as rehabilitation or restoration. This IEE may be used as a model document for other future roads and roadside drains subprojects.

13. **Environmental Planning and Management**. The PCU shall prepare an environmental management plan (EMP) to be included in the IEE report. The EMP shall describe and address the potential impacts and risks identified by the environmental assessment. The level of detail and complexity of the EMP and the priority of the identified measures and actions will be commensurate with the subproject's impact and risks. The EMP shall include the proposed mitigation measures, environmental monitoring and reporting requirements, emergency response procedures, related institutional or organizational arrangements, capacity development and training measures, implementation schedule, cost estimates, and performance indicators.

14. **Public Disclosure**. The PCU shall submit the following to ADB for review, clearance and disclosure. ADB will disclose acceptable reports received and endorsed by the DUDBC on ADB website so affected people, other<sup>5</sup> stakeholders, and the public can provide meaningful inputs into the subproject design and implementation.

- (i) Draft / updated / final IEE upon receipt;
- (ii) a new or updated IEE and corrective action plan prepared during subproject implementation, if any, upon receipt; and
- (iii) environmental monitoring reports submitted during subproject implementation upon receipt.

15. **Consultation and Participation**. The PCU and PIU shall carry out meaningful consultation<sup>6</sup> with affected people and other concerned stakeholders, including civil society, and facilitate their informed participation. The consultation process and its results are to be documented and reflected in the environmental assessment report.

16. **Grievance Redress Mechanism**. The PCU shall establish a mechanism to receive and facilitate resolution of affected peoples' concerns, complaints, and grievances about the subproject's environmental performance. The grievance mechanism shall be scaled to the risks and adverse impacts of the subproject.

<sup>&</sup>lt;sup>5</sup> Per ADB SPS, 2009, prior to disclosure on ADB website, ADB reviews the "borrower's/client's social and environmental assessment and plans to ensure that safeguard measures are in place to avoid, wherever possible, and minimize, mitigate, and compensate for adverse social and environmental impacts in compliance with ADB's safeguard policy principles and Safeguard Requirements 1-4." Upon its receipt of acceptable safeguard documents and endorsement by PCU, ADB discloses the same on ADB website.

<sup>&</sup>lt;sup>6</sup> Per ADB SPS, 2009, meaningful consultation means a process that (i) begins early in the project preparation stage and is carried out on an ongoing basis throughout the project cycle;1 (ii) provides timely disclosure of relevant and adequate information that is understandable and readily accessible to affected people; (iii) is undertaken in an atmosphere free of intimidation or coercion; (iv) is gender inclusive and responsive, and tailored to the needs of disadvantaged and vulnerable groups; and (v) enables the incorporation of all relevant views of affected people other stakeholders into decision making, such as project design, mitigation measures, the sharing of development benefits and opportunities, and implementation issues.

17. **Monitoring and Reporting**. The PCU shall monitor, measure and document the progress of implementation of the EMP. If necessary, PCU will identify the necessary corrective actions, and reflect them in a corrective action plan. PCU will prepare and submit to ADB semi-annual environmental monitoring reports that describe progress with implementation of the EMP and compliance issues and corrective actions, if any. For subprojects likely to have significant adverse environmental impacts during operation, reporting will continue until ADB issues a project completion report.

18. **Unanticipated Environmental Impacts**. Where unanticipated environmental impacts become apparent during subproject implementation, PCU shall update the environmental assessment and EMP or prepare a new environmental assessment and EMP to assess the potential impacts, evaluate the alternatives, and outline mitigation measures and resources to address those impacts.

19. **Pollution Prevention and Control Technologies**. During the design, construction, and operation of the subproject the PCU and PIU shall apply pollution prevention and control technologies and practices consistent with international good practice, as reflected in internationally recognized standards such as the International Finance Corporation (IFC) World Bank Group's Environmental, Health and Safety Guidelines. These standards contain performance levels and measures that are normally acceptable and applicable to subprojects. When the government regulations differ from these levels and measures, the subproject shall achieve whichever is more stringent. If less stringent levels or measures are appropriate in view of specific subproject circumstances, DUDBC through PCU will provide full and detailed justification for any proposed alternatives that are consistent with the requirements presented in ADB SPS.

20. **Occupational Health and Safety**. The PCU shall ensure that workers are provided with a safe and healthy working environment, considering risks inherent to the sector and specific classes of hazards in the subproject work areas, including physical, chemical, biological, and radiological hazards. PCU shall ensure to take steps to prevent accidents, injury, and disease arising from, associated with, or occurring during the course of work by (i) identifying and minimizing, so far as reasonably practicable, the causes of potential hazards to workers; (ii) providing preventive and protective measures, including modification, substitution, or elimination of hazardous conditions or substances; (iii) providing appropriate equipment to minimize risks and requiring and enforcing its use; (iv) training workers and providing them with appropriate incentives to use and comply with health and safety procedures and protective equipment; (v) documenting and reporting occupational accidents, diseases, and incidents; and (vi) having emergency prevention, preparedness, and response arrangements in place.

21. **Community Health and Safety**. The PCU shall ensure to identify and assess the risks to, and potential impacts on, the safety of affected communities during the design, construction, operation, and decommissioning of the project, and will establish preventive measures and plans to address them in a manner commensurate with the identified risks and impacts.

22. PCU shall ensure to apply preventive and protective measures for both occupational and community health and safety consistent with international good practice, as reflected in available national standards on Environmental, Health and Safety. Where national standards are not available, internationally recognized standards such as the World Bank Group's Environmental, Health and Safety Guidelines will be adhered to<sup>7</sup>. PCU shall also adhere to necessary protocols in response to emerging infectious diseases such as the corona virus disease (COVID-19)

<sup>&</sup>lt;sup>7</sup> World Bank Group, 2007. Environmental, Health, and Safety General Guidelines. Washington, DC. .

consistent with the guidelines of relevant government healthcare agencies and the World Health Organization.

23. **Physical Cultural Resources**. The PCU is responsible for siting and designing the subproject to avoid significant damage to physical cultural resources. Such resources likely to be affected by the subproject will be identified, and qualified and experienced experts will assess the subproject's potential impacts on these resources using field-based surveys as an integral part of the environmental assessment process. When the proposed location of a subproject component is in areas where physical cultural resources are expected to be found as determined during the environmental assessment process, chance finds procedures shall be included in the EMP.

24. **Environmental Audit**. When the subproject involves existing activities or facilities, PCU is responsible to ensure that relevant external experts will perform environmental audits to determine the existence of any areas where the subproject may cause or is causing environmental risks or impacts. If the subproject does not foresee any new major expansion, the audit constitutes the environmental assessment for the subproject.

25. **Bidding and Contract Documents**. IEE, which contains the EMP, shall be included in bidding and contract documents and verified by PIU. The PCU and PIU shall also ensure that bidding and contract documents include specific provisions requiring contractors to (i) comply with all other conditions required by ADB<sup>8</sup> and (ii) to submit to PIU, for review and approval, a site specific environmental management plan (SEMP), including (i) proposed sites/locations for construction work camps, storage areas, hauling roads, lay down areas, disposal areas for solid and hazardous wastes; (ii) specific mitigation measures following the approved EMP; (iii) monitoring program as per SEMP; and (iv) budget for SEMP implementation, among others as may be required. No work can commence prior to approval of SEMP. A copy of the EMP and/or approved SEMP will be always kept on site during the construction period. Non-compliance with, or any deviation from, the conditions set out in the EMP and/or SEMP constitutes a failure in compliance and shall require corrective actions.

26. **Conditions for Award of Contract and Commencement of Work**. PCU shall not award any works contract under the subproject until (i) relevant provisions from the EMP are incorporated into the works contract; (ii) this IEE is updated to reflect subproject's detailed design and PCU has obtained ADB's clearance of such updated IEE; and (iii) For GoN requirements MoUD approves Brief Environmental Study (BES)/IEE (i.e., compliance with EPR, 2020) and other necessary permits from relevant government agencies shall be obtained. For "design, build, and operate" type contracts, PCU shall ensure no works for a subproject which involves environmental impacts shall commence until (i) relevant provisions from the EMP are incorporated into the works contract; and (ii) this IEE is updated to reflect subproject's detailed design and PCU has obtained ADB's clearance for such updated IEE.

# B. National Environmental Legislations

27. Most of the national policies and laws of GoN are oriented towards achieving environmentally sound economic development and growth, and conservation of natural resources

<sup>&</sup>lt;sup>8</sup> Contractors to comply with (i) all applicable labor laws and core labor standards on (a) prohibition of child labor as defined in national legislation for construction and maintenance activities; (b) equal pay for equal work of equal value regardless of gender, ethnicity, or caste; and (c) elimination of forced labor; and with (ii) the requirement to disseminate information on sexually transmitted diseases, including HIV/AIDS, to employees and local communities surrounding the project sites..

and cultural heritage of the country. The following are the summaries of the relevant policies, acts and regulations, and guidelines.

28. The Constitution of Nepal, 2015. This is the fundamental law of the country, and the sections pertaining with environmental protections are as follows:

- (i) Article 30 (1) of the constitution guarantees a "clean environment" as a fundamental right and elaborates that "every citizen shall have the right to live in a clean and healthy environment".
- (ii) Article 30 (3) encourages the state to formulate necessary legal frameworks to balance the environment and development.

29. Nepal has enacted comprehensive environmental policies and laws that cover a broad range of environmental and sector issues. Environmental Protection Act (EPA) of 2019 and Environmental Protection Regulations (EPR) of 2020 are two important legal frameworks for environmental protection. According to the EPA and EPR, all development projects should first be screened using criteria that are based on the scale of project stipulated in the Schedules 1, 2 and 3 of EPR to determine the level of environmental assessment required. Projects that could result in some environmental impacts are required to conduct brief environment study (BES) BES, projects having the moderate environmental impacts are required with initial environmental examination (IEE), and large projects that could result in major and adverse environmental impacts are required to go undergo an environmental impact assessment (EIA) process. The EPA makes necessary arrangements to disclose EIA reports to the general public to render opinions and suggestions.

30. **Environment Protection Act 2019 (2076 BS).** The act emphasis on new aspects like provisions of BES, IEE and EIA under the jurisdiction of local authority, provincial government, and central government. This act is pre-requirement for any type of development project in the country to comply the environment safeguards. Article 2 (3) 1 of this act has given provision of environmental assessment. This clearly mentions that the environment assessment is prerequisite before implementation of any project. The detail of the criteria is indicated in Environment Protection Rules 2020.

31. **Environment Protection Rules 2020 (2077 BS).** This rule has defined thresholds and equivalent environmental assessment (i.e., BES, IEE and EIA). As per EPR 2020, for the upgrade, expansion, rehabilitation and reconstruction of 10 to 50 km length national highway or feeder road requires Initial Environmental Examination (IEE). In addition to this, the establishment of cold storage with the capacity to store more than 1000 metric tons requires IEE. As per EPR 2020, following requirement are necessary for IEE.

| S.N. | Subproject Component   | Parameter | Unit | Total<br>Quantity | Environment Study<br>Requirement<br>(EPR,2020) |
|------|--|-----------|------|-------------------|--|
| 1.   | Road and Drains Component at all Five Municipalities             | Length    | Kms  | 72.52             | BES  |
| 2.   | Bus Terminal at Lumbini Sanskrithik<br>Municipality              | Area      | Sq.m | 11,775            | BES  |
| 3    | Municipal Office Building at Lumbini<br>Sanskrithik Municipality | Area      | Sq.m | NA                | BES  |
| 4    | Cold Storage Facility at Tilottama                               | Area      | Sq.m | 35,476            | IEE  |
|      | Municipality   | Storage   | Tons | 3,000             |  |

Table 1: Subprojects Requiring Environment Assessment as per GoN-EPR, 2020

| S.N. | Subproject Component | Parameter | Unit | Total<br>Quantity | Environment Study<br>Requirement<br>(EPR,2020) |
|------|----------------------|-----------|------|-------------------|--|
|      |                      | Capacity  |      |                   |  |
|      |                      | Warehouse | Tons | 5,000             |  |
|      |                      | Capacity  |      |                   |  |

Other relevant government laws and regulations. The implementation of subprojects 32. proposed under the project will be governed by government environmental acts, rules, policies, and regulations.

Table 2 summarizes the applicable national and local laws, regulations, and standards 33. for environmental assessment and management, including applicable international environmental agreements.

|      | Table 2: Relevant Government Laws and Regulations |   |  |  |  |
|------|---|---|--|--|--|
| S.N. | Policies, Acts,                                   | Relevant Provisions   |  |  |  |
|      | Regulations,                                      |   |  |  |  |
|      | Guidelines  |   |  |  |  |
| 1    | Fifteenth Five Years<br>Plan,<br>2020–2024, Nepal | <ul> <li>Requires all projects to be formulated and constructed based on methods that optimally utilize local skills and resources and generate employment opportunities.</li> <li>Attention is paid towards minimizing the impacts of climate change and protecting environment. It aims to minimize adverse impacts on people, property, culture, environment and economy by disasters.</li> <li>The policy aims to integrate disaster risk management in all development activities in order to reduce loss of people and property.</li> </ul>   |  |  |  |
| 2    | National<br>Transportation Policy,<br>2058 BS     | <ul> <li>transport system that promotes and sustains the economic, social, cultural and tourism development of Nepal as a whole.</li> <li>For the attainment of the above through and objectives the following strategies will be followed: (i) The Government shall clearly indicate the limit and scope of work to be done from the central level and take responsibility of transport structure to be constructed from the central level. (ii) Making the decentralized governance system more strengthened and by maximum utilizing the source and means of local level, the development and promotion of transport system shall be done from the local level itself. (iii) Maximum private Sector involvement will be encouraged in the expansion and preservation of the transport system.</li> </ul> |  |  |  |
| 3    | Forest Act 2076 (2019)                            |   |  |  |  |

Table 2: Relevant Government Laws and Regulations

| S.N. | Policies, Acts,  | Relevant Provisions  |  |
|------|--|--|--|
|      | Regulations,<br>Guidelines   |  |  |
|      |  | situated in the same geographical and ecological belt and has such<br>landscape where forest can be developed shall be provided for the<br>purpose of planting trees at least in the area equal to the forest area<br>that has to be used.   |  |
| 4    | Forest Regulations,<br>2079 (2022)                                     | <ul> <li>Pertaining to Rule 87 (2) in case of the development project related to the use of forest land, the coordination has to be done with the concerned division forest office during the feasibility study and environmental study.</li> <li>Rule 88, Application needs to be submitted in case of use of national forest land from the feasibility study and application need to submitted to the Ministry of Forests and Environment through the subjective ministry</li> <li>Rule 89, following Rule 88, the Ministry of Forests and Environment direct Division Forest Office through its respective department for the detail field information and the that information should also be submitted to provincial ministry.</li> <li>Rule 90, following Rule 89, Division Forest Office should submit the information with field monitoring (if necessary) to the Ministry of Forests and Environment. The ministry will ensure the use of forest land if the applicable information and letters are received, and give permission to the respective project by binding in the rule's states in the Forest Regulations.</li> <li>Rule 91, following the Rule 90, after the decision made by the government of Nepal for the permission to use the forest land, development project should make the availability of the applicable land for the forest development as per the Forest Act (2076), Section 42 (2).</li> <li>Rule 92, following the Rule 91, in case of failure in the availability of the applicable land, it has to go through the Land Acquisition Facilitation Committee respective department should give permission to the project for the Collection of amounts in the government fund as per the land purchases for development project specified in Shedule-51.</li> <li>Rule 93 (5), the compensation of loss of 1 tree loss should be made with plantation of 10 trees with the amount base on the cost of the trees in the ratio of 1:10 and Rule 93 (5), the amount must include bi-annual production or purchase of trees, trees transportation, afforestation o</li></ul> |  |
| 5    | Conservation<br>Area<br>Government<br>Management<br>Area Rules<br>2001 | <ul> <li>Contains a number of regulatory measures to minimize<br/>environmental impacts within the forests, national parks, wildlife<br/>reserves and conservation areas. Prior to implementation, the EPA<br/>2076 B.S. (2019 AD) requires a proponent to undertake BES, IEE<br/>or EIA for a proposed project and have the report approved by the<br/>concerned ministries. The introduction of the exotic species on the<br/>specific location may requires an IEE before the implementation of<br/>the project as per the EPR, 2020 Appendixes 1, 2 and 3 Rule 3 a, b,<br/>and c.</li> </ul>   |  |
| 6    | Ancient<br>Monument  | <ul> <li>It was enacted to integrate the conservation and protection of<br/>ancient monument and archeological properties. The act mentions</li> </ul>   |  |

| S.N. | Policies, Acts,  | Relevant Provisions   |  |  |
|------|--|---|--|--|
|      | Regulations,   |   |  |  |
|      | Guidelines   | ony analont monuments and artistic chiests of hundred years and   |  |  |
|      | Preservation<br>Act, 2013<br>(1956) and<br>Rules, 1989<br>(and amended<br>till date) | <ul> <li>any ancient monuments and artistic objects of hundred years old<br/>shall be regarded archeologically important objects and Department<br/>of Archeology (DoA) shall preserve such objects.</li> <li>As per the Act and rules, works as such excavation, laying of water,<br/>sewer lines, repairing road etc., in the monument protection /<br/>conservation zone, require prior permission of Department of<br/>Archaeology. Application in the prescribed format need to be<br/>submitted to DOA.</li> </ul>  |  |  |
| 7    | Water Resource Act,<br>1992  | Water Resource Act, 1992 of clauses 3, 7, 18, 20, 22 and 24 implies state ownership of any surface/stream bodies of Nepal and stresses the utilization of water resources by any individual or organization without causing harm to others. It embodies that the Government of Nepal can fix, monitor and formulate regulations pertaining to water quality standards, pollution tolerance levels and development of water resources. It prohibits any action that may pollute water resources surpassing the threshold value. It has prioritized use of water resources in the successive order: drinking/domestic use, irrigation, fishery, electricity, water transport, and recreation. It urges that utilization of resources should be carried out without causing any considerable damage to the environment such as soil erosion, floods, landslides and other similar natural hazards. The Act fails to address the license mandatory for the extraction of water even from the land owner.  |  |  |
| 8    | Water Resource<br>Regulation, 1993   | <ul> <li>Water Resources Act was published in Nepal Gazette in (2050/5/1).<br/>Persons, who interested to use the water resources on<br/>institutionalized basis, may form a consumer's association<br/>consisting of at least Seven persons as officials and members.<br/>There shall be a Water Resources Committee in each District for<br/>the purpose of issuing license pursuant to Sub-section (1) of<br/>Section 8 of the Act in order for the utilization of Water Resources<br/>contained within Nepal. Government of Nepal, may, giving due<br/>consideration for the types, structure, capacity of the project relating<br/>to utilization of wat16 of the Act, prohibit from using the house or<br/>land situated within the area of the project specifying the fixed<br/>distance for the site for a specified worker resources for the purpose<br/>of Sub-section (3)</li> </ul>   |  |  |
| 9    | Irrigation Rules,<br>2000 (Amendment in<br>2060)                                     | <ul> <li>Irrigation Rules, 2000 Chapter 2 has the provision of the formation of the user's association in a format as prescribed in schedule –1 and the procedure for the transfer of the project. Under Rule 12, Users' association may plant trees on the side or right of way of a Canal, Branch or Secondary Canal, Minor or Tertiary Canal, Water course or Field Channel after the approval of community forest work - plan according to the prevailing Forest Act and Rules from the concerned Forest Office. In the course of determining the place for plantation there shall be coordination with concerned Irrigation Office. Until the work plan pursuant to Sub rule (1) is approved, Users' Association may sell the rotten or fallen trees lying on the side of Canal, Branch or Secondary Canal, Minor or Tertiary Canal, Water course or Field Channel and the trees which need pruning may be pruned upon the approval of committee.</li> <li>Similarly, under the Chapter 6, there is the provision of irrigation project which shall be constituted to implement the large-scale</li> </ul> |  |  |

| S.N. | Policies, Acts,<br>Regulations,                               | Relevant Provisions   |  |
|------|---|---|--|
|      | Guidelines  | irrigation project as designated by the GoN. It also deals with the function, duties and power of the designated project committee, staff and the establishment of the Project Unit Office.   |  |
| 10   | Irrigation Policy<br>(2013)                                   | <ul> <li>Irrigation Policy document sets out the rationale for subsector<br/>development and policy objectives and approach for project<br/>development, water user associations, irrigation service charges<br/>and irrigation system operation and maintenance</li> </ul>   |  |
| 11   | Soil and Watershed<br>Conservation Act,<br>2039 BS            | <ul> <li>In order to properly manage the watersheds of Nepal, the Soil and<br/>Watershed Conservation Act 1982 was enacted. Section 3 of the<br/>Act empowers GoN to declare any area as a protected watershed<br/>area. Section 4 of the Act provides that a watershed conservation<br/>officer has the authority to implement the following works in<br/>protected watershed areas:</li> <li>Construct and maintain dam, embankment, terrace improvements,<br/>diversion channels and retaining walls,</li> <li>Protect vegetation in landslide-prone areas and undertake<br/>afforestation programs, and</li> <li>Regulate agricultural practices pertinent to soil and watershed<br/>conservation.</li> <li>Under Section 10 of the Act, power is extended to the Watershed<br/>Conservation Officer to grant permission to construct dams,<br/>drainage ditches, canals, cut privately owned trees, excavate sand,<br/>boulders and soil, discharge solid waste, and establish industry or<br/>residential areas within any protected watershed. The Act outlines<br/>the essential parameters necessary for proper watershed<br/>management (including rivers and lakes). The Act is applicable to<br/>protected watersheds.</li> </ul> |  |
| 12   | Soil and Watershed<br>Conservation<br>Regulations, 2042<br>BS | <ul> <li>In exercise of the powers conferred by Section 25 of the Soil and<br/>Watershed Conservation Act 1982, the Government of Nepal has<br/>framed Soil and Watershed Conservation Regulations, 2042 BS.<br/>Pursuant to sub-rule (1) of rule 10 natural calamity clause (a), (b),<br/>(c), (d), (e), (f), (g) of section 10 of the Act and (h) if anyone has to<br/>do the work mentioned in the reason to do so. An application has to<br/>be submitted to the Watershed Conservation Officer in the format of<br/>open schedule 4 (2) After receiving the application as per sub-rule<br/>(1), the watershed protection officer in case of any action contrary to<br/>the purpose of the Act, in the format of Schedule 5 as per schedule.<br/>will allow.</li> </ul>  |  |
| 13   | Water Induced<br>Disaster<br>Management Policy<br>2015 (2072) | <ul> <li>The latest policy of Government of Nepal which recognizes the climate change as one of the main causes for the water induced disaster in Nepal.</li> <li>This policy is introduced to achieve the objectives of the National Water Resources Strategy and National Water Plan on water induced disaster management sector through participation and coordination of public, cooperatives and private sector institutions. It encourages people to participate with voluntary contribution of land for flood protection works.</li> <li>It has the main objective of making the infrastructures sustainable and has the policy on involving communities, cooperatives and private sector. It stresses the need for medium and long-term disaster prevention and control programs and make them climate resilient and environment friendly.</li> </ul>   |  |

| S.N. | Policies, Acts,<br>Regulations,                                       | Relevant Provisions   |  |  |
|------|---|---|--|--|
| 14   | Guidelines<br>Land Acquisition<br>Act, 2034 BS<br>(1978AD)            | <ul> <li>Government can acquire land at any place in any quantity by giving<br/>compensation pursuant to the act for any public purposes or for<br/>operation of any development project initiated by government<br/>institutions.</li> </ul>   |  |  |
| 15   | Labor Act, 2074 (2017<br>AD)  | <ul> <li>This labor Act was made under the management of parliament<br/>under sub-clause 1 of clause 296 of Constitution of Nepal. Sub-<br/>section 3 of Section 2 states that the employees should not be<br/>compelled to other work other than they are assigned for. In<br/>addition, Sub-section 5 of Section 2 states about prohibition of child<br/>labor in any organization and sub-section 6 of Section 2 states that<br/>there should not be any kind of discrimination among the<br/>employee's regard of religion, ethnicity, gender, origin, language or<br/>intelligence or other kind of characters.</li> </ul>   |  |  |
| 16   | Child Labor<br>(Prohibition and<br>Regulation) Act, 2056<br>(2000 AD) | <ul> <li>As per section 3 of this act, no child having not attained the age of<br/>14 years shall be engaged in works as a laborer.</li> </ul>  |  |  |
| 17   | Solid Waste<br>Management Act,<br>2068 (2011 AD)                      | <ul> <li>This act has been formulated with a goal of minimizing solid waste<br/>production from the target area by setting rules and regulation on<br/>solid waste management (SWM) in the country in order to develop<br/>better environment for the systematic and effective management of<br/>solid waste and to involve all the concern stakeholders in SWM<br/>practice. The main features of this act are discussion of 3R principle<br/>(Reduce, Reuse and Recycle). 3R principle seems to be very<br/>beneficial as it not only increases the life of landfill site but also save<br/>the money, which could be used for other infrastructure<br/>development. Section 4 of the act assign the local body to manage<br/>or use the solid waste discharged or dumped in collection center,<br/>transfer station or treatment plant or collected during cleaning.</li> </ul>  |  |  |
| 18   | Solid Waste<br>Management Rules,<br>2070 (2013 AD)                    | <ul> <li>The solid waste management rule was formulated as per the provision made in article 50 of the Solid Waste Management Act, 2068. This regulation has emphasized the segregation of waste at source, and mentioned that the responsibility of proper disposal, and management of source belongs to the producers themselves. Section 3 of the rule describes the segregation, and management of solid waste. It has been mentioned that it is essential to segregate degradable, and non-degradable solid waste at the source.</li> </ul>  |  |  |
| 19   | The National Parks<br>and Wildlife<br>Conservation Act,<br>(1973AD)   | <ul> <li>This Act deals with the conservation and management of wildlife and habitat. The Act restricts entry into national parks without prior permission of the concerned authority. Hunting of animals or birds, building or occupying houses, shelters or structures, occupying, clearing or planting or growing in any part, cutting, felling, removing or overshadowing any tree and removing any quarry or any other activities in national parks are banned.</li> <li>Wildlife Reserve Regulation, 1977, entry, construction of houses or sheds, clearance of forest and forest products, quarrying and overnight stay in a reserve area is prohibited unless authorized in writing by the relevant GoN authority.</li> <li>Buffer Zone Management Regulation, 1994, clearance of forests and forest products, acquisition of land, use of quarry sites and hunting in buffer zones is restricted unless written approval of the relevant GoN authority is obtained.</li> </ul> |  |  |

| S.N. | Policies, Acts,<br>Regulations,<br>Guidelines | Relevant Provisions   |
|------|---|---|
| 20   | Local Self<br>Governance Act<br>(1999AD)      | <ul> <li>This Act gives Local Government the functions, duties and power to,<br/>among others; (i) conserve and protect their local environment and<br/>natural resources; (ii) plan, implement and / or operate and maintain<br/>local water supply projects; (iii) implement and / or arrange for<br/>implementation local sanitation / sewerage and drainage projects;<br/>(iv) protect cultural heritage and religious sites and / or (v) monitor<br/>project activities within their jurisdictions.</li> </ul> |
| 21   | National Tourism Act<br>(1978AD)              | <ul> <li>This Act facilitates to increase tourist arrival in the country and<br/>encourages tourists and their handling agents in Nepal to minimize<br/>environmental impact during their visit. The Act also shows serious<br/>concerns about visitors' health, facilities and welfare and empowers<br/>the Government to generate tourism revenue and establish plough-<br/>back mechanism for tourism infrastructure development.</li> </ul>   |

# C. International Environmental Agreements

34. Table 3 below lists of the international environmental agreements that Nepal is party to, and their relevance with WUC Project.

| International   | Year* | Relevant Provisions  | Remarks   |
|---|-------|--|---|
| Convention  | . oui |  |   |
| World Heritage<br>Convention  | 1978  | Parties to ensure the<br>protection and conservation<br>of the cultural and natural<br>heritage situated onterritory<br>of, and primarily belonging<br>to the State. World Heritage<br>sites are identified as per<br>this convention.   | The project components will<br>not impact physical cultural<br>resources and natural<br>heritage during project<br>implementation and<br>operation. |
| Convention on<br>Wetlands of<br>International Importance<br>Especially as<br>Waterfowl Habitat (Ramsar<br>Convention) | 1987  | Parties to conserve and<br>wisely use wetlands (i.e.,<br>maintaining their ecological<br>character) as a contribution<br>towards achieving<br>sustainable development<br>locally and throughout the<br>world. This convention will<br>identify the Ramsar areas.                                 | The project components are<br>not located in wetlands as<br>classified as Ramsar site.  |
| Convention on<br>Biodiversity (CBD)   | 1992  | Parties to require the<br>environmental assessment<br>ofprojects that are likely to<br>have significant adverse<br>effects on biological<br>diversity with a view of<br>avoiding or minimizing such<br>effects. The CBD also<br>identified the biodiversity<br>identified the hot spot<br>areas. | The project will not impact<br>biodiversity hot spot area in<br>thecountry.   |
| UN Framework Convention<br>on Climate Change  | 1992  | Parties to take<br>precautionary measures to<br>anticipate, prevent or   | The project will help the Government of Nepal comply with this agreement.   |

# Table 3: International Environmental Agreements and standards ratified by GoN

| International<br>Convention   | Year* | Relevant Provisions   | Remarks   |
|---|-------|---|---|
|   |       | minimize the causes of<br>climate change and<br>mitigate its adverseeffects.  | Theproject will ensure<br>implementation of resilience<br>of farmers to climate<br>change improved.   |
| Basel Convention on the<br>Control of Trans boundary<br>Movements of Hazardous<br>Wastes and their Disposal | 1996  | Parties to, among others,<br>minimize the amount and<br>toxicity of hazardous waste<br>generated, manage the<br>hazardous and other<br>wastes they generate in an<br>environmentally sound<br>manner and as close as<br>possible to the source of<br>generation.  | The project will ensure<br>implementation of its EMP<br>as measure to avoid or<br>minimize the generation<br>and disposal of any<br>hazardous wastes.         |
| Convention on International<br>Trade in Endangered<br>Species of Wild Fauna and<br>Flora                    | 1975  | Parties to control the trade<br>of certain wildlife species to<br>prevent further endangering<br>of their survival. CITES<br>classifies species according<br>to the following criteria viz.,<br>species threatened with<br>extinction; species which<br>could become endangered;<br>and species that are<br>protected.<br>Nepal is rich in biodiversity<br>and has number of<br>protected species | IBAT reports are generated<br>for all project components<br>to ensure the conservation<br>and protection of<br>endangered species of wild<br>fauna and flora. |
| International Labour<br>Organization (ILO)<br>Convention of Indigenous<br>and all Peoples                   | 2007  | Highlights the need to<br>recognize indigenous and<br>tribal people's specific<br>knowledge, skills and<br>technologies as the basis<br>for their traditional<br>economies and self-<br>determined development<br>process.  | Applicable to projects<br>where indigenous and tribal<br>peoples are present.   |

\*(Year) - Year last amended.

# D. Applicable Environmental Standards

35. **National Ambient Air Quality Standards for Nepal, 2003.** As shown in the table below, the air quality standards for Nepal have set standards for 7 parameters: total suspended particles (TSP),  $PM_{10}$ , Sulphur Dioxide (SO<sub>2</sub>), Nitrogen Oxide (NO<sub>2</sub>), Carbon Monoxide (CO), Lead (Pb) and Benzene. The World Health Organization (WHO) Air Quality Guidelines has set quality standards for 4 parameters  $PM_{10}$ ,  $PM_{2.5}$ , SO<sub>2</sub> and NO<sub>2</sub>. According to ADB SPS 2009, when host country regulations differ from international levels and measures, the project will achieve whichever is more stringent. Both policies provide guidelines and comply with the more stringent standards during construction period.

| Parameter       | Averaging<br>Period | Nepal's Ambient Air<br>Quality Standard | WHO Air Quality Guidelines (µg.m³)<br>** |                                     |
|-----------------|---------------------|---|--|-------------------------------------|
|                 |                     | (µg.m³) *                               | Global Update<br>2005                    | Second Edition <sup>^</sup><br>2000 |
| TSP             | Annual              | -                                       | -  | -                                   |
|                 | 24-hour             | 230                                     | -  | -                                   |
| PM 10           | Annual              | -                                       | 20                                       | -                                   |
|                 | 24-hour             | 120                                     | 50                                       | -                                   |
| PM 2.5          | 1-year              | -                                       | 10                                       | -                                   |
|                 | 24-hour             | -                                       | 25                                       | -                                   |
| SO2             | Annual              | 50                                      | -  | -                                   |
|                 | 24-hour             | 70                                      | 20                                       | -                                   |
|                 | 10-minutes          | -                                       | 500                                      | -                                   |
| No <sub>2</sub> | 1-year              | 40                                      | 40                                       | -                                   |
|                 | 24-hour             | 80                                      | -  | -                                   |
|                 | 1-hour              | -                                       | 200                                      | -                                   |
| CO              | 8-hour              | 10,000                                  | -  | 10,000                              |
|                 | 15-minutes          | 100,000                                 | -  | 100,000                             |
| Pb              | 1-year              | 0.5                                     | -  | 0.5                                 |
| Benzene         | 1-year              | 20                                      | -  | -                                   |

Table 4: Standards for Ambient Air Quality

Source: \*National Ambient Air Quality Standard for Nepal, 2003. Obtained from Environment Statistics of Nepal, 2011, National Planning Commission Secretariat, Central Bureau of Statistics, Nepal. \*\*Environmental, Health and Safety General Guidelines, 2007. International Finance Cooperation, World Bank Group.

<sup>^</sup>Air Quality Guidelines for Europe, Second Edition, 2000. WHO Regional Office for Europe, Copenhagen.

36. Emission standard for diesel generator EPR-14, 2020. The emissions standards set for new DGs imports is equivalent to Bharat Stage III standards, and for in-use DGs is equivalent to Bharat S Inventories and Black Carbon Emissions in Kathmandu Valley, Nepal. Emissions standards are set for 4 major pollutants: CO, HC, NOx, and PM.

37. National Noise Standard Guidelines, 2012. The guidelines have set the standards for noise levels, measured in dBA, for industrial, commercial, rural residential, urban residential, mixed residential and quiet areas. It also has provision of standard values for the noise level generated by water pumps and DG as well.

38. For international standards, WHO Noise Level Guidelines has set the noise levels measured in dBA for two areas residential and commercial areas. The project will achieve whichever is more stringent. Both policies provide guidelines to follow and comply with the more stringent standards during construction period.

| Receptor/Source        | National Noise Standard<br>Guideline 2012 (dBA) |       | WHO Guidelines Values for Noise<br>Levels Measured Out of<br>Doors*(One Hour LA <sub>q</sub> in dBA |             |
|------------------------|---|-------|---|-------------|
|                        | Day   | Night | 07:00-22:00   | 22:00-07:00 |
| Industrial Area        | 75  | 70    | 70  | 70          |
| Commercial Area        | 65  | 55    |   |             |
| Rural Settlement Area  | 45  | 40    | 55  | 45          |
| Urban Residential Area | 55  | 50    |   |             |
| Mixed Residential Area | 63  | 55    |   |             |
| Quiet Area             | 50  | 40    | -   | -           |
| Water Pump             | 65  |       | -   |             |

#### Table 5: Standards for noise levels for both GoN and WHO

| Receptor/Source  | National Noise Standard<br>Guideline 2012 (dBA) |             | WHO Guidelines Values for Noise<br>Levels Measured Out of<br>Doors*(One Hour LA <sub>q</sub> in dBA |  |
|------------------|---|-------------|---|--|
| Day Night        |   | 07:00-22:00 | 22:00-07:00   |  |
| Diesel Generator | 90  |             | -   |  |

\*Guidelines for Community Noise, WHO, 1999

## III. DESCRIPTION OF THE PROJECT

39. Description of subproject components under the URLIP proposed in five WUC municipalities of Tilottama, Devdaha, Saina Maina, Lumbini and Sidharthnagar provided in this section. These details are based on the preliminary designs of roads and drains, and feasibility study /conceptual designs of bus terminal, municipal building ang cold storage facilities. These will be finalized with detailed site surveys and investigations as needed during the detailed design. This IEE report will be updated with detailed designs to reflect any changes.

## A. Tilottama Municipality Subprojects

40. The details of four components proposed in Tilottama Municipality are as follows.

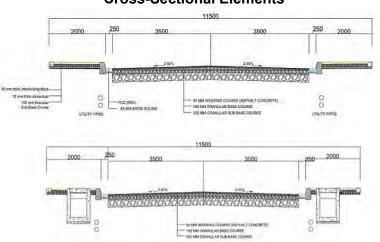
41. **Driver tole-Shivapur Road -** The road starts from Driver Tole which is connected with Siddhartha Highway at one end and Sukhaura Khola Bridge on another end which ultimately joins to East-West Highway. The total road length is 6.81 km. The road alignment is blacktopped with few graveled roads section. The road passes through Ward no 1, 8 and 11 of Tilotamma Municipality. The ROW of road is 13 m, but from Driver Tole to Namuma Tole (From Ch: 0+000 to Ch: 3+000), the RoW is 11.5m. The existing road width varies from 6-10m. There are also existing canals at roadsides of the alignment. In case of existing canal sections, the road cross sections will vary as dismantling of canals are not recommended. The end part of about 800 m, drain is already constructed. It passes through 4.77 km of settlement area and 2.04 km of agricultural land with sparse settlement.

| SN | Elements of<br>component  | Existing Scenario   | Proposed Scheme  |
|----|---|---|--|
| 1  | Length of Road  | 6.81 km   | 6.81 km  |
| 2  | Right of Way<br>(ROW) Declared<br>by municipality   | 13m<br>but Row is 11.5 m in selected<br>section (Driver Tole to Namuna<br>Tole) | 13m<br>but Row is 11.5 m in selected section<br>(Driver Tole to Namuna Tole)   |
| 3  | Total Road<br>Width   | 6 to 10 m   | 11.5 m (Along the existing canal sections total road width varies)   |
| 4  | Carriageway   | Average 8 m   | 7.5 m  |
| 5  | Pavement type Blacktopped with few gravele roads section  |   | Double lane upgradation with the 50mm<br>surface course of asphalt concrete,<br>150mm of base course and 250mm of sub<br>base course with proper grade and camber  |
| 6  | Side Drain<br>-10m of Side Drain along the left<br>side of road.<br>-232m of covered Drain along the<br>left side of the road.<br>-331m of covered Drain along the<br>right side of the road. |   | PCC surface drain of width 0.25m<br>(included in carriage way width)<br>Storm water drain size of Type A –0.45 X<br>0.65m<br>Storm water drain size of Type B –0.6 X<br>0.8 m<br>Storm water drain size of Type C- |

| Table 6: Existing Condition and Propo | sed Scope of the Drivertole – Shivapur |
|---------------------------------------|--|
|---------------------------------------|--|

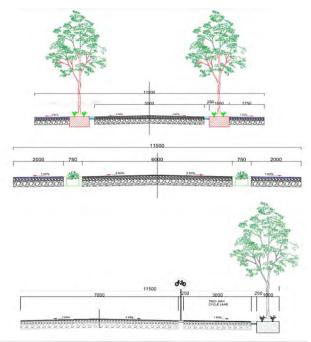
| SN | Elements of<br>component     | Existing Scenario  | Proposed Scheme  |
|----|------------------------------|--|--|
|    |                              | -66m of Side Drain along the right<br>side of the road.<br>During heavy rainfall, Pluvial<br>flooding in few road sections where<br>road is graveled and blacktopped<br>is damaged<br>Water doesn't flow to drain due to<br>no proper camber slope at some<br>sections | 0.75 X 0.95 m  |
| 7  | Cross drainage<br>Structures | -10 Nos Pipe Culverts<br>-6 Nos Side Hume Pipes<br>-8 Nos Slab Culverts<br>-11 Nos of Side RCC Slabs   | 15 Hume-pipe culverts<br>12 slab culverts<br>Existing Slab culverts needs to be<br>dismantled and reconstruct<br>Rehabilitation of existing side pipe<br>crossings and slabs in order to make<br>double lane |
| 8  | Protection works             | Retaining walls at some locations  | Retaining wall/slope protection measures as per requirement.   |
| 9  | Utility                      | All wires and cable are hanging<br>above ground and are in<br>unmanaged condition  | Shifting of electric poles and telephone poles with coordination with municipality.  |

Source: Feasibility Study Report, 2023



**Cross-Sectional Elements** 

42. **Cross-sectional Elements:** For sections where footpaths are not obligatory, cross sections with cycle track and verge can be provided as shown in the figure below:



Source: Feasibility Study Report, 2023

43. **Pathardanda-Tinau Road -** This road starts from Pathardanda of Ward no. 15 and ends to Tinau River Bridge of ward no. 14 of Tilottama Municipality connecting Siddhartha Highway to Siyari Rural municipality. The majority of road alignment sections is blacktopped. The road alignment passes through Ward no. 15, 13 and 14 of the Municipality. The existing road width varies is 8 m - 12 m. It passes through 3.0 km of agricultural land at left side and other remaining parts are settlement area.

| SN | Elements of        | Existing Scenario                | Proposed Scheme                        |
|----|--------------------|----------------------------------|--|
|    | component          |                                  |  |
| 1  | Length of Road     | 6.36 km                          | 6.36 km                                |
| 2  | Right of Way (ROW) | 15 m                             | 15 m                                   |
|    | Declared by        | (11 m site cleared road)         | Road width designed is 11.5 m          |
|    | municipality       |                                  | including footpath                     |
| 3  | Total Road Width   | 8 to 12 m                        | 11.5 m                                 |
| 4  | Carriageway        | Average 10 m                     | 7.5 m                                  |
| 5  | Pavement type      | Majority Section is              | Double lane upgradation with the 50    |
|    |                    | Blacktopped (DBST)               | mm surface course of asphalt           |
|    |                    |                                  | concrete, 50 mm DBM, 150 mm of         |
|    |                    |                                  | base course and 250 mm of sub-base     |
|    |                    |                                  | course with proper grade and camber    |
|    |                    |                                  | slope                                  |
| 6  | Side Drain         | -1314m of side drain on the left | PCC surface drain of width 0.25m       |
|    |                    | side of the road                 | (included in carriage way width) Storm |
|    |                    | -28m of the covered drain on     | water drain size of Type A – 0.45 X    |
|    |                    | the left side of the road        | 0.65m Storm water drain size of Type   |
|    |                    | -232.33m of side drain on the    | B – 0.6 X 0.8 m Storm water drain size |
|    |                    | right side of the road           | of Type C – 0.75 X 0.95 m              |
|    |                    | -20m of covered drain on the     |  |
|    |                    | right side of the road           |  |

Table 7: Existing Condition and Proposed Scope of Pathardanda - Tinau Road

| SN | Elements of<br>component                              | Existing Scenario  | Proposed Scheme  |
|----|---|--|--|
|    |   | No Pluvial flooding in road<br>surface<br>Water logging in cultivation<br>lands in roadsides                 |  |
| 7  | Cross drainage<br>Structures                          | -11 Nos of Pipe culverts<br>-7 Nos of Side Hume Pipes<br>-14 Nos of Slab culverts<br>-1 No of Side RCC Slabs | 14 Hume-pipe culverts<br>9 slab culverts to be dismantled and<br>re-construct.<br>-Rehabilitation of existing side pipe<br>crossings and slabs in order to make<br>double lane |
| 8  | Protection works                                      | Retaining walls at some locations  | Retaining wall/slope protection measures as per requirement.   |
| 9  | Road furniture<br>(streetlights, delineators<br>etc.) | Only in some sections  | Streetlights of height 9 m @ 25 m interval.  |
| 10 | Utility   | All wires and cable are hanging<br>above ground and are in<br>unmanaged condition                            | Shifting of electric poles and telephone poles with coordination with municipality.  |

Source: Feasibility Study Report, 2023

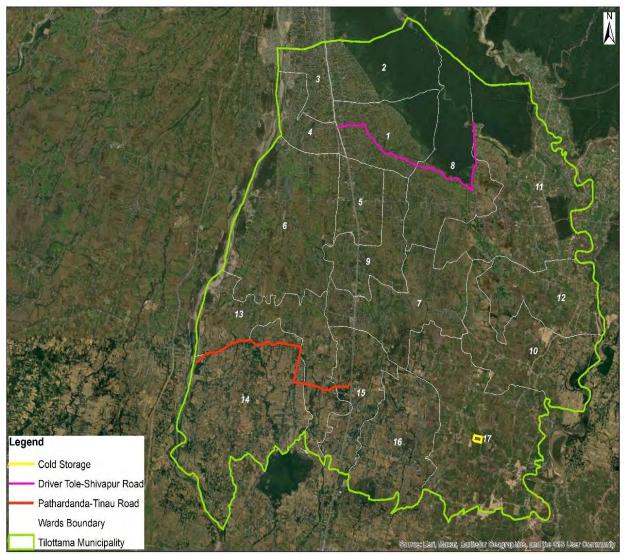


Figure 3: Location of Subprojects in Tilottama Municipality

Source: Google Earth and Department of Survey-Nepal, 2023

44. **Cold Storage Component.** The proposed site for cold storage is located in Ward-17, Gangoliya of the Tilottama municipality. Geographically the proposed location is situated at 27°34'15.41"N, 83°30'39.23"E at an average elevation of 118m above MSL. It lies at a distance of 4.6k m from Kotihawa, the nearest place on the Siddhartha Highway. The project site is proposed in government land surrounded by the farmland. The total area is 32,760 m<sup>2</sup>. The components of the cold storage are Cold Storage (30,000 ton), Warehouse (40,000 ton), Administration office building with canteen and dormitory, guidepost, engineering house, and wholesale shops. The Tilottama Municipality started the project by black toping the road to the site and the rest of the access road will be paved as part of this project. The estimated length of the road is 250 m.

| No. | Building name                                 | Size(width*Length*height)  | Floor | Function                            |  |
|-----|---|--|-------|-------------------------------------|--|
| 1   | Cold Storage (30000<br>MT)                    | 65.4m x 38.45m x 5.2m  | 2     | 5 chambers for cooling products     |  |
| 2   | Warehouse (40000<br>MT)                       | 71.1mx 25.45mx 7.0m  | 2     | Stored dried products               |  |
| 3   | Administrative office                         | 13.4m x 15.2m x 3.3m   | 1     | Roof Terrace available              |  |
| 4   | Canteen building                              | 12.85m x 8.7m x 3.2m   | 1     | Food, drinks services               |  |
| 5   | Dormitory building                            | 25.0m x 10m x 5.5m   | 2     | Employees' accommodation            |  |
| 6   | Director's quarter                            | 9.6m x 8.1m x 5.4m   | 1     | Accommodation for director          |  |
| 7   | Retail shops                                  | 26m x 7.9m x 4.05m   | 1     | Selling products                    |  |
| 8   | Electric Substation                           | Electricity Supply from<br>National Grid                               |       | Power supply                        |  |
| 9   | Water Supply                                  | Onsite Borewells   |       | Water Supply                        |  |
| 10  | Control Center with mechanical equipment      | 21m x 10.45m x 3.05m   | 1     | Cooling system                      |  |
| 11  | Guard post                                    | 4.05m x 4.05m x 2.5m   | 1     | Security guarding                   |  |
| 12  | Toilet with septic tank                       | 9.5m x 6.0m x 3.45m  | 1     |                                     |  |
| 13  | Compost plant                                 | 20m x 10 m   |       |                                     |  |
| 14  | Sports area                                   | 38m x 25m  |       | Two badminton courts and gym device |  |
| 15  | Park with pond                                | Area=1,300 m <sup>2,</sup> Depth=0.8 - 1.0                             | 0m    |                                     |  |
| 16  | Parking for freight truck and staff, visitors | 16 parking for truck, 10 parking for vehicle, 20 parking for motorbike |       |                                     |  |

 Table 8: Proposed Scope for Cold Storage

45. **Products to be Stored:** The major vegetables and fruits found in Tilottama and surrounding areas will be stored in the cold storage. The main agricultural products of Rupandehi district are: mango, bananas for fruits, tomato and potatoes, cauliflower, cabbage, onions, radishes, and lentils for vegetables and grains. These should be stored in cold storage. The average amount of those ago-products is gained for the last five years production and the estimated amount table is shown as flows. The stored amount is estimated as 40% of average yearly amount.

| No. | Agro-product      | Stored<br>period<br>(weeks) | Harvest<br>Season<br>In Terai | Stored<br>temperature | Average<br>yearly<br>production | Stored<br>Amount<br>(Ton) |
|-----|-------------------|-----------------------------|-------------------------------|-----------------------|---------------------------------|---------------------------|
| 1   | Potato            | 24-26                       | FebMar.                       | 3-4°C<br>RH 85-90%    | 51,180                          | 20,000                    |
| 2   | Mango<br>(Unripe) | 2-3                         | Jun-July                      | 5°C<br>RH 85%         | 3,462                           | 1,400                     |
| 3   | Banana<br>(Green) | 2-3                         | FebSep.                       | 13-14°C<br>RH 90-95%  | 9,100                           | 3,600                     |
| 4   | Cauliflower       | 3-4                         | NovFeb.                       | 0 °C<br>RH 90-95%     | 20,166                          | 8,000                     |
| 5   | Cabbage           | 12-16                       | NovFeb.                       | 0-2°C<br>RH 90-95%    | 16,903                          | 6,700                     |
| 6   | Tomato            | 1-4                         | AugOct.                       | 12-15°C<br>RH 85-90%  | 7,590                           | 3,000                     |
| 7   | Onion             | 28                          | AprMay                        | 0°C                   | 7,864                           | 3,100                     |

Table 9: Agricultural produce to be Stored in Cold Storage

| No. | Agro-product | Stored<br>period<br>(weeks) | Harvest<br>Season<br>In Terai | Stored<br>temperature | Average<br>yearly<br>production | Stored<br>Amount<br>(Ton) |
|-----|--------------|-----------------------------|-------------------------------|-----------------------|---------------------------------|---------------------------|
|     |              |                             |                               | RH 70-75%             |                                 |                           |
| 8   | Radish       | 8-16                        | NovMar.                       | 0°C<br>RH 90-95%      | 7,733                           | 3,100                     |
| 9   | Lentils      | 1-2                         | FebMar.                       | 7-10°C<br>RH 85-90%   | 7,432                           | 3,000                     |

46. **Operation.** Due to the large quantity of product stored at one time, the cold storage and warehouse should be operated with forklifts to move and store products. The ideal layer for a store is two floors. Since the forklift lift standard height is 3.0m, the preferred height of the ground level will be 2.5 m and the first-floor height will be 2.7 m. The cold storage consists of 5 chambers, in which each will be kept at a different temperature according to the product. Each chamber will be controlled by thermal censors, which can be operated and managed in the main control center. Together with the mechanical forklift, the manual pallet jack would be used together.

47. **Power supply:** The power supply will be managed from the national grid line. The electricity distribution line is at 250m distance from main road. The electric substation with transformer will be established within the project site and make continuous power supply. Besides NEA power there will be back-up provision with required capacity of generator during power-cut-off

48. *Water Supply*: The water source will be the boring with pumping, that will be established within the site. The water will be treated and purified before used for the cold storage purposes.

49. **Flood Protection.** The site is in a plain area at 119 meters above sea level, which is prone to flooding. The surrounding farming area floods 1 to 2 times in a 10-year period. The site can be raised to a certain level to prevent flood damage. If the whole site is lifted to 1.0 m above ground level, the earth work cost will be estimated to be significantly higher than the normal design approach. Thus, the whole site will be elevated to 0.5 m and the buildings of cold storage and warehouse will be elevated to 0.7 m in order to prevent damage caused by flooding.

50. Following are the construction features of Cold Storage per feasibility study, these will be reviewed and finalized during the detailed design.

- (i) **Foundation:** Superstructure and Foundation which may be among conventional Footing Type, Pile Foundation, Raft Foundation. The design shall meet the NBC standards and seismic zone norms for earthquake proof designs.
- (ii) Cold chamber: Multi commodity cold stores facilities for short term storage / transit storage which are provided with separate pre-cooling chambers generally have storage capacities ranging from 30 MT to 150 MT depending on frequency of container loading.
- (iii) **Ante Room:** The cold rooms should be provided with at least one common ante room area to avoid direct infiltration of warm ambient air into the cold rooms. The ante room also serves as warm-up chambers for produce stored so they do not get wet due to condensation on unloading for dispatch.
- (iv) **Walls:** 230 mm Brick walls / solid concrete blocks with sand- cement plaster. However, in RCC structure or pre-fabricated structure, insulated panel boards may also be provided in place of masonry walls.

- (v) **Roof:** RCC slabs or Truss Roof with G. S / Pre-coated G.S. Sheet cover. RCC slab to have proper water proofing with reflective color paint / Chi na mosaic finish. Slab to have proper slope for rain water drainage.
- (vi) Partition walls: All walls are to be 230 mm thick with minimum 25 mm thick plaster on both sides. After curing of the plaster insulation of wall, ceilings and floor is carried out. Thermocol or expanded polystyrene, cork is widely used for insulation. PUF panels are available to insulate the cold storage.

51. **Cold Storage Access Road.** The proposed cold storage site is located 1.32 km from Madhwaliya-Bhuthawa road section at Bhuthawa which is a graveled road. Access from Siddhartha Highway is at a distance of 4.6 km. Under the project, it is proposed to improve the 4.6 km access road.



# Figure 4: Location of Proposed Cold Storage Site & Access Roads

Source: Google Earth, 2023

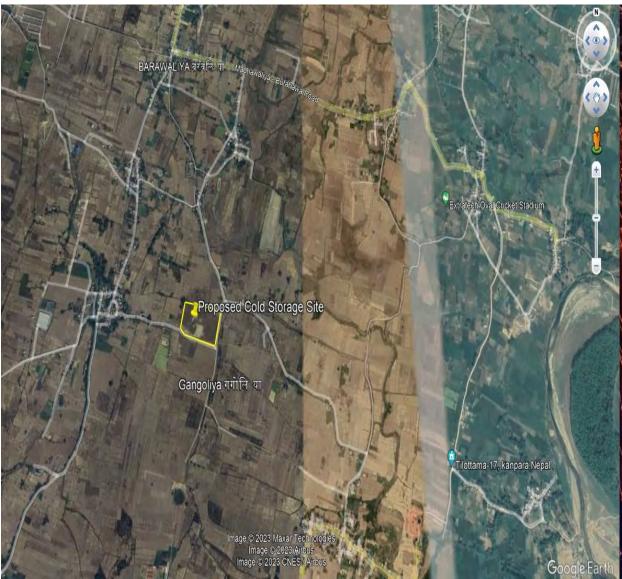


Figure 5: Location of Proposed Cold Storage Site & Access Roads

Source: Google Earth, 2023

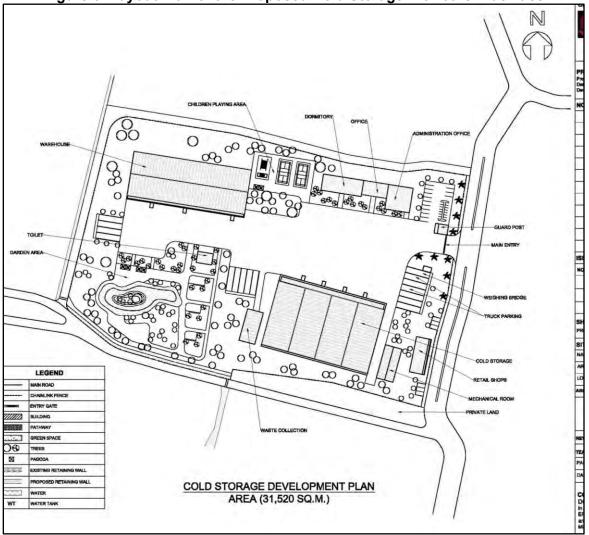


Figure 6: Layout Plan of the Proposed Cold Storage with other Facilities

Source: Feasibility Study Report, 2023

### B. Siddharthanagar Municipality Subprojects

52. The proposed subprojects lie in the Siddharthanagar Municipality of Rupandehi District. The components are construction of road, drainage, footpath and road furniture in 27 road sections covering 23.7 km within the Municipality. Brief description of each section is as follows.

53. **Simapath-Ranigaun-Sakuni\_road (0.82 km)** - The Simapath-Ranigaun-Sakuni\_Road Road is regarded as a significant transportation route starts from Sakuni path and ends at Simapath. The entire road section lies in ward no 1. The ROW of this road is 8m. The existing road is gravel Road up to CH 0+700 whereas from CH 0+700 to end, the road is black topped. There is not any existing drain up to Ch 0+700, however a new drain is being constructed at the end section of this road. The drainage flow direction is from Sakuni path to the end.

54. **Sakunipath to Danda khola Road (0.725 km)** - The proposed road starts from Sakuni path and ends at Danda khola with minimal settlement and road is also proposed to link Danda Corridor Boating station. The ROW of this road is 8m. The existing road is a graveled without drain facilities. The majority of the proposed road area sides is cultivation area; this. The drainage

flow direction is from Sakuni Path to end. The road passes through the government office (Jal Tatha Mausam Bigyan Karyala) on the left side of road. There are altogether 11 Junctions on this road.

55. **Bimaanghat to North (0.902 km) -** The Road starts from Bimaanghat and ends at Lumbini road (Feeder Road). This road is located at ward No. 4. The ROW of this road is 18m. There is an existing canal crossing at the road section. The existing slab culvert over the canal is 6.2x12.1m. There is no existing drain. There is a settlement area, but the road is clear. The road serves as a lifeline for the local population, enabling them to access essential facilities such as healthcare, education and employment opportunities.

56. **Rahim Path 1(0.171 km**) - The Road starts in between from Amar path. The ROW of this road is 7m and lies in ward no 6. The Existing condition of road is poor having no drainage system. The road passes through the dense settlement area.

57. **Rahim Path2 (0.168 km)** - The Road starts in between from Amar path and lies in ward no 6. The ROW of this road is 7m. The Existing condition of road is poor. There is collector drain of 1.5m width at right side design by RUDP and small brick masonry drain at left side of the road.

58. **Bhimkaali Path (**0.519 km) - The Road starts from Bhimkaali Path adjoining Siddhartha Highway and passes through the dense settlement area. The existing condition of the road is poor, although there is drain at right side. The drainage water flows from start to end and the road. The scarifying of premix carpet is required. The existing road width varies from 7 - 8.5m.

59. **East of Gallamandi to Durga Colony (New Colony Road) (0.580 km) -** This road is a short but important transportation route connecting the east of Gallamandi to the Durga colony road. The road lies within ward 13 boundary having densely populated area. The ROW of this road is 7m. In this section there are two roads parallel at IUDP cannel line and one road is dead end. The Existing condition of road is poor, and it is earthen road. There is no existing drainage system. There is heavy Settlement area.

60. **Udhyog puri road (Buddha Colony) (0.710 Km**): Udhyog Puri Road is a prominent thoroughfare in Siddharthanagar, known for its commercial activities and the presence of various industries and businesses. The road is lined with shops, offices, and factories, contributing to the economic development of the area. The existing road is graveled without drainage system. Junction improvement is required in this road section.

61. **Radhakrishna, Annapurna path all linked roads (1 KM) -** Radhakrishna and Annapurna Path are connected roads located in Siddharthanagar Municipality ward no. 1. They form part of a network of roads in the area, linking various neighborhoods and establishments. The combined length of the linked roads is 1 km. The road starts from Siddhartha Highway near by Nepal-India boarder (boarder 300m distance) and ends at RUDP road. The ROW of this road is 7m. The existing road is an earthen road. There is newly constructed 130m length and 3.6m width of RCC road. There is no proper drainage system.

62. **Benipur East South Boarder Road (**0.892 km) - Benipur East South Boarder Road is 0.892 kilometers in length and serves as an important route in the area. The road lies in ward 1 of Siddharthanagar municipality and half of the road section pass through Rohini Rural Municipality. The road starts from Benipur and ends at Nepal India Border. The ROW of this road is 8m. The road passes through cultivation area. The existing condition of road is poor, and it is earthen road. There is no drainage system. There is very low settlement area.

63. **Ward no 2- Ward no 4-connecting road (0.892 km) -** The Road starts from Meodihawa and ends at airport corridor road. The road lies in ward 2. The ROW of this road is 12m. This road proposed for airport corridor link up road. The road is completely Gravel Road. From chainage 0+000 to 0+175, there is brick masonry drain of sized 1.5x0.75m at both sides. The Existing Road width is 9.7m. The road passes through cultivation area with minimal settlement.

64. **Darkhasuwa West Siddhartha Yatayat (0.892 km) -** The road starts from Siddharth highway and ends at Laxmi path. The road lies in ward 3. The ROW of this road is 7m and 8m as per provided plan. There are four parallel road sections proposed I this road stretch.

65. **Siddhartha Colony/Manmohan Path (1.2 km) -** The colony road passes through different parallel roads in this section like Manmohan Path, Pragati Path, Shiva Path, Siddhartha Path and Mayadevi Path. The road lies in ward 3. The ROW of this road is 7m. The Existing condition of road is poor and it is earthen road. There is no existing drainage system. There is Average Settlement area. Shifting of one Transformer is required. Dismantling of six building boundary walls is required. One Buddha statue junction improvement is required in Siddhartha colony.

66. **Sugarmill Link Road (3.432 km)-** The Row of the road is 10.5 meters with the middle horizontal section having the same width as the remaining portions. This road is at ward 4. The drainage water outflow needs to be planned at each junction point along the Bimanghat to North Road. The current road width is 8 - 10 meters. Due to being situated in a low-lying area, there is an existing issue with drainage on the road. The road's condition is poor. There is no drainage system in place, and there are areas where settlement occurs on average.

67. **Maya Devi Colony (1.033 km) -** The Road lies in ward 4 with 7m and extends from Lumbini Road to Mayadevi Colony. The existing earthen road width is slightly wider at 7.1 meters without drain facilities. There are no existing drains along the road. Additionally, electric poles need to be shifted on both sides of the road at a distance of 30 meters. Furthermore, the relocation of one transformer is necessary. It is important to note that the area where these activities will take place is commercially developed.

68. **Durga Colony all linked road to Nirwana Hotel (1.399 km) -** The road begins at RUDP Road and ends at Durga Mandir. The Road lies in ward 13. The Row of the road is 7 meters. Currently, the road is in poor condition and the existing road is earthen. There are few drain sections present along the road. There are three parallel roads in the vicinity. The settlement area in this region is moderate, indicating a moderate level of development and population density.

69. **Kishorpur to Airport Road (0.426km) -** The road begins at RUDP road at Alpha and Omega Chowk and ends at Airport Corridor Road. The Road lies in ward 2 and 6. The road has a right of way (ROW) of 9 meters. Currently, it is an earthen road and is in poor condition. There is an existing drain on the left side of the road at the beginning of the road. The existing road width is 8 - 10 meters, providing a relatively wider path. Additionally, there is extensive cultivation throughout the chainage of the road, indicating a high agricultural presence in the area.

70. **Trisuli –Path, Deurali-path, Saptarishi- path (0.634 km):** This road comprises of three different urban roads: **1 Trisuli path (0.634 km):** The road starts from the Siddharthanagar Ward office 7 and ends to JanakPath-12. The Road lies in ward 13. The Row of road is 6m. The existing road is an earthen type road and the settlement is good. There is no existing drain on the road. **Deurali – Path (0.230 km)** The road starts from JanakPath-12 and end at Durga Mandir, Dandagau. The Road lies in ward 13. The Row of road is 7m. The Existing Road is a blacktopped road with drain on both side of road. Drain cover should be provided also; it needs scarifying. The condition of the drain is good. The settlement area is very high. **Saptarishi – path (0.127 km)** 

The road starts from Himali path and end at Gargi path. The Row of road is 6m. The existing road is Black topped road. The Road lies in ward 7. There is an existing drain on right side of road without cover slab. The settlement area is very high.

71. **Uchami Path to South (Way to Dhurva Adhikari) 0.607 km -** The road begins at Uchami Path and ends at the southern part of the road. The Road lies in ward 8. It has a right of way (ROW) width of 7 meters. Currently, the road is in poor condition and earthen. The settlement in this area is very low, indicating a sparse population. As part of the project, one boundary needs to shift. Furthermore, there is an existing canal perpendicular to the road, measuring 4.8 meters in width. The area surrounding the road has a significant cultivation area, suggesting that agriculture plays a prominent role in this region.

72. **Abhay Durga Path (0.333 km)-** The road begins at Modern Public School, located on the left side of the road, and ends at a link road called Sachin Path. The road lies in Ward no 8. Along this road, there are three link roads, with the other two being perpendicular to the main road. The right of way (ROW) for the road is 6 meters. Currently, the road is an earthen type road. There are existing drains on both sides of the road, extending from the starting point to the box road, but they lack drain covers. The existing road width, including the drains, is 7 meters, but the actual road width is 5.2 meters. To improve the road, it is necessary to lower the road and drain levels. Additionally, the settlement area along this road is high, indicating a densely populated and developed region.

73. **Dumdumuwa Road to Gonahiya Road - 1.167 km.** The road starts from Prabat Path, which is an existing RUDP road, and extends to Dumdumuwa. The Road lies in ward 9. This road alignment is a completely new route designed to connect with another RUDP road. The right of way (ROW) for the road varies, with sections having a width of 7 meters and others having a width of 8 meters, as per the provided plan. The purpose of this road is to establish a transportation link between Prabat Path and Dumdumuwa, benefiting the local residents and visitors in the area. Dumdumuwa and Gonahiya are smaller towns or localities located within or near Siddharthanagar. This road likely serves as a crucial commuting route between these areas and potentially connects to other major roads or highways.

74. **Doghari Gaau East Chowk to Sahari Bikash Sadak 1.373 km -** The road starts from Doghari Gaau and extends to Bhujauli-Sishwa Road. The Road lies in ward 10 & 11. The right of way (ROW) for the road is 10 meters. Doghari Gaau East Chowk and Sahari Bikash Sadak are both locations within Siddharthanagar. Doghari Gaau East Chowk is likely an intersection or junction within the Doghari Gaau area, while Sahari Bikash Sadak refers to a road associated with urban development. The road currently has a blacktopped (pre-mix) surface, indicating a higher quality road compared to an earthen or gravel road. There are no existing drains along the road. The traffic volume on the road is not heavy.

75. **Suvarna path 0.28km -** The road starts from Siddhartha Highway and ends at Rudra path. The Road lies in ward 12. The Row of road is 6m. AT the start of the chainage there is a Sai Global Academy on the left side of the road. The existing road is black topped road. There is an existing side drain on both side of the road. Scarifying of existing premix roads should be done. There is High settlement in this section.

76. **Bhimkali Path – Janta Path Branch Roads (North side) 0.632 km -** The road starts from the Bhimkali path and ends at Janta path. The Road lies in ward 12. The Row of road is 7m. The existing road is Gravel type road. The existing width of road is 5 - 8 m. The road is in the F shape. There is high settlement in this area. There is a Budhha jyoti school in the left side of the school.

77. **Others Road - 0.632 km** The Row of roads is 6m. The Roads lies in ward 12. The road starts between the Buddha H20 Mineral Plant and Kashi Novel Academy of chainage 0+226. Whereas another road has a change of 0+298. There is existing drain on only one side of Road. The road is clear. There is medium settlement in those area. As there are primary school and College near the road area

78. **Lacoul Road -** The Road starts from Siddhartha Highway and ends at OYO Lacoul hotel. The Road lies in ward 13. The Row of road is 6m. The existing road is earthen type road. The width of existing road is 5.6m including drain. The settlement in these is area is low as there are only few houses in these roads.

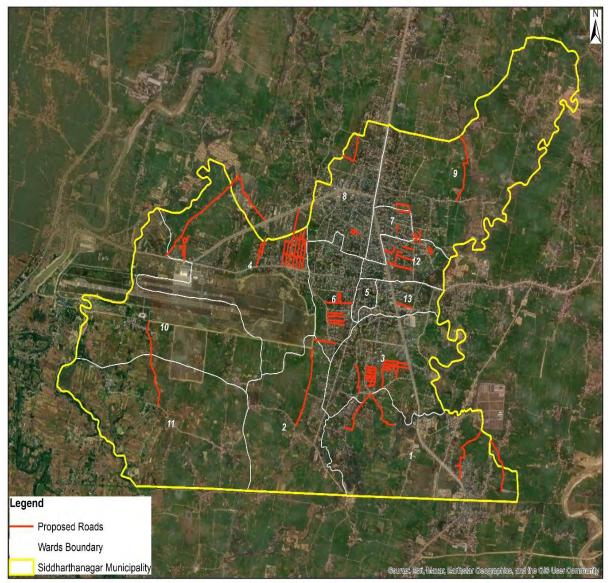


Figure 7: Location of Subprojects in Siddharthanagar Municipality

Source: Google Earth and Department of Survey-Nepal, 2023

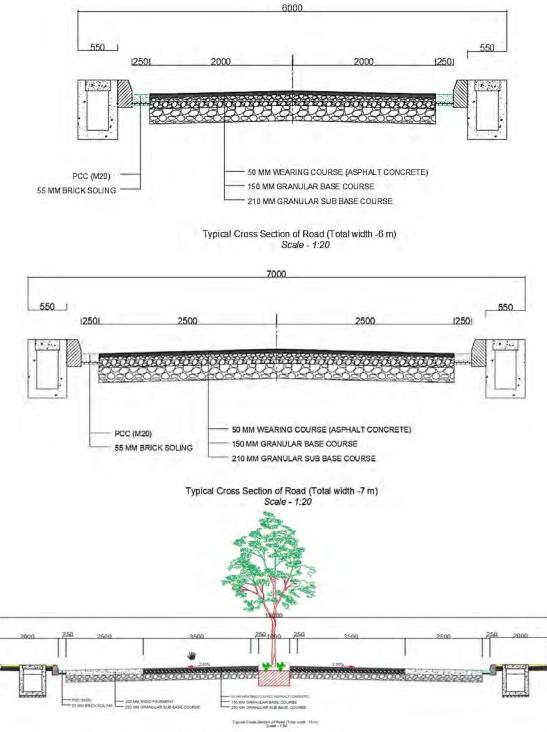
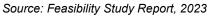


Figure 8: Typical Cross Section of Road of Bimanghaat to North Road



### C. Devdaha Municipality Subprojects

79. Under the scope of URLIP, three roads are proposed to rehabilitate and reconstruct integrating drainage and road component. Three road sections (i) Banchauki Mayadevi-Mildanda Buddha Circuit Road of 4.96 km, (ii) Bhaluhipul Medical College Bhatatol Mukhiya Tol Piparahiya

Singha-Municipality of 7.47 km and (iii) Ward 8-Haatbazar-Mayadevi-Banaha-Tilottama12-Judapani Road of 3.75 km are proposed for project financing. Brief description of each section is as follows:

80. **Bhaluhipul Medical College-Bhatatol-Mukhiya Tol- Piparahiya Singha-Municipality Road (7.47 km):** The Bhaluhipul Medical College – Bhatatol - Mukhiya Tol - Piparahiya Singha -Municipality Road is significant transportation route located in Devdaha Municipality. This road is the easy access to reach the medical college and an alternative route to reach Devdaha Municipality office. The road serves as a vital link connecting East- West Highway and serves communities within the region. The main motive of proposing this road is to make a connecting road to Devdaha Medical College.

81. The Road starts from Bhaluhipul connecting East West Highway and ends at Singha after 100m of Devdaha Municipality office. The RoW of this road is 12 m. The proposed road passes through Ward no 3, Ward no 4, Ward no 8 & Ward no 9. The existing road passes through Milan Community Forest in Ward no 9 having least settlement.

| SN | Elements of<br>component                          | Existing Scenario  | Proposed Scheme  |
|----|---|--|--|
| 1  | Length of Road                                    | 7.47 km  | 7.47 km  |
| 2  | Right of Way (ROW)<br>Declared by<br>municipality | 12 m   | 12 m   |
| 3  | Total Road Width                                  | 5-11 m   | 11.5 m   |
| 4  | Carriageway                                       | Average 5.5 m  | 7.5 m  |
| 5  | Pavement type                                     | Most of the road sections are<br>poor premix carpet and<br>remaining sections are gravel<br>road.  | Double lane upgradation with the 50 mm surface course of asphalt concrete, 150 mm of base course and 250 mm of sub base with proper grade and camber   |
| 6  | Side Drain  | There is 3.85 Km earthen<br>drain in both side and 54m<br>length of canal along the road<br>and canal (Singha Canal)<br>crossing in road sections.<br>During heavy rainfall, Pluvial<br>flooding in few road sections<br>where road is graveled and<br>blacktopped is damaged. | PCC surface drain of width 0.25m (included in carriageway width) Storm water drain size of Type A $-$ 0.45 X 0.65m Storm water drain size of Type B $-$ 0.6 X 0.8 m Storm water drain size of Type C $-$ 0.75 X 0.95 m. The size of side drain will be different in Canal sections. 289 households directly get benefit from the proposed drain. |
| 7  | Cross drainage<br>Structures                      | <ul> <li>7 Nos Pipe Culverts</li> <li>20 Nos Slab Culverts</li> <li>2 Nos of Side RCC Slabs</li> <li>Bhaluhi Khola Bridge (30m)</li> <li>Ghodaha Khola Bridge (74 m)</li> <li>Bangali Khola Bridge (37.5m)</li> </ul>  | Rehabilitation of existing pipe culverts<br>and slabs in order to make double lane<br>and adding structures as per<br>requirement.   |
| 8  | Protection works                                  | Protection works like river<br>training works are only at<br>passing bridge area of river  | Retaining wall/slope protection measures as per requirement.   |

Table 10: Bahluhipul Medical college Batatol Mukhiya Tol Piparahiya road section

| SN | Elements of<br>component                            | Existing Scenario  | Proposed Scheme   |
|----|---|--|---|
| 9  | Road furniture<br>(streetlights,<br>delineators et) | Nil  | Streetlights of height 9 m @ 25 m interval.   |
| 10 | Utility   | All wires and cable are<br>hanging above ground and are<br>in unmanaged condition<br>- 1 Transformer | Shifting of electric poles, transformers<br>and telephone poles with coordination<br>with municipality. |

82. **Banchauki Mayadevi - Mildanda Buddha Circuit Road (4.96 Km):** The Road is one of the important roads, which connects the Buddha Circuit route in Devdaha Municipality of Nepal. The road directly connects to the East- west highway and passes through Buddha Circuit serves as a vital link connecting several important areas and communities within the religion. The road starts from Sheetalnagar adjoining East-West Highway and ends at Devdaha marga, which directly connects to the Buddha Circuit. The RoW of this road is 12 m. The proposed road passes through Ward no 3, Ward no 7 & Ward no 8. The existing road stretched passes through Buddha Maya Community Forest. The settlement is scattered in this road section area.

|    | Elements of   |   |  |  |
|----|---|---|--|--|
| SN | component   | Existing Scenario   | Proposed Scheme  |  |
| 1  | Length of Road                                      | 4.96 km   | 4.96 km  |  |
| 2  | ROW Declared by<br>municipality                     | 12 m  | 12 m   |  |
| 3  | Total Road Width                                    | 4-11.5 m  | 11.5 m   |  |
| 4  | Carriageway   | Average 6 m   | 7.5 m  |  |
| 5  | Pavement type                                       | The road sections are<br>combination of premix carpet<br>section and gravel section.  | Double lane upgradation with the 50<br>mm surface course of asphalt concrete,<br>150 mm of base course and 250 mm of<br>sub base with proper grade and camber  |  |
| 6  | Side Drain  | There is drain and 35 m of<br>brick canal at both side in<br>road sections.<br>-455m of Drain along the left<br>side of the road.<br>-655m of Drain along both<br>side of the road.<br>The proposed road is not in<br>flooded zone. | PCC surface drain of width 0.25m (included in carriage way width) Storm water drain size of Type A $-$ 0.45 X 0.65m Storm water drain size of Type B $-$ 0.6 X 0.8 m Storm water drain size of Type C $-$ 0.75 X 0.95 m. |  |
| 7  | Cross drainage<br>Structures                        | <ul> <li>2 Nos Pipe Culverts</li> <li>12 Nos Pipe Crossings</li> <li>26 Nos of Side RCC Slabs</li> </ul>  | Rehabilitation of existing pipe culverts<br>and slabs in order to make double lane<br>and adding structures as per<br>requirement.   |  |
| 8  | Protection works                                    | Nil   | Retaining wall/slope protection measures as per requirement.   |  |
| 9  | Traffic signs/signage and road marking              | Nil   | Provided all along the road to ensure maximum safety to pedestrian and vehicular traffic.  |  |
| 10 | Road furniture<br>(streetlights, delineators<br>et) | Nil   | Streetlights of height 9 m @ 25 m interval.  |  |

 Table 11: Banchauki Mayadevi Path Mildanda Buddha Circuit Road Section

| SN | Elements of<br>component | Existing Scenario   | Proposed Scheme  |
|----|--------------------------|---|--|
| 11 | Utility                  | All wires and cable are<br>hanging above ground and<br>are in unmanaged condition<br>-1 Transformer | Shifting of electric poles, transformer<br>and telephone poles in coordination<br>with municipality. |

83. **Ward 8-Haatbazar-Mayadevi-Banaha-Tilottama 12-Judapani Road (3.75 Km):** The Ward 8-Haatbazar-Mayadevi-Banaha-Tilottama 12-Judapani Road is the route located in Devdaha area of Nepal. The road starts from Maya Devi Park under Lumbini Buddhist University area and ends at Rohini River, which is the boundary of Devdaha Municipality and Tilottama Municipality. The starting point is also the proposed Infrastructure Development construction site of Lumbini Buddhist University. The road serves as a vital link connecting Haatbazar (Local Market) of that area and connecting access road of Devdaha and Tilottama Municipality. The RoW of this road is 12m. The proposed road passes through Ward no 3 and Ward no 8. The existing road stretched passes through Buddha Maya Community Forest.

| SN | Elements of<br>component        | Existing Scenario   | Proposed Scheme   |
|----|---------------------------------|---|---|
| 1  | Length of Road                  | 3.75 km   | 3.75 km   |
| 2  | ROW Declared<br>by municipality | 12 m  | 12 m  |
| 3  | Total Road<br>Width             | 4-11.5 m  | 11.5 m  |
| 4  | Carriageway                     | Average 5.5 m   | 7.5 m   |
| 5  | Pavement type                   | Most of the road sections are<br>premix carpet and remaining<br>sections are gravel road. Road<br>section having interlocking block in<br>80 mX6m.  | Double lane upgradation with the 50<br>mm surface course of asphalt<br>concrete, 150 mm of base course<br>and 250 mm of sub base with proper<br>grade and camber  |
| 6  | Side Drain                      | There is earthen drain and earthen<br>canal in road sections.<br>-925m of earthen canal along the<br>left side of the road.<br>-1142 m of earthen canal along the<br>right side of the road.<br>-1246m of Earthen Drain along the<br>left side of the road.<br>-371 m of Earthen Drain along the<br>right side of the road.<br>-246 m of Earthen Drain along the<br>both side of the road.<br>During heavy rainfall, fluvial<br>flooding at the last section of road<br>nearby riverside. | PCC surface drain of width 0.25m<br>(included in carriageway width)<br>Storm water drain size of Type A –<br>$0.45 \times 0.65$ m Storm water drain size<br>of Type B – $0.6 \times 0.8$ m Storm water<br>drain size of Type C – $0.75 \times 0.95$ m.<br>The size of side drain will be different<br>in Canal sections.<br>104 households directly benefit from<br>the proposed drain. |
| 7  | Cross drainage<br>Structures    | <ul> <li>- 1 No Pipe Culvert</li> <li>- 6 Nos Pipe Crossing</li> <li>- 2 Nos Slab Culverts</li> </ul>   | Rehabilitation of existing pipe<br>culverts and slabs in order to make<br>double lane and adding cross<br>drainage structures as per<br>requirement.  |

#### Table 12: Ward 8 Hat Bazar – Maya Devi Marga - Banaha Devdaha - Judhapani Link Road

| SN | Elements of<br>component | Existing Scenario  | Proposed Scheme   |
|----|--------------------------|--|---|
| 8  | Protection<br>works      | Protection works like river training<br>works are only at passing bridge<br>area of river            | Retaining wall/slope protection measures as per requirement.  |
| 9  | Utility                  | All wires and cable are hanging<br>above ground and are in<br>unmanaged condition<br>- 1 Transformer | Shifting of electric poles,<br>transformers and telephone poles in<br>coordination with municipality. |

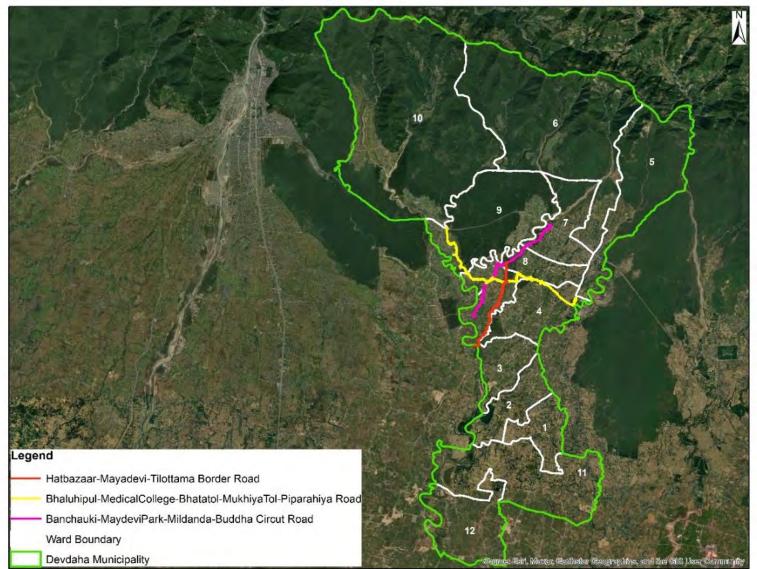
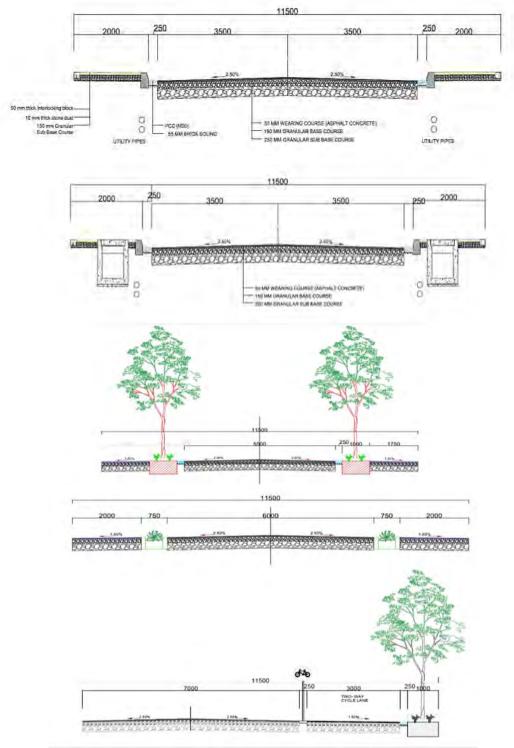


Figure 9: Location of Subprojects in Devdaha Municipality

Source: Google Earth and Department of Survey-Nepal, 2023

**Cross-Sectional Elements** 



Source: Feasibility Study Report, 2023

# D. Sainamaina Municipality Subprojects

84. Under the scope of URLIP, two road sections under Sainamaina Municipality are proposed to rehabilitate and reconstruct integrating drainage and road component. The proposed road

section passes through flat lands with almost plain slopes and moves through mostly settlements and agricultural lands.

85. **Sainamaina Ring Road 1 (Panbari - Saljhandi Section)-**The road starts from Panbari wetland near Kanchan River bridge and ends at Pahili Khola bridge, Saljhandi near Bankatti of ward number 10 in Saina Maina Municipality. The road is 9,473 m in length. Both the starting and end point of the road meets the East – West Highway (NH -01). The existing road width varies from 10 m to 12 m with blacktopped road at urban sections and 5 – 7 m width for gravel road of the alignment section. The proposed scheme of Panbari - Saljhandi Road compared to the existing scenario is described in the table below.

| S.  | Description  | Existing Scenario   | Proposed Scheme   |
|-----|--|---|---|
| N.  |  | 3   |   |
| 1.  | Length of Road   | 9.47 km   | 14.42 km  |
| 2.  | Right of Way<br>(RoW)-Declared by<br>municipality      | 15m<br>(11 m road is clear in site)   | 15m<br>Road width designed is only 11.5m<br>including footpath.   |
| 3.  | Total Road Width                                       | <ul> <li>-4 to 8 m at urban sections.</li> <li>-3.5 to 8.5m at graveled and<br/>earthen road at most<br/>sections.</li> </ul>   | 11.5 m  |
| 4.  | Carriageway  | Average 4.5 m   | 7.5 m   |
| 5.  | Pavement type  | Some sections are<br>blacktopped and most of the<br>sections are graveled and<br>earthen.   | Double lane upgradation with the<br>50mm surface course of asphalt<br>concrete, 150mm of base course and<br>250mm of sub base course with proper<br>grade and camber.   |
| 6.  | Side Drain   | -50m of side drain along the<br>left side of the road.<br>-252.54m of side drain along<br>the right side of the road.<br>-35m of covered drain along<br>the right side of the road. | PCC surface drain of width 0.25m<br>(included in carriage way width).<br>Storm water drain size of Type A $-$ 0.45<br>X 0.65m<br>Storm water drain size of Type B $-$ 0.6<br>X 0.8 m<br>Storm water drain size of Type C $-$ 0.75<br>X 0.95 m |
| 7.  | Cross drainage<br>Structures                           | <ul> <li>- 26 Pipe Culverts</li> <li>-11 Side RCC Slabs</li> <li>-18 Slab Culverts</li> <li>-1 under construction bridge</li> </ul>   | 32 Hume-pipe culverts<br>18 slab culverts to be dismantled &<br>reconstructed.<br>Rehabilitation of existing side pipe<br>crossings & slabs in order to make<br>double lane.  |
| 8.  | Protection Works                                       | Retaining walls at some locations.  | Retaining wall/slope protection measures as per requirement.  |
| 9.  | Traffic<br>signs/signage and<br>road marking           | Present at some locations.  | Provided all along the road to ensure<br>maximum safety to pedestrian and<br>vehicular traffic.   |
| 10. | Road furniture<br>(streetlights,<br>delineators, etc.) | Only in some sections.  | Street lights of height 9m at 25 m interval.  |
| 11. | Utility  | All wires and cable are<br>hanging above ground and<br>are in unmanaged condition   | Shifting of electric poles and telephone<br>poles with coordination with<br>municipality and NEA.<br>Source: Feasibility Study Report. 2023   |

 Table 13: Existing Condition and Proposed Sainamaina Ring Road 1 (Panbari- Saljhandi)

Source: Feasibility Study Report, 2023

86. **Saina Maina Ring Road 2 (Duimuhan chowk - Thali Section)** The road starts from Duimuhan Chowk and ends at Thali of ward number 11 of Saina Maina Municipality. The total length of the road is 5,261 m. The existing road from Ch: 0+000 to Ch: 0+540, is graveled and the remaining all is blacktopped except under construction bridge section at Ch: 2+980. A new bridge is being constructed at Ch: 0+420 over Kanchan River and with 7.5 m width and footpath 1.5 m on either side. The current clear road width is 30 feet (9 meters) only with 7 m carriage way and 2 m shoulder width.

|        |  | Thali)  |   |
|--------|--|---|---|
| SN     | Description  | Existing Scenario   | Proposed Scheme   |
| 1.     | Length of Road   | 5.26 km   | 14.42 km  |
|        | Right of Way<br>(RoW)-Declared                             | 15m<br>(11 m road is clear in site)   | 15m<br>Road width designed is only 11.5m including  |
| 2.     | by municipality  |   | footpath  |
| 3.     | Total Road<br>Width  | <ul><li>-4.5 to 8 m for blacktopped sections</li><li>-4 to 9 m for graveled sections</li></ul>          | 11.5 m  |
| 4.     | Carriageway  | Average 4.5 m   | 7.5 m   |
| 5.     | Pavement type  | Some sections are graveled<br>and some are blacktopped.   | Double lane upgradation with the 50mm<br>surface course of asphalt concrete, 150mm of<br>base course and<br>250mm of sub-base course with proper grade<br>and camber.   |
| 6.     | Side Drain   | -13m of side drain along the left side of the road.   | PCC surface drain of width 0.25m (included<br>in carriage way width)<br>Storm water drain size of Type A – 0.45 X<br>0.65m<br>Storm water drain size of Type B – 0.6 X 0.8<br>m<br>Storm water drain size of Type C- 0.75 X 0.95<br>m |
| 7.     | Cross drainage<br>Structures                               | -9 pipe culverts<br>-1 side Hume pipe<br>-4 slab culverts<br>-1 Bridge<br>-1 under construction bridge. | 14 Hume-pipe culverts<br>9 slab culverts to be dismantled &<br>reconstructed.<br>Rehabilitation of existing side pipe crossings<br>and slabs in order to make double lane.  |
| 8.     | Protection<br>Works  | Retaining walls at some locations.  | Retaining wall/slope protection measures as per requirement.  |
| 9.     | Traffic signs/<br>signage and<br>road marking              | Present at some locations.  | Provided all along the road to ensure maximum safety to pedestrian and vehicular traffic.   |
| 10.    | Road furniture<br>(street lights,<br>delineators,<br>etc.) | Only in some sections.  | Street lights are provided of height 9m at 25 m interval.   |
| 11.    | Utility  | All wires and cable are hanging above ground and are in unmanaged condition.                            | Shifting of electric poles and telephone poles with coordination with municipality and NEA.   |
| Source | : Feasibility Study Re                                     |   |   |

| Table 14: Existing Condition and Proposed Saina Maina Ring Road 2 (Duimuhan Chowk- |
|--|
| Thali)   |

Source: Feasibility Study Report, 2023

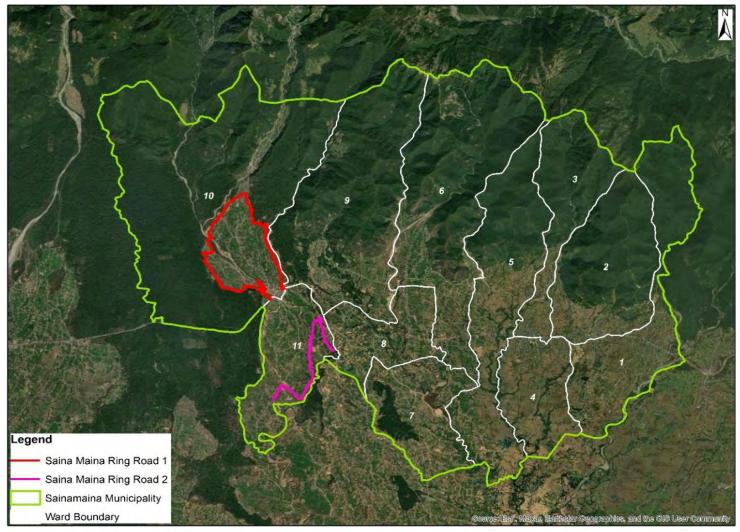


Figure 10: Location of Subprojects in Sainamaina Municipality

Source: Google Earth and Department of Survey-Nepal, 2023

### E. Lumbini Sanskritik Municipality Subprojects

87. Under the scope of URLIP, roads, Municipal Building and Bus terminal in Lumbini Sanskritik Municipality. The proposed roads, bus terminal and municipal building are located within 1 km distance from the Lumbini World Heritage Site (Figure 7). The nearest project component is the Mahilwar Chowk-Bus Terminal Road that starts from Vishnupura road which border the Lumbini World Heritage Site.

88. **Mahilwar Chowk-Proposed Bus Terminal-Highway Road (3.96 km):** The starting location of the proposed road to bus terminal is Mahilwar chowk from Vishnupura road. The Vishnupura road is the main road that surrounds the Lumbini world heritage site. The proposed road is the existing road located within ward number 10 and 4 of Mayadevi Rural Municipality and ends at Jhulanipur. (Information will be incorporated once the Feasibility study is done).

Bus Terminal: The Bus Terminal is located in Ward-10, Madhubani of the Lumbini 89. Sanskritik Municipality. Geographically the proposed location is situated at 27°40'45.1164" North and longitudes 83°30'25.272". It lies at a distance of 2.5 km from Jhulanipur, the nearest place on the Siddhartha Highway. The site size of the proposed Bus Terminal is 11,775m2. The main concept of the Bus Terminal is to separate the area into two main zones. The primary objective is to accommodate the daily departures and arrivals of driving buses. Its gross floor area (GFA) is 735m2 with 1 story, the inside accommodate ticket booths, cafeteria, shops, waiting lounge, and administrative office. The sub-function of the Bus Terminal is to provide long-term parking for buses and trucks. The entrances to the two zones are separated by different gates. In front of the terminal building will be a pick-up and drop-off point for taxis and private vehicles as well as the intra-bus stop. The bus terminal will be developed with all the amenities and facilities for terminal users, staff, drivers and other vehicle operators and workers. These include drinking water, sanitation, adequate lighting, etc., Given the low-lying nature of land, and a drain flowing through the into Koiliwaha river, a proper drainage system will be provided to avoid flooding of terminal or surrounding area. It is proposed to raise the ground level of the site by 2-3 m. A conceptual drainage design is developed as part of feasibility study is given in Fugure 15. Detailed site investigations and surveys will be conducted during the detailed design, and drainage system design will be finalized.

90. **Municipal Building and Access Road:** The Lumbini Sanskritik Municipality has proposed the construction of the Municipal building in ward no. 3 of Lumbini Sanskritik Municipality and is 600m distance at southern side from the Lumbini World Heritage Site. The proposed building area is 158817.19 sq.km. The proposed building will cover an area of about 1400 sq. m(approximately 30 m x 45 m), which is about 9% of the total available land area. Site is located close to River Telar, and a minimum 20 m distance will be maintained from the riverbank. The building will be of five floors (ground + 4 floors) and will be provided with all necessary amenities and facilities, including drinking water supply, toilets / sanitation with on-site septic tank (sealed bottom and sides) and soak pit, solid waste collection bins, parking, lighting, fencing etc., An access road of 7 m wide, and 200 m long will be constructed from the nearest road. This will be a new road, and land is currently vacant, and there are no trees. Surrounding area is being developed as residential layouts.

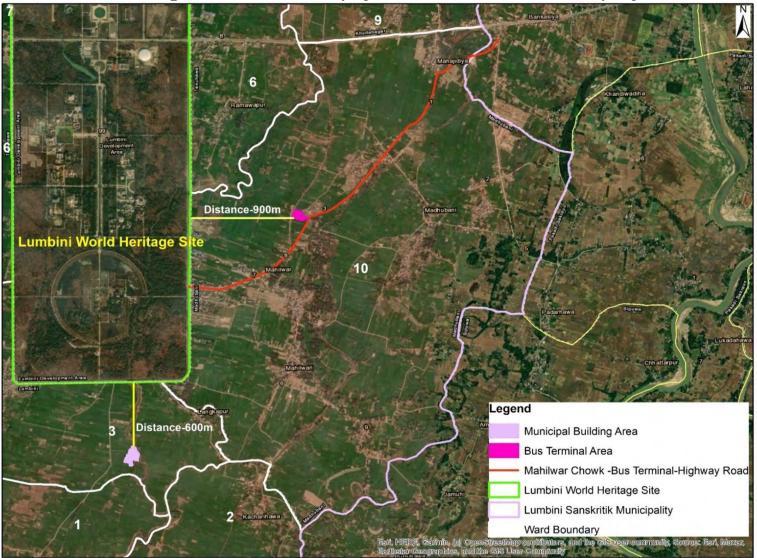
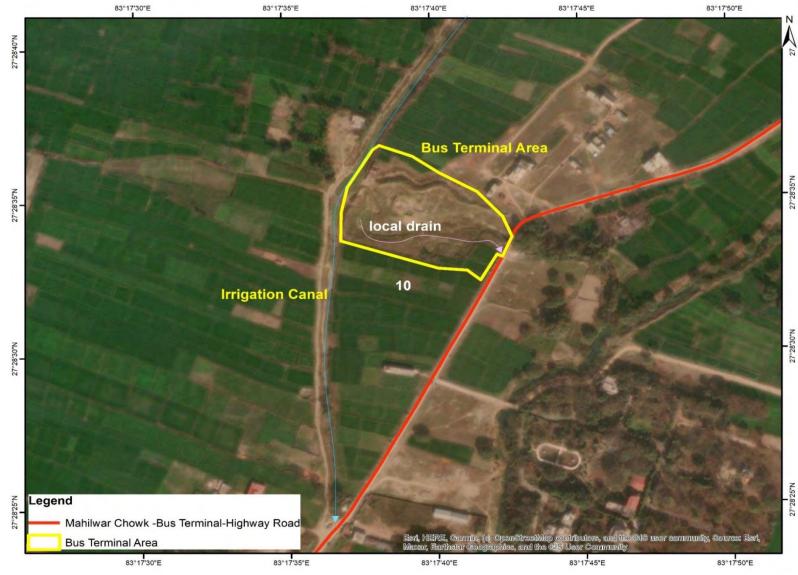


Figure 11: Location of Subprojects in Lumbini Sanskritik Municipality

Source: Google Earth and Department of Survey-Nepal, 2023



# Figure 12: Location of Proposed Bus Terminal Area

Source: Google Earth and Department of Survey-Nepal, 2023

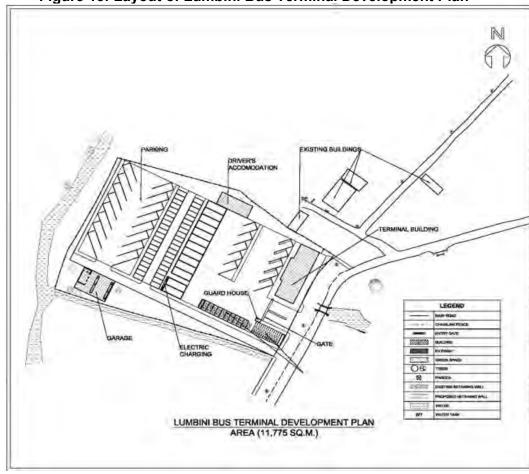
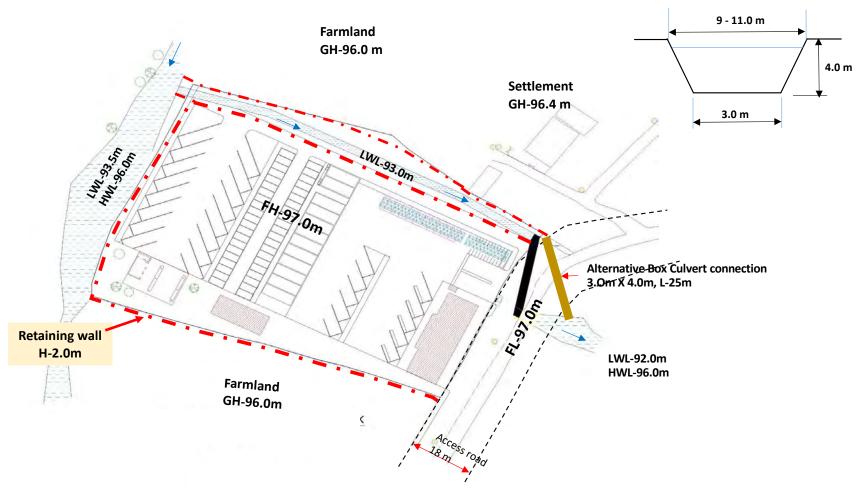


Figure 13: Layout of Lumbini Bus Terminal Development Plan

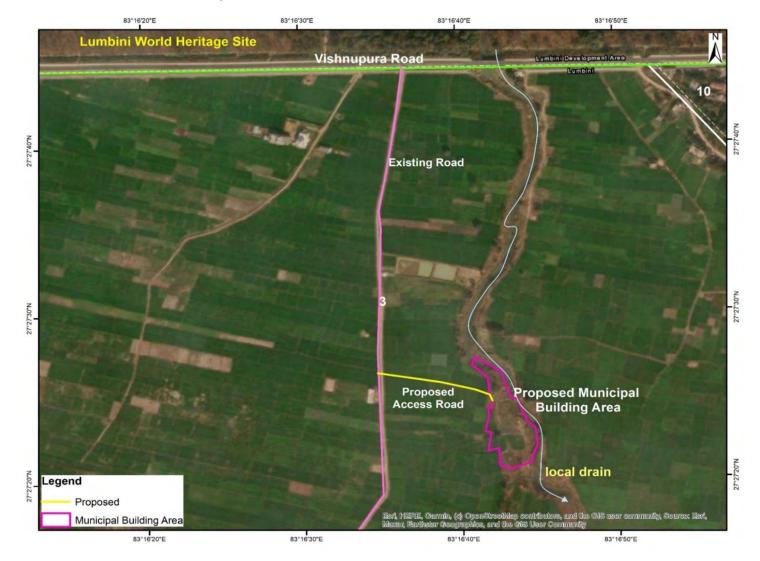
Source: Feasibility Study Report, 2023

Figure 14: Conceptual drainage design at Bus Terminal

**Proposed drain section** 



Note: This figure is as per the conceptual design and feasibility study and dimensions and levels of units shown are tentative; the drainage design will be finalized during the detailed design after the detailed site surveys to ensure proper collection and conveyance of canal emergency discharges and surface runoff from the site and surrounding area to river via existing culvert on the access road.



# Figure 15: Location of Proposed Bus Terminal Area

Source: Google Earth and Department of Survey-Nepal, 2023

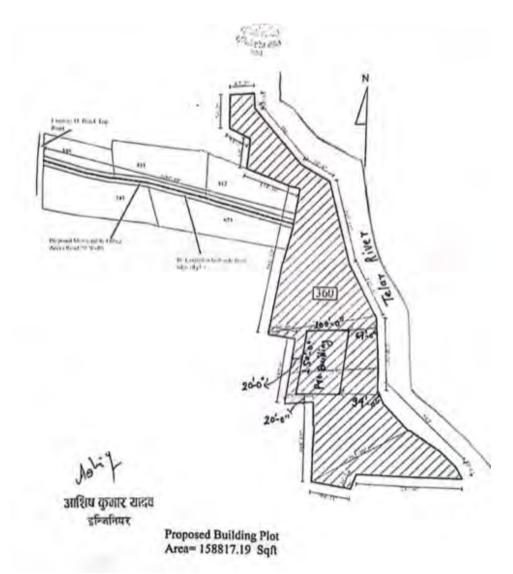


Figure 16: Proposed Municipal Building Site, Access Road and Building Footprint

Source: Lumbini Sanskritik Municipality, 2023

#### Figure 17: Photographs of the Road Sections proposed in Municipalities of West Urban Corridor





Source: Field Visits conducted by Team

# IV. DESCRIPTION OF BASELINE ENVIRONMENT

# A. Project Influence Area

91. The primary objective in this chapter is to provide an environmental baseline of the proposed subprojects in Tilottama, Devdaha, Sainamaina, Siddharthanagar and Lumbini Sanskritik Municipalities. Baseline data includes an inventory of physical, ecological and socioeconomic parameters. Baseline environmental data presented in this chapter are based on available secondary information. No sampling for air quality, noise and water quality was conducted. Baseline environmental monitoring will be conducted before the start of construction.

92. The primary impact area will be confined along the alignment of the roads and proposed project sites for cold storage, bus terminal and municipal building. Delivery of construction materials to the site would extend the project influence area. This means that during transport of construction materials, the impact area is extended along the roads being traversed by the transporting equipment.

# B. Physical Environment

93. Location and Topography. Tilottama, Devdaha, Sainamaina, Siddharthanagar and Lumbini Sanskritik Municipalities lies in Rupandehi district of Lumbini Province. Tilottama Municipality is surrounded by Rohini River and Devdaha Municipality in the east. Tinau River and Siyari and Sudhodhan Rural Municipality in the west, Butwal Sub-metropolitan City in the north and Omsatiya and Siddharthanagar Municipality in the south. The six lane Belahiya-Siddharthanagar-Butwal road section of the Siddhartha Highway passes through the mid of Tilottama Municipality and divides the Municipality into eastern and western part. Similarly, Sainamaina Municipality is situated in the lap of Chure hills and is 15 km north from the birthplace of Lord Buddha, Lumbini. It is surrounded by Butwal sub-metropolitan city in the east, Badhganga Municipality of Kapilvastu district in the west, Sitganga Municipality of Arghakhanchi district, Rainadevi Chahara and Tinau Municipality of Palpa district in the north and Shudhdodhan, Kanchan and Gaidhawa municipalities in the south. Siddharthanagar is considered as an industrial town as well as an economic center for the Western Nepal. The topography of three municipalities Lumbini Sanskriti, Tilottama and Siddharthanagar are on the flat lands with elevation ranges 120m to 200m. Other two Municipalities Devdaha and Sainamaina are located on both flat land and chure hill with elevation ranges 130m to 980m.

94. Project towns are located in the western part of Nepal, about 250 km west of capital city Kathmandu. Largest town is Sidharthangar, spread over 36.03 sq. km and housing 76,307 population. Area and the population of the other four towns are as follows: Tilottama 126.2 sq.km and 149,657 population, Sainiama 162.18 sq.km and 55,822 population, Devdaha 136.96 sq.km and 75,658 population and Lumbini Sanskritik 112.21 sq.km and 72497 population (Census 2011). Municipalities are spread over large expanses of lands covered with urban areas, periurban and small habitations, agriculture and forest areas within the municipal jurisdiction. Municipal jurisdiction and general view of project towns are shown in Figure 18 to Figure 27.



# Figure 18: Tilottama Municipality

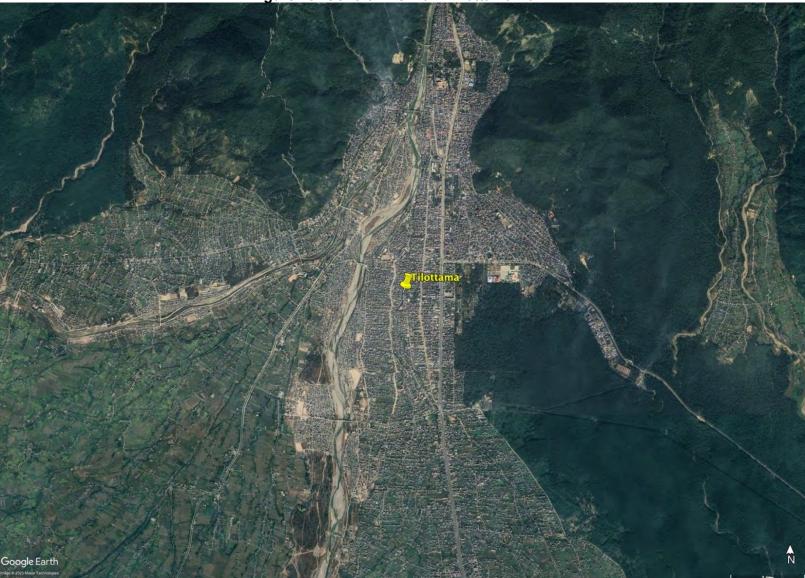
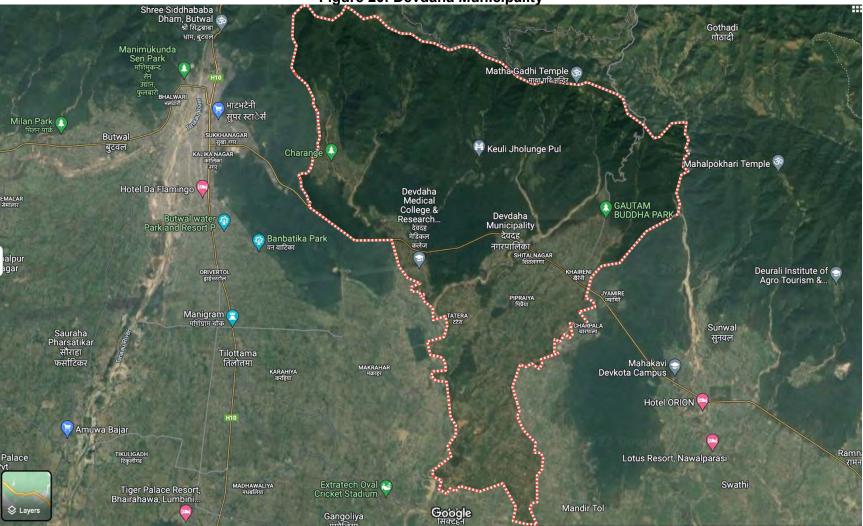


Figure 19: General View of Timottama Town



Figure 20: Devdaha Municipality



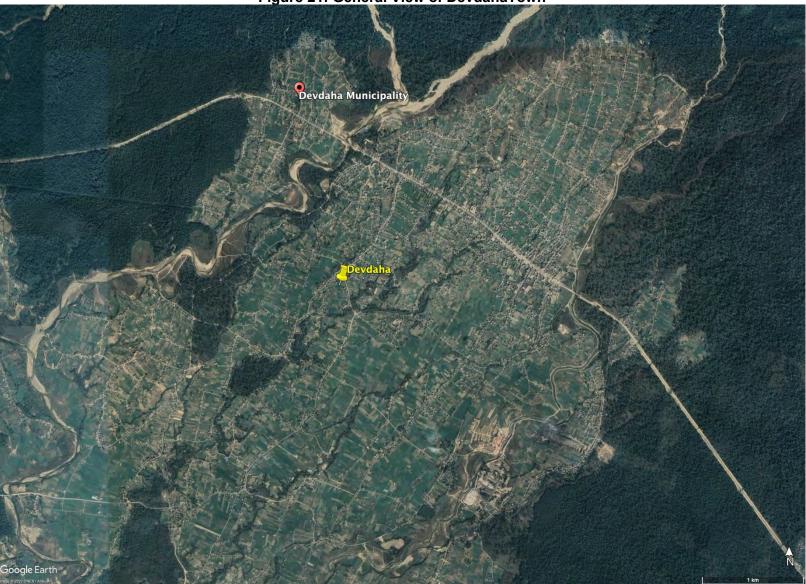


Figure 21: General View of DevdahaTown

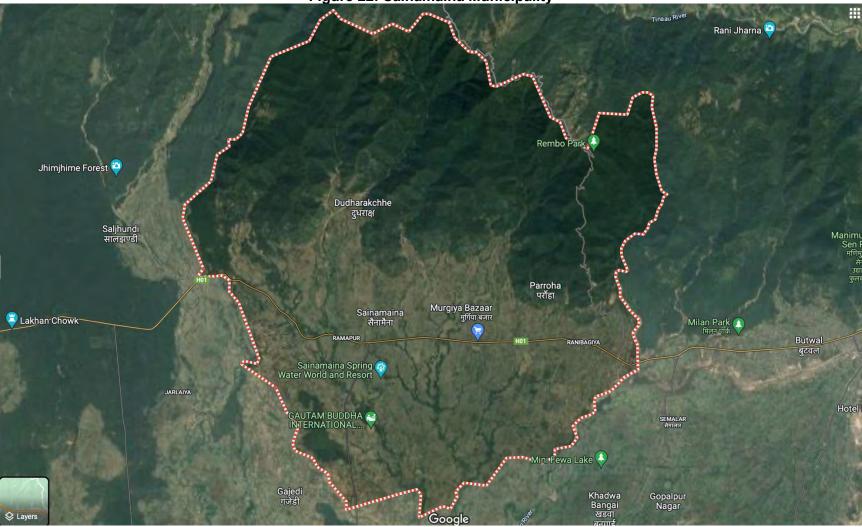


Figure 22: Sainamaina Municipality

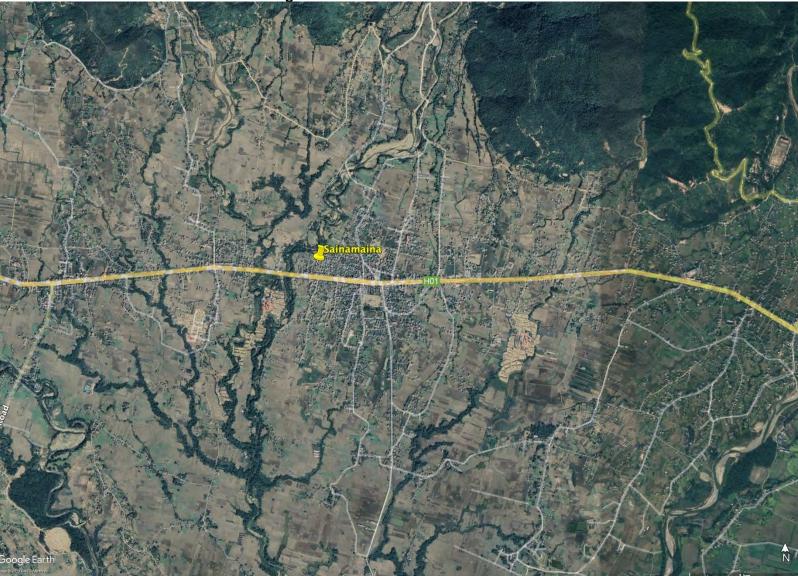
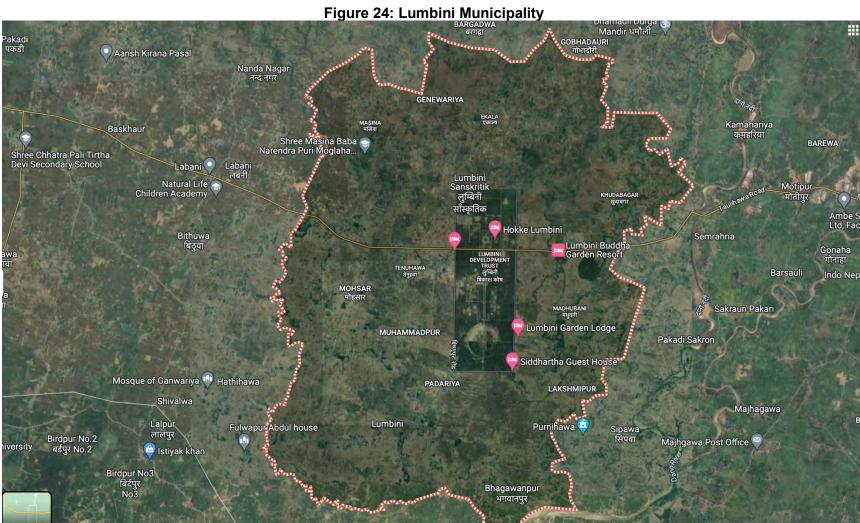


Figure 23: General View of Sainamaina Town



Google

S Layers

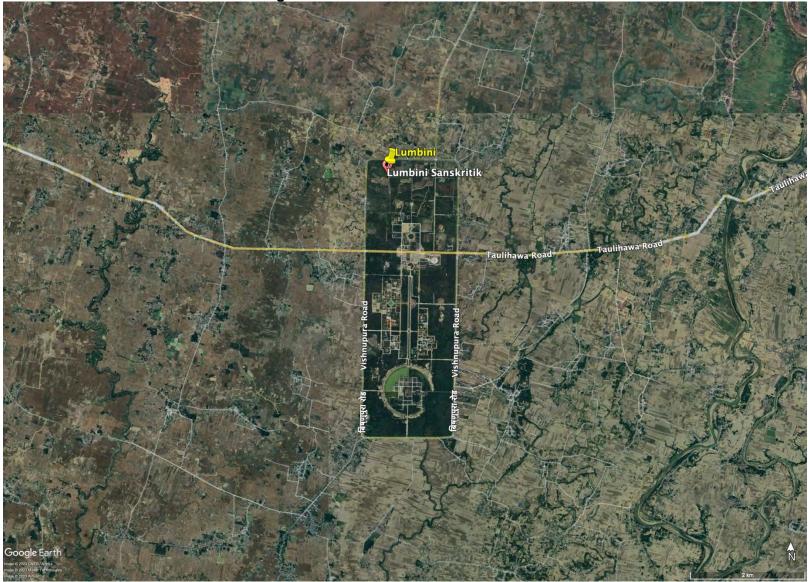


Figure 25: General View of LumbiniTown

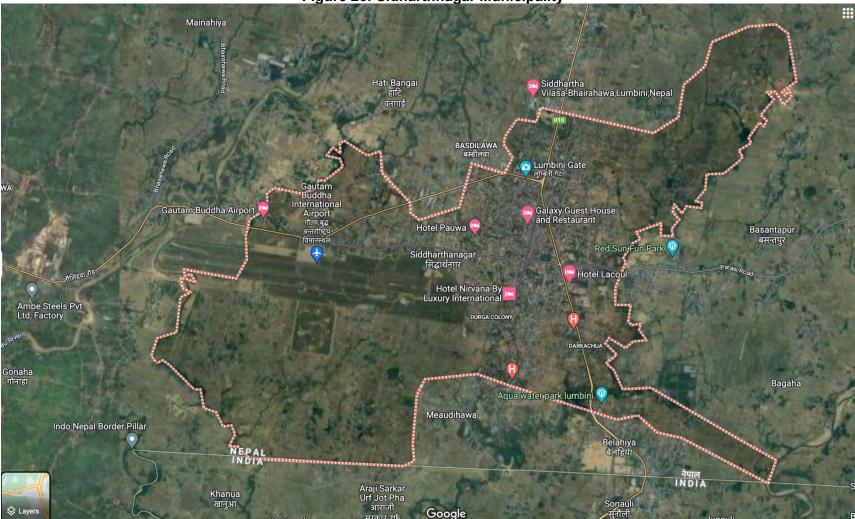
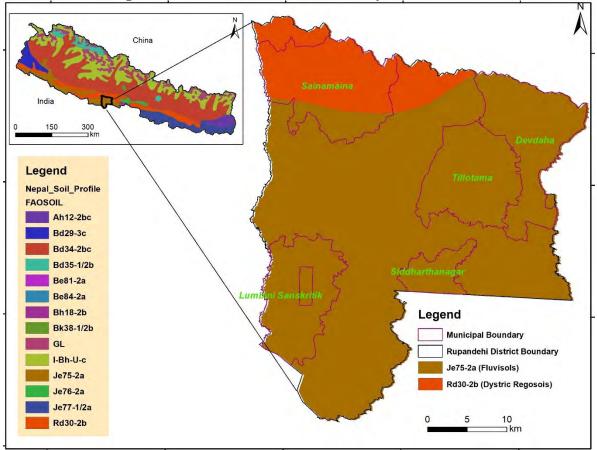


Figure 26: Sidharthnagar Municipality



Figure 27: General View of Sidharthnagar Town

95. Geology and Soils. The geological formation of the project area is of Quaternary era with the recent alluvium deposit consisting of the boulders, gravels, sands and clays. According to FAO/UNESCO's SOTER (Soil and Terrain) database, calcaric phaeozems and eutric gleysols are the dominant soil type found in Drivertole-Shivapur road section. Similarly, in Patthardanda-Tinau road, eutric gleysols and eutric fluvisols are the dominant soil type. The soil classifications of the project area are described in Table 15 and Figure 29.





Source: FAO/UNESCO's SOTER (Soil and Terrain) database

| Table 15: Description of FAO's Soil Type |   |  |  |  |
|--|---|--|--|--|
| Gleysols                                 | They are formed under waterlogged conditions and is produced by                   |  |  |  |
|  | rising groundwater.   |  |  |  |
| Phaeozem                                 | Phaezoms are marked by a <u>humus</u> -rich surface layer covered in the natural  |  |  |  |
|  | state with abundant grass or <u>deciduous forest</u> vegetation. They have a high |  |  |  |
|  | content of available calcium ions bound to soil particles.                        |  |  |  |
| Fluvisols                                | Fluvisols are found typically on level topography that is flooded periodically by |  |  |  |
|  | surface waters or rising groundwater, as in river floodplains.                    |  |  |  |

Source: FAO/UNESCO's SOTER

96. Weather and Climatic Condition. The project area has a sub-tropical and tropical climate. The temperature gets hotter starting from the month of March and continues to be hot until the month of August. The maximum temperature reaches up to 42.4°C and minimum temperature up to 8.75°C. In the months of mid-December and mid-January, the project area experiences cold weather along with the incidence of cold wave. Monsoon winds bring ample rainfall from June to August. The average annual rainfall in the area is 1,160 mm.

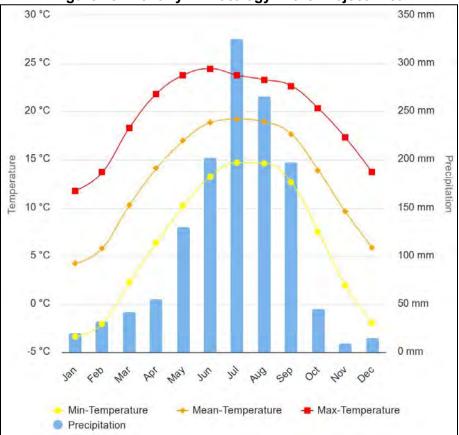


Figure 29: Monthly Climatology in the Project Area

97. Air Quality. Baseline data on air quality for the subproject area is not available. The subproject location is in a mixed-use area (residential, commercial and institutional). There are no heavy polluting industries in the area. Non-point sources of air pollution in the subproject site include emissions from vehicles, and dust from loose soil. The contractor will be required to establish the baseline air quality before the start of construction.

98. **Noise Level**. Baseline data on noise is not available for the subproject area. Some sources of noise pollution in the subproject site may include motor vehicles, construction work, audio entertainment systems, loudspeakers and noisy people. The contractor will be required to establish the baseline noise levels before the start of construction.

99. **Hydrology**. Tinau River is the major watershed area present in the western part of the Tilottama Municipality. Tinau River originates from the range of Chure, Siwalik and Mahabharat hills. It is a perennial river system. 16 and 13 Mauja Irrigation System and 4 Tapaha (main canal) irrigation system is in operation in the Municipality due to the continuous flow of water from Tinau River. In addition to irrigating agricultural land, the Tinau River has contributed positively to the environment. Tinau River is flashy and floods frequently, which has resulted in casualties in Rupandehi district during the monsoon seasons with high rainfall. Areas nearby Tinau river bank and Bhalwari are flood-prone areas during monsoon. However, the project area lies in the highland region from Tinau River, thus road damage due to flooding in the river is unlikely.

Sources: Climate Change Knowledge Portal, 2023

100. Tenar River, Danda Khola and Ghagara Khola are others major natural drainages in the project area. The existing water courses serve as canals for providing water to farmlands located at the downstream drains that collect surface run-off from major parts of the city. Over the years, with increasing development of buildings and paved areas, run-off has increased, which has made the drainage situation progressively worse. At present, the sizes of these water courses have been reduced significantly due to encroachment, lack of proper maintenance and dumping of waste in existing drains reducing their capacity to effectively function as drains during the monsoons.

101. There are various ponds and lakes in the project areas, especially in Lumbini Sanskritik municipality. Panbari and Rajabari are two water bodies / wetlands located in Sainamaina. Panbari is close to a project road. This is now in poor condition, and holds only limited water, and used for fishing. The Integrated hydrological hazard map of the Rupandehi District is presented in Figure 30.

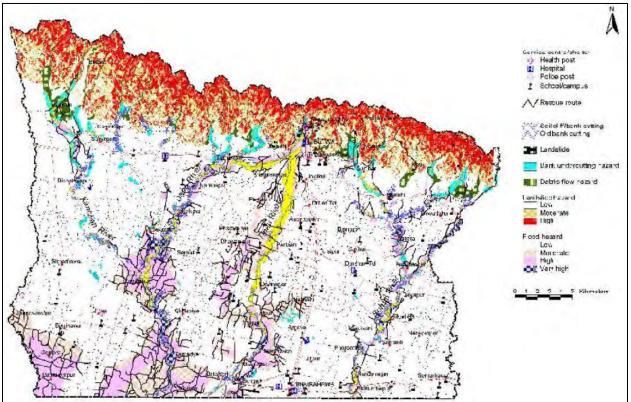


Figure 30: Integrated hydrological hazard map of the Rupandehi District

Source: Hydrological hazard mapping of Rupandehi district, Journal of Nepal Geological Society.

#### C. Biological Environment

102. The project site does not lie within any protected areas and ecologically sensitive areas. The nearest protected area, i.e., Chitwan National Park is located about 50 Km aerial distance away from the project area. Three municipalities Sainamaina, Devdaha and Tilottama have the community forest area coverages whereas Lumbini Sanskritik and Siddharthanagar has no major forest coverages areas with few small patches only. The details of the biological environment and the community forests information are mentioned in the following sections.

103. **Community Forests.** Community forestry is a highly popular program in Nepal's forestry sector. Initially, community forest management focused on protection, but it has now shifted towards production-oriented practices with the implementation of scientific forest management plans. Local communities attach great importance to community forest management. The National Forest Plan (1976) was the first policy document to recognize the significance of people's participation in forest management. Community forestry was prioritized as a major program in the Master Plan for the Forestry Sector (1989) and has been widely implemented following the enactment of the Forest Act (1993) and the Forest Regulation (1995), which have amended as the Forest Act (2019) and the Forest Regulation (2022). These act and regulation provide a clear framework for the protection, management, and utilization of all types of national forests, including community forests. These forests play a vital role in maintaining environmental services such as erosion control, watershed protection, wind protection, species habitat, and carbon storage. The Ministry of Forests and Environment, along with its respective departments, provincial ministries, community forestry user groups (CFUGs), and District Forest Office (DFO), are the major executing agencies for forest management in Nepal. The production and harvesting of forest products can have a significant benefit on community development, forest management activities, and pro-poor programs (including indirect benefits such as environmental and ecosystem services.

104. In Sainamaina Municipality the proposed existing Panbari-Saljhandi Road section passes through the two community forest areas Kanchan CF and Jhimjhimiya-Bhulkepani CF (Figure 31). The upgrading works of the proposed road will have no major impacts to the vegetations in Sainamaina. In Devdaha municipality the proposed three roads passes through the four community forests; Milan CF, Buddha Mawali CF, Shristhi CF and Srijana CF (Figure 32). In Tilottama Municipality the Drivertole-Shivapur Road does not passes through the forest areas but the 1 km of road stretches runs nearby the Karahiya CF (Figure 33).

| Chainage  | Name of CF             | Remarks   |
|---|------------------------|---|
| Ch.0+000 to   | Saljhandi CF           | Road does not pass through this CF but nearby.                      |
| Ch.0+370  |                        |   |
| Ch.0+370 (Singha<br>Darja CF's starting<br>point is Panbari<br>wetland) to Ch.1+<br>750 | Singha Darja CF        | Road does not pass through this CF .CF adjacent to Panbari wetland. |
| Ch.1+760 to<br>Ch.4+140   | Kanchan CF             | Road passes through the CF.   |
| Ch.4+140 to   | Jhimjhimiya-Bhulkepani | Road passes through the CF.   |
| Ch.5+670  | CF                     |   |
| Above Ch.5+670  | Pahila Khola CF        | Road does not pass through this CF but nearby.                      |

Table 16: Community Forest along and nearby Panbari-Saljhandi Road -Sainamaina

Source: Field Study, 2023

| Chainage   | Name of CF                 | Remarks                     |
|--|----------------------------|-----------------------------|
| Bhaluhipul- Medical                                | College-Bhatatol-Mukhiya T | ol Piparahiya-Singha Road   |
| Ch.2+170   | Milan CF                   | Road pass through this CF.  |
| Ch.4+000 to Ch.4+<br>110                           | Buddha Mawali CF           | Road passes through the CF. |
| Ch.5+040   | Shristhi CF                | Road passes through the CF. |
| Banchauki-MaydeviPark-Mildanda- Buddha Circut Road |                            |                             |

| Name of CF  | Remarks  |  |  |  |
|---|--|--|--|--|
| Srijana CF  | Road passes through the CF.                                  |  |  |  |
|   |  |  |  |  |
| Buddha Mawali CF                                  | Road passes through the CF.                                  |  |  |  |
|   |  |  |  |  |
| Hatbazaar- Mayadevi Marga- Banaha, Tilottama Road |  |  |  |  |
| Buddha Mawali CF                                  | Road passes through the CF.                                  |  |  |  |
|   |  |  |  |  |
|   | Srijana CF<br>Buddha Mawali CF<br>Marga- Banaha, Tilottama I |  |  |  |

Source: Field Study, 2023

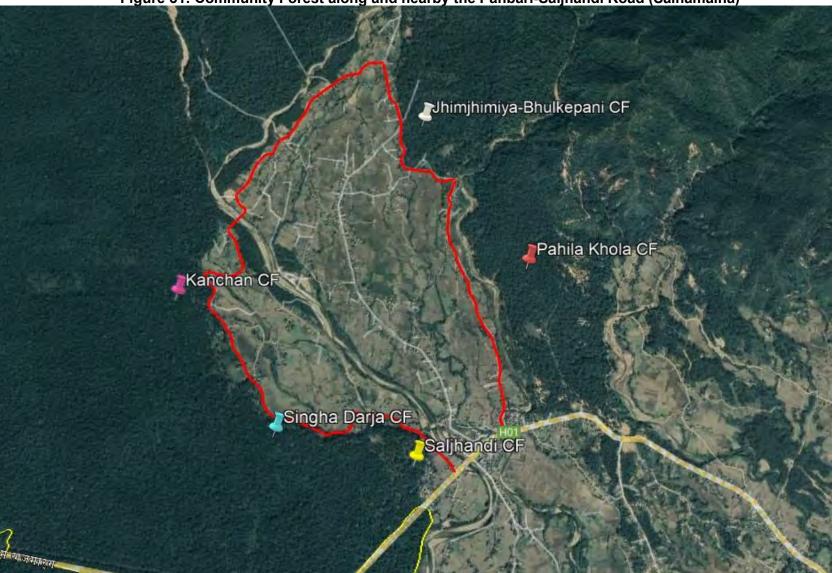


Figure 31: Community Forest along and nearby the Panbari-Saljhandi Road (Sainamaina)

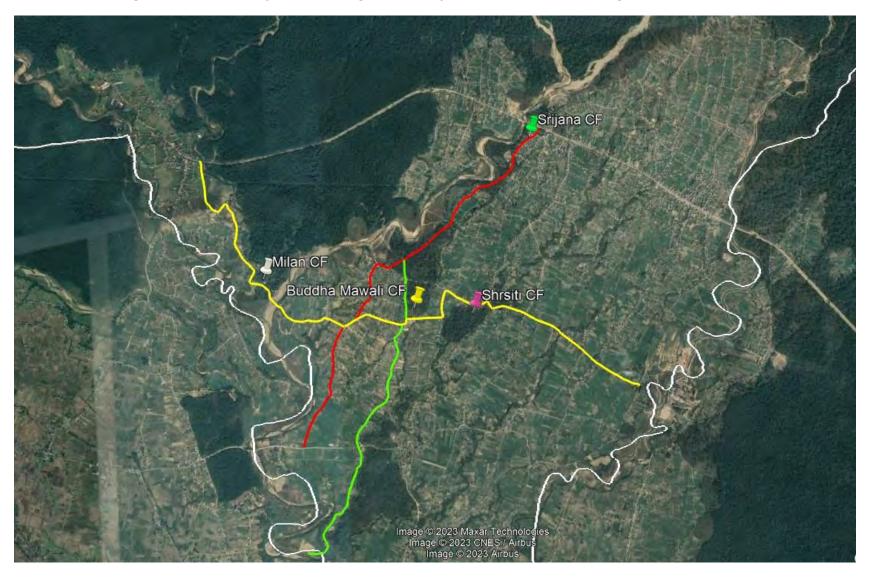


Figure 32: Community Forest along and nearby proposed three road alignments (Devdaha)

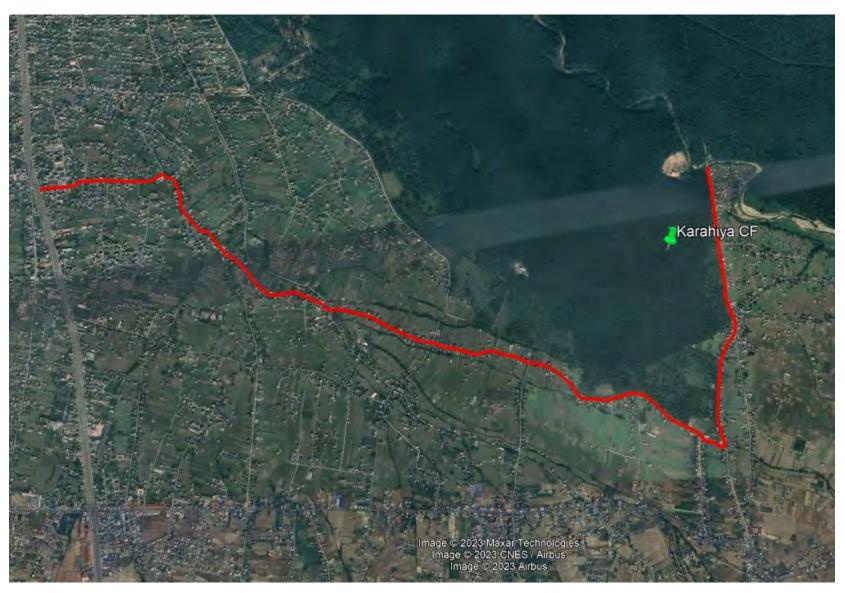


Figure 33: Community Forest nearby the Drivertole-Shivapur Road (Tilottama)

105. **Vegetation**. The major floras recorded along the road alignments and within the community forests are Sal (*Shorea robusta*), Simal (*Bombax ceiba*), Kyamuno (*Eugenia operculata*), Khayer (*Senegalia catechu*), Teak (*Tectona grandis*), Botdhayero (*Lagerstroemia parviflora*), Asna (*Terminalia tomentosa*), Jaamun (*Syzygium cumini*), Harro (*Terminalia chebula*), Barro (*Terminalia balearica*) and Sissoo (*Dalbergia sissoo*).

| S.N. | Common/Local Name | Scientific Name          | GoN | IUCN |
|------|-------------------|--------------------------|-----|------|
| 1.   | Sal               | Shorea robusta           | Р   | LC   |
| 2.   | Simal             | Bombax ceiba             | Р   | LC   |
| 3.   | Kyamuno           | Eugenia operculata       | -   | LC   |
| 4.   | Khayer            | Senegalia catechu        | -   | LC   |
| 5.   | Teak              | Tectona grandis          | -   | DD   |
| 6.   | Botdhayero        | Lagerstroemia parviflora | -   | LC   |
| 7.   | Sisau             | Dalbergia sissoo         | -   | LC   |
| 8.   | Asna              | Terminalia tomentosa     | -   | LC   |
| 9.   | Jaamun            | Syzygium cumini          | -   | LC   |
| 10.  | Harro             | Terminalia chebula       | -   | LC   |
| 11.  | Barro             | Terminalia balearica     | -   | LC   |
| 12.  | Sissoo            | Dalbergia sissoo         | -   | LC   |

Table 18: Major Vegetation found in the Project Area

Source: Field Study, 2023

Note: LC: Least Concern, DD: Data Deficient, and P; Protected

106. **Mammals**. In the community forest areas, the major mammals to be in existence are mentioned in **Table 19**. The information was collected from the local people and the community forest representatives during consultation.

| S.N.    | Local Name/English Name          | Scientific Name   | GoN | IUCN |
|---------|----------------------------------|-------------------|-----|------|
| 1.      | Ratuwa (Barking Deer)            | Muntiacus muntjak | -   | LC   |
| 2.      | Syal (Golden Jackel)             | Canis aureus      | -   | LC   |
| 3.      | Rato Badar (Rhesus Macaque)      | Macaca mulatta    | -   | LC   |
| 4.      | Spotted Deer (Chittal)           | Axis axis         | -   | LC   |
| 5.      | Kharayo (Indian Hare)            | Lepus nigricollis | -   | LC   |
| 6.      | Bandel (Wild Boar)               | Sus scrofa        | -   | LC   |
| 7.      | Dumsi (Indian Crested Porcupine) | Hystrix indica    | -   | LC   |
| Courses | Field Study 2022                 |                   |     |      |

 Table 19: List of Mammals found in the Project Area

Source: Field Study, 2023

107. **Aves**. In the project areas the following species of birds were recorded from project site, and its peripheral area.

| S.N. | Local Name                   | Scientific Name          | GoN | IUCN |
|------|------------------------------|--------------------------|-----|------|
| 1.   | Bakulla (Cattle Egret)       | Bubulcus ibis            | -   | LC   |
| 2.   | Ghar Bangera (House sparrow) | Passer domesticus        | -   | LC   |
| 3.   | Parewa (House Piegon)        | Columba livia            | -   | LC   |
| 4.   | Dhukur (Spotted dove)        | Streptopelia chinensis   | -   | LC   |
| 5.   | Dangre Ruppi (Common Myna)   | Acridotheres tristis     | -   | LC   |
| 6.   | Ghar Kaag                    | Corvus splendens         | -   | LC   |
| 7.   | Bulbul (Red-vented Bulbul)   | Pycnonotus cafer         | -   | LC   |
| 8.   | Koili (Asian koel)           | Eudynamys scolopaceus    | -   | LC   |
| 9.   | Jureli (Nightangle)          | Hypsipetes leucocephalus | -   | LC   |

Table 20: List of Birds found in the Project Area

| S.N. | Local Name                   | Scientific Name      | GoN | IUCN |
|------|------------------------------|----------------------|-----|------|
| 10.  | Sugaa (Rose-ringed Parakeet) | Alexandrinus krameri | -   | LC   |
| 11.  | Sarus Crane (Native Bird)    | Grus antigone        | V   | V    |

Source: Field Visit, 2023

108. **Herpetofauna**. There are six species of herpetofauna listed during the field visit in the project site and the detail of those with their protected status is shown in the following table.

| S.N. | Local Name                         | Scientific Name            | GoN | IUCN |
|------|------------------------------------|----------------------------|-----|------|
| 1.   | Bhyaguta (Asian Common toad)       | Duttaphrynus melanostictus | -   | LC   |
| 2.   | Cheparo (Common Garden Lizard)     | Calotes versicolor         | -   | LC   |
| 3.   | Ajingar (Asiatic Rock Python)      | Python molurus molurus     | Р   | V    |
| 4.   | Sun Gohoro (Golden Monitor Lizard) | Varanus flavescens         | Р   | EN   |
| 5.   | Krait (Common krait)               | Bungarus caeruleus         | -   | LC   |
| 6.   | Dhaman (Oriental rat-snake)        | Ptyas mucosa               | -   | LC   |

#### Table 21: List of Herpetofauna found in the Project Area

Source: Field Study, 2023

109. **Fishes**. Tinahu River, Danda Khola and Ghagara Khola are the major natural drainages nearby project areas. The species of fish found in nearby water bodies of the project area is given in the following table.

| Table 22: List of Fishes found in the Project Area |                          |                       |     |      |
|--|--------------------------|-----------------------|-----|------|
| S.N.   | Local Name/English Name  | Scientific Name       | GoN | IUCN |
| 1.   | Rohu (Major Carp)        | Labeo rohita          | -   | LC   |
| 2.   | Rewa (Reba Carp)         | Cirrhinus reba        | -   | LC   |
| 3.   | Budhuna (Gotyla)         | Garra gotyla          | -   | LC   |
| 4.   | Titai (River Stone Carp) | Psilorhynchus sucatio | -   | LC   |
| 5.   | Nepti (Danio)            | Danio dangila         | -   | LC   |

#### Table 22: List of Fishes found in the Project Area

Source: Field Study, 2023

110. **Total Tree to be cut down and saved.** From the field study it is estimated that there 170 trees of different species to be cut down whereas 56 trees can be saved during the construction of proposed subproject. The detail of species to be cut and saved as per the subproject is shown in following table.

Table 23: List of trees to be cut down and saved in the Road Subprojects

| Chai                                | nage  | No. o   | f Trees | Trac Species   |
|-------------------------------------|-------|---------|---------|--|
| From                                | То    | Cut     | Saved   | Tree Species   |
| Drivertole-Shivapur Road, Tilottama |       | lottama |         |  |
| 0+000                               | 1+000 | 9       | 3       | Mango ( <i>Mangifera indica</i> ), Peepal ( <i>Ficus religiosa</i> ), Neem ( <i>Azadirachta indica</i> ), Shwami ( <i>Prosopis cineraria</i> ), Sarifa ( <i>Annona squamosal</i> ), Bakaino ( <i>Melia azedarach</i> ), Kalki Phul ( <i>Callistemon citrinus</i> )           |
| 1+001                               | 2+000 | 17      | 1       | Neem (Azadirachta indica), Shwami (Prosopis cineraria),<br>Sarifa (Annona squamosal), Bakaino (Melia azedarach),<br>Kalki Phul (Callistemon citrinus), Dabdabe (Garuga<br>pinnata), Kalki Phul (Callistemon citrinus), Amala<br>(Phyllanthus emblica), Ashoka (Saraca asoca) |

| Chai      | nage         | No. o     | f Trees    | Tree Species  |
|-----------|--------------|-----------|------------|---|
| From      | То           | Cut       | Saved      | Tree Species  |
| 2+001     | 3+000        | 10        | 0          | Neem (Azadirachta indica), Bakaino (Melia azedarach),<br>Mango (Mangifera indica), Kadam (Neolamarckia<br>cadamba), Katahar (Artocarpus heterophyllus)  |
| 3+001     | 4+000        | 0         | 0          |   |
| 4+001     | 5+000        | 3         | 3          | Bar (Ficus benghalensis), Peepal (Ficus religiosa), Shwami (Prosopis cineraria), Jamun (Syzgium cumini)   |
| Pattharda | anda-Tinau,  | Tilottam  | na         |   |
| 0+000     | 0+880        | 7         | 0          | Ashoka (Saraca asoca), Cherry (Muntingia calabura), Neem (Azadirachta indica)   |
| Bhaluhip  | ul-Medical   | College,  | Devdaha    |   |
| 0+000     | 0+190        | 6         | 0          | Neem ( <i>Azadirachta indica</i> ), Bhellar ( <i>Trewia nudiflora</i> ),<br>Mango ( <i>Mangifera indica</i> ),  |
| 0+217     | 1+050        | 14        | 0          | Bhellar ( <i>Trewia nudiflora</i> ), Sisso ( <i>Dalbergia sisso</i> ), Bakaino<br>( <i>Melia azedarach</i> ), Neem ( <i>Azadirachta indica</i> ), Mango<br>( <i>Mangifera indica</i> )  |
| 2+465     | 2+490        | 2         | 0          | Unknown   |
| 4+100     | 4+110        | 2         | 0          | Sal (Shorea robusta), Peepal (Ficus religiosa)  |
| 5+330     | 5+430        | 4         | 0          | Sal (Shorea robusta)  |
| 5+705     | 5+710        | 1         | 1          | Amaro (Spondias pinnata)  |
| 6+170     | 7+170        | 7         | 0          | Karma (Adina cordifolia), Peepal (Ficus religiosa),<br>Kadam(Neolamarckia cadamba), Tilkar (Coccinia grandis),  |
| Banchau   | ki-MayaDev   | iPark Ro  | oad, Devda | aha   |
| 0+000     | 1+090        | 2         | 0          | Shami (Prosopis cineraria), Mango (Mangifera indica)  |
| 1+600     | 2+440        | 3         | 15         | Asna (Terminalia elliptica), Sal (Shorea robusta)   |
| 2+530     | 3+940        | 15        | 0          | Sal (Shorea robusta), Asna (Terminalia elliptica), Dumri<br>(Ficus racemosa), Mango (Mangifera indica), Neem<br>(Azadirachta indica), Bakaino (Melia azedarach)   |
| Ward 8 H  | aat bazar- M | /layaDev  | i Marga R  | oad, Devdaha  |
| 0+000     | 0+600        | 4         | 4          | Sal (Shorea robusta), Asna (Terminalia elliptica)   |
| 1+160     | 3+480        | 11        | 0          | Peepal (Ficus religiosa), Bar (Ficus benghalensis), Bakaino (Melia azedarach), Bhellar (Trewia nudiflora)   |
| Panbari t | o Saljhandi  | Ring Ro   | ad, Saina  | Maina   |
| 0+000     | 1+330        | 1         | 0          | Ephiphytes on Asna (Terminalia elliptica)   |
| 2+520     | 2+890        | 1         | 2          | Sal (Shorea robusta), Asna (Terminalia elliptica)   |
| 5+560     | 8+862        | 2         | 13         | Sal (Shorea robusta), Bar (Ficus benghalensis), Peepal (Ficus religiosa), Mango (Mangifera indica),   |
| Duimuha   | n chowk to   | Thali Ri  | ng Road, S | Saina Maina   |
| 0+000     | 0+180        | 6         | 0          | Bakaino ( <i>Melia azedarach</i> ), Neem ( <i>Azadirachta indica</i> ),<br>Sissoo ( <i>Dalbergia sissoo</i> ), Jamun ( <i>Syzgium cumini</i> ),<br>Dabdabe ( <i>Garunga pinnata</i> )   |
| 0+180     | 1+820        | 0         | 1          | Peepal (Ficus religiosa)  |
| Bus Term  | inal Access  | s Road, I | Lumbini S  | anskritik   |
| 0+000     | 3+960        | 32        | 6          | Mango (Mangifera indica), Neem (Azadirachta indica),<br>Bakaino (Melia azedarach), Amaro (Spondias pinnata),<br>Kadam (Neolamarckia cadamba), Saijan (Moringa oleifera),<br>Peepal (Ficus religiosa), Bhellar (Trewia nudiflora), Sisso<br>(Dalbergia sisso), Babur (Acacia nilotica), Guava (Psidium<br>guajava), Jamun (Syzgium cumini), Simal (Bombax ceiba),<br>Imli (Tamarindus indica), |

| Chai     | nage                         | No. of Trees |       | Tree Species   |  |  |  |
|----------|------------------------------|--------------|-------|--|--|--|--|
| From     | То                           | Cut          | Saved | Thee Species   |  |  |  |
| Urban Ro | Urban Roads, Siddharthanagar |              |       |  |  |  |  |
| 27 Road  | Sections                     | 11           | 7     | Simal ( <i>Bombax ceiba</i> ), Mango ( <i>Mangifera indica</i> ), Sisso ( <i>Dalbergia sisso</i> ) |  |  |  |
| То       | tal                          | 170          | 56    |  |  |  |  |

Source: Field Study, 2023

111. **Integrated Biodiversity Assessment Tool (IBAT).** As per IBAT screening, there is one key biodiversity area (KBA) within 1 km of project area, and within 50 km, there is one protected area and eight KBAs, details of which are provided in the table below. Farmland within Lumbini area is a KBA.

| Area name                                 | Distance | IBA   |       |       |     |
|---|----------|-------|-------|-------|-----|
| Dang Deukhuri foothill forests            | and      | west  | Rapti | E0.km | Vaa |
| wetlands                                  |          |       |       | 50 km | Yes |
| Chitwan National Park                     |          |       |       | 50 km | Yes |
| Farmland in Lumbini area                  |          |       |       | 1 km  | Yes |
| Gainda Tal                                |          |       |       | 50 km | No  |
| Jagdishpur Reservoir                      |          |       |       | 50 km | Yes |
| Nawalparasi forests                       |          |       |       | 50 km | Yes |
| Rampur Valley                             |          |       |       | 50 km | Yes |
| Shivapur Forest                           |          | 50 km | No    |       |     |
| Sohagibarwa Wildlife Sanctuary            | 50 km    | Yes   |       |       |     |
| Valmaiki Tiger Reserve and Saraiyaman Lak |          | 50 km | Yes   |       |     |

#### **Table 24: Key Biodiversity Areas**

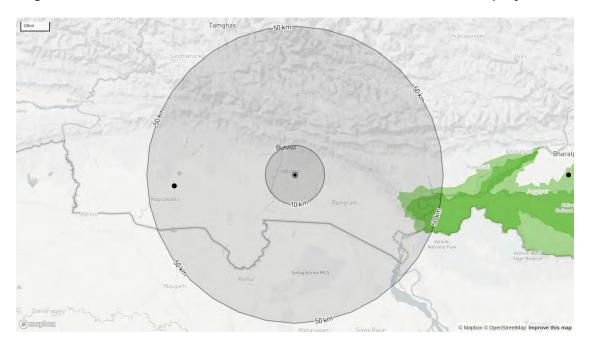
Source: IBAT PS6 & ESS6 Report, 2023

| Distan<br>ce | IUCN         | Status                                   | Designation   |
|--------------|--------------|--|---|
|              |              |  | Designation   |
|              |              | Designat                                 |   |
| 50 km        | II           | ed                                       | National Park   |
|              |              | Designat                                 |   |
| 50 km        | VI           | ed                                       | National Park-Buffer Zone   |
|              | Not          |  |   |
| 50 km        | Applicable   | Inscribed                                | World Heritage Site (natural or mixed)  |
|              | Not          | Designat                                 | Ramsar Site, wetland of International   |
| 50 km        | Reported     | ed                                       | Importance  |
| 5            | 0 km<br>0 km | 0 km VI<br>Not<br>0 km Applicable<br>Not | i0 km     II     ed       i0 km     VI     ed       i0 km     VI     ed       i0 km     Not     inscribed       i0 km     Applicable     Inscribed       Not     Designat |

| Table 25: Details | of Protected | Areas |
|-------------------|--------------|-------|
|-------------------|--------------|-------|

Source: IBAT PS6 & ESS6 Report, 2023

# Figure 34: Chitwan National Park within the 50-km radius of the Subproject site



112. **Species with potential to occur**. The following Species are potential to occur in the project area.

| Area Taxonomic group | Total assessed species | Total (CR, EN<br>& VU) | C<br>R | E<br>N | V<br>U | N<br>T | L<br>C  | D<br>D |
|----------------------|------------------------|------------------------|--------|--------|--------|--------|---------|--------|
| REPTILIA             | 80                     | 16                     | 4      | 7      | 5      | 6      | 58      | 0      |
| AVES                 | 608                    | 29                     | 9      | 6      | 1<br>4 | 2<br>7 | 55<br>2 | 0      |
| MAMMALIA             | 113                    | 23                     | 1      | 9      | 1<br>3 | 1<br>0 | 75      | 5      |
| ACTINOPTERYGII       | 76                     | 4                      | 0      | 1      | 3      | 6      | 61      | 5      |
| GASTROPODA           | 54                     | 1                      | 0      | 0      | 1      | 0      | 44      | 9      |
| AMPHIBIA             | 28                     | 0                      | 0      | 0      | 0      | 0      | 27      | 1      |
| INSECTA              | 107                    | 0                      | 0      | 0      | 0      | 0      | 10<br>3 | 4      |
| MALACOSTRACA         | 17                     | 0                      | 0      | 0      | 0      | 0      | 15      | 2      |

## Table 26: Species with Potential to Occur

| Area Taxonomic group | Total assessed<br>species | Total (CR, EN<br>& VU) | C<br>R | E<br>N | V<br>U | N<br>T | L<br>C | D<br>D |
|----------------------|---------------------------|------------------------|--------|--------|--------|--------|--------|--------|
| BIVALVIA             | 41                        | 0                      | 0      | 0      | 0      | 0      | 36     | 5      |
| POLYPODIOPSIDA       | 4                         | 0                      | 0      | 0      | 0      | 0      | 4      | 0      |
| MAGNOLIOPSIDA        | 56                        | 1                      | 1      | 0      | 0      | 0      | 53     | 2      |
| LILIOPSIDA           | 60                        | 4                      | 0      | 1      | 3      | 0      | 54     | 2      |
| AGARICOMYCETES       | 2                         | 1                      | 0      | 0      | 1      | 0      | 1      | 0      |
| ARACHNIDA            | 3                         | 0                      | 0      | 0      | 0      | 0      | 3      | 0      |
| LECANOROMYCETES      | 1                         | 0                      | 0      | 0      | 0      | 0      | 1      | 0      |

Source: IBAT PS6 & ESS6 Report, 2023

Lumbini Crane Sanctuary and surrounding Farmlands IBA. The farmlands around 113. Lumbini cover a large rural area where agriculture is the main land use (68%) followed by forests which covers 21.6% of the area. The forest, scrubs, wetlands and grasslands surrounding Lumbini are especially important refuge for wildlife. This area has been best known population of the globally threatened Sarus Crane (Grus Antigone, IUCN red list – vulnerable, VU) in Nepal and is the only known site in the country where the species breed regularly. An area covering 256 acres (about 100 hectare, Figure 36) within the Lumbini Master Plan area (Figure 38) is declared as a Sarus Crane and bird sanctuary. Lumbini Crane Sanctuary and surrounding farmlands has been declared as an Important Bird and Biodiversity Area (IBA) by Birdlife International, Presently, Lumbini Crane Sanctuary serves as an important habitat for resident and migratory birds. In a survey conducted in 2012, globally threatened birds were recorded at the Lumbini IBA which include White-rumped Vulture, Indian Spotted Eagle and Lesser Adjutant that breed and are all seen regularly. The mixed farmland, crops and livestock), forests, grassland, rivers and wetlands found in Lumbini IBA support a rich and diverse assemblage of birds including globally threatened birds. These birds are very dependent on these habitats and therefore vulnerable to any changes or loss. All the project components are located within the urban and developing areas, and none are located close to Lumbini Crane Sanctuary.




Figure 35: Lumbini Crane Sanctuary with in Lumbini Master Plan Area

#### D. Socio-economic and Cultural Environment

114. **Land Use.** The proposed roads project area consists of settlements and agricultural lands. The roads pass through different land use like commercial, residential, agriculture and open /barren land. Marshes and barren land are also present along the road alignment and some areas experience water logging conditions.

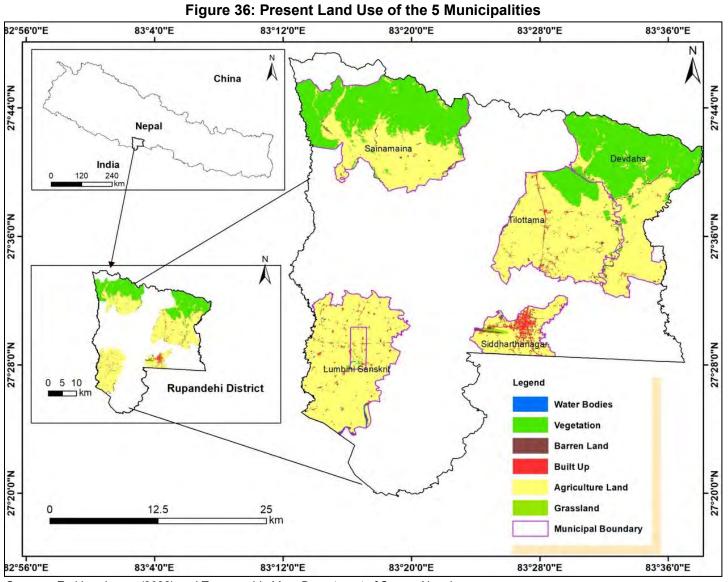
115. There are some private trees along the road alignment at some places. Pathardanda-Tinau Road consists of different land use like commercial, residential, agriculture and open /barren land. The proposed cold storage area is located in the farmlands area presently not cultivated. Similarly, most of the area of the Devdaha road sections, Sainamaina Ring Road 1 and 2 mostly consists of cultivated land. Additionally, the project area also consists of scattered settlements, barren land and community forest.

116. The current land use has been broadly categorized as built-up area, agricultural area, vegetation cover, grassland, barren land and water bodies. Out of total area cover by 5 project municipalities, 64.73% of the land is cultivable one whereas 31.47% of land is cover by vegetation, 2.20% of land is built up, 0.97% is barren, 0.44% is grassland and 0.20% is cover by water bodies including river, lakes and marsh land. The detail of land use and land cover is shown in following figure and the Table 27 and Figure 36.

| Land Use Type     | Area (sq. km) | Percentage |  |  |  |  |
|-------------------|---------------|------------|--|--|--|--|
| Water Bodies      | 1.14          | 0.20       |  |  |  |  |
| Vegetation        | 182.64        | 31.47      |  |  |  |  |
| Barren Land       | 5.61          | 0.97       |  |  |  |  |
| Built Up Area     | 12.79         | 2.20       |  |  |  |  |
| Agricultural Land | 375.71        | 64.73      |  |  |  |  |
| Grassland         | 2.55          | 0.44       |  |  |  |  |

#### Table 27: Present Land Use in Project Area

Sources: Esri Landcover (2022) and Topographic Map, Department of Survey Nepal



Sources: Esri Landcover (2022) and Topographic Map, Department of Survey Nepal

117. The general demographic information of the affected local level profile is presented below under different sub-headings.

118. **Demography**. As per the National Population and Housing Census 2021, Rupandehi District has a population of 1,121,957. Of the total population, 550, 478 are male, and 571,479 are female. The population of project affected Municipality is 462148 where 222413 are male and 239735 are female. the average population density of the project affected local level is 908.4 persons per square km. There are 388,317 Hindu, 43,012 Muslim, 23,513 Buddhists, 3,907 Christians and 3,399 with other religions in the project affected local bodies. The population density of the project municipalities is 908.4 where Sidhharthanagar has the highest population density i.e., 100.17 persons square kilometres.

119. **Caste and Ethnicity**. Rupandehi district has a multi-ethnic composition of different casts with Brahmin hills, Magar, Tharu, Kshetri, Musalman, and Yadav as the dominant ethnic groups. As per the National Population and Housing Census, 2021 of Nepal, the distribution of this ethnic composition is led by Brahmin hills (16.84%), followed by Magar (10.86%), Tharu (8.24%), Kshetri (7.85%), Musalman (7.69%), Yadav (6.73%) and remaining 8.53 % in other groups. In project affected Municipality, it's also the Brahmin hills (21%), followed by Magar (13.15%), Musalman (9.86%), Kshetri (8.25%), Tharu (8.04%), Yadav (4.49%), Gurung (2.53%), Bishwokarma (3.95%), Gurung (2.53%), Chamar/Harijan/Ram (2.36%) and remaining 12.78 % in other groups.

|      |                        | Municipality |                |               |                     |                           |             |
|------|------------------------|--------------|----------------|---------------|---------------------|---------------------------|-------------|
| S.N. | Caste/Ethnicity        | Devda<br>ha  | Sainamai<br>na | Tilotta<br>ma | Siddharthana<br>gar | Lumbini<br>Sanskrit<br>ik | Overa<br>II |
| 1    | Kshetri                | 7.94         | 12.28          | 11.99         | 8.33                | 0.68                      | 8.25        |
| 2    | Brahman - Hill         | 22.05        | 34.08          | 34.79         | 13.69               | 0.40                      | 21.00       |
| 3    | Magar                  | 24.06        | 17.56          | 17.00         | 7.02                | 0.11                      | 13.15       |
| 4    | Tharu                  | 8.71         | 14.71          | 13.57         | 1.98                | 1.22                      | 8.04        |
| 5    | Newa:(Newar)           | 1.85         | 1.51           | 2.04          | 3.16                | 0.09                      | 1.73        |
| 6    | Bishwokarma            | 7.18         | 7.51           | 2.71          | 2.21                | 0.15                      | 3.95        |
| 7    | Pariyar                | 2.61         | 2.97           | 1.78          | 0.5                 | 0.07                      | 1.59        |
| 8    | Thakuri                | 0.85         | 1.34           | 1.06          | 1.24                | 0.10                      | 0.92        |
| 9    | Mijar                  | 1.64         | 1.80           | 1.10          | 0.34                | 0.02                      | 0.98        |
| 10   | Yadav                  | 1.52         | 0.37           | 1.51          | 5.73                | 13.33                     | 4.49        |
| 11   | Gurung                 | 4.56         | 0.62           | 3.36          | 4.04                | 0.06                      | 2.53        |
| 12   | Musalman               | 1.63         | 0.20           | 0.59          | 13.18               | 33.71                     | 9.86        |
| 13   | Teli                   | 0.28         | 0              | 0.37          | 3.22                | 2.78                      | 1.33        |
| 14   | Chamar/Harijan/Ra<br>m | 1.64         | 0.18           | 0.54          | 3.23                | 6.22                      | 2.36        |
| 15   | Kurmi                  | 0.43         | 0.06           | 0.16          | 2.05                | 3.45                      | 1.23        |
| 16   | Mallaha                | 1.52         | 0.97           | 0.30          | 2.55                | 2.71                      | 1.61        |
| 17   | Brahman - Tarai        | 0.62         | 0.41           | 0.74          | 3.79                | 2.93                      | 1.70        |
| 18   | Lodh                   | 0.22         | 0.12           | 0             | 0                   | 8.12                      | 1.69        |
| 19   | Others                 | 10.68        | 3.30           | 6.38          | 23.74               | 23.85                     | 13.59       |

Table 28: Population Distribution in the Project Affected Municipality (Caste/ Ethnicity)

Source: National Population and Housing Census, 2021

120. Literacy rate and educational institutions. The average literacy of the project municipalities is at 83.86% with male literacy rate at 89.42%, and female literacy rate at 76.48%. Noted educational institutions include the Lumbini Technical Institute (1989), Tilottama Campus (2095), Butwal Public School (2008), St. Joseph College (1978), Devdaha Adarsha Multiple College (2008), Devdaha Buddha English Boarding (2001), Green Plant English Boarding Secondary School (1990), Sagarmatha College (2007), Sungava Public School (2012), Pashupati Secondary School (1961), Samata Shikha Niketan (2010), Sanskrit Vidyashram Bhairahawa, Brishaspati College (1999), Lumbini Buddhist University (2004), Lumbini Cultural Academy and Khudabhagar Secondary School (1956).

121. **Main sources of income**. The main occupations of the people in project Municipality include Skiled Agriculture, Forestry and Fishery Workers (35.48%), Elementary Workers (29.87%), Managers (8.28%), Craft and related trades workers (6.81), service and sales workers (6.53%), Plant and machine operators and assemblers (4.35%) Professionals (4.25%), technical and associate professional (2.45%), Office assistance (1.07%) and armed forces (0.21%) (Nepal Housing and Population Census, 2021).

122. **Access to electricity**. All the wards of the project affected municipalities have electrification network. Where, 98.86% of the households used electricity for lighting purposed and 13.45% of the household used electricity for the cooking purposes.

123. **Sources of drinking water**. Sources of water in the project affected municipalities include Tap/piped water (within premises) (48.76%), Tap/piped water (outside premises) (14.57%), Tube well/handpump (34.71%), spout water (1.03%) and other (0.93%).

124. **Sanitation**. About 67.20% of the household in the project municipalities use flush toilets with septic tank to dispose wastewater. Similarly, 27.20% of the households used Pit toilet, 3.11% household used flush toilet (Public sewerage), 0.44% of the household used public toilet whereas 2.05% household still without toilet facilities. Siddharthanagar and Tilottama Municipality also consist of a wastewater network that collects and treats sewage from households, businesses, and industries in the area. Households use on-site sanitation facilities like septic tanks, and discharge septic tank outflow and sullage into existing drains and open plots/areas in the Rupandehi. Except during rains, drains mostly carry wastewater from town area.

125. **Solid Waste Management**. Door to door collection system is practiced in project municipalities. There are tractors for the collection of waste with helpers and driver in each vehicle. Segregation at source is not in practice. Waste is collected daily in the urban areas (main road areas) while in the rest of the settlements; waste is collected once in a week. However, in rural areas the generated organic waste is managed within the household, they are either used for animal fed or composted in a pit. Hospital wastes are managed by the hospital themselves while the rest of the waste from supermarkets, health posts, commercial areas, hotels are collected by the municipalities. The waste collected by the municipalities is disposed at the dumping site, such as; for Sidhharthanagar Municipality, it is disposed in Paklihawa. The solid waste disposed are not managed or treated in the site but once a year, it is compacted followed by layer of soil. The dumping site is the temporary dumping site.

126. **Health centers**. The project affected district consists of several hospitals, including Lumbini Zonal Hospital, Siddhartha Children and Women's Hospital, Butwal Hospital, and Siddhartha Ayurveda Hospital. In addition to these hospitals, there is a Nursing Home called Lumbini Nursing Home, along with 21 policlinics, creating a network of healthcare facilities. Collectively, these establishments provide a total of 460 beds for patients. Currently, the sewage disposal system in the area relies on on-site sanitation, employing septic tanks and soak pits.

However, this system has limitations. At the ward sub-health post, the prevalent illnesses reported are gastroenteritis and diarrhea, which can be attributed to factors such as inadequate water quality, the absence of proper surface drainage systems, and insufficient management of solid waste.

127. **Physical Cultural Resources**. The WUC Project incorporates the five major towns of the Rupandehi district. Rupandehi is named after Rupadevi, King Suddhodana's queen. The birthplace of Buddha, Lumbini, is located in the Rupandehi district. Rupandehi district also has Devdaha, the birthplace of Mayadevi (the Buddha's mother). In project towns there are other monuments where the people from different other district and country come to visit and worshipping the monuments. The list of monuments found in the Rupandehi district are listed in Table 29 and Figure 37. None of the components are located in the protected areas.

| S<br>N | Name               | Location and<br>Coordinates  | Monument Recognition /<br>Project Components<br>Distance  | Image |
|--------|--------------------|--|---|-------|
| 1      | Lumbini            | Lumbini<br>Sanskritik<br>Municipality;<br>Latitude-<br>27.46964,<br>Longitude-<br>83.27584 | UNESCO Heritage Site /<br>Project components are not<br>located in the site. A road<br>proposed for improvement<br>ends at the boundary, while<br>proposed municipal building<br>and bus termina are located<br>600 m and 900 m away from<br>Lumbini master plan area<br>boundary respectively. The<br>Lumbini WHS is about 350<br>m inside the boundary of<br>master plan area |       |
| 2      | Kanyamai<br>Temple | Devdaha<br>Municipality;<br>Latitude-<br>27.64264,<br>Longitude-<br>83.57862               | National Archaeological<br>Importance / one project<br>component in Devdaha<br>(Banchauki Mayadevi -<br>Mildanda Buddha Circuit<br>Road) is 900m distance<br>from the temple location.  |       |
| 3      | Bhawanipur         | Devdaha<br>Municipality;<br>Latitude-<br>27.62396,<br>Longitude-<br>83.56631               | National Archaeological<br>Importance/ one project<br>component in Devdaha<br>(Bhaluhipul Medical<br>College-Bhatatol -Mukhiya<br>Tol- Piparahiya Singha-<br>Municipality Road) is 930m<br>distance from the temple<br>location.  |       |

 Table 29: List of Monuments around the Project Area within Rupandehi District

| S<br>N | Name                         | Location and<br>Coordinates   | Monument Recognition /<br>Project Components<br>Distance  | Image |
|--------|------------------------------|---|---|-------|
| 4      | Bhavani<br>Temple<br>premise | Sainamaina<br>Municipality<br>Latitude-<br>27.69820,<br>Longitude-<br>83.33885            | Religious with Cultural<br>Importance/ one project<br>component in Saina Maina<br>(Ring Road 2) is 6 km<br>distance from the temple<br>location.  |       |
| 5      | Bhimsen<br>Temple            | Butwal Sub-<br>metropolitan<br>City<br>Latitude-<br>27.705551,<br>Longitude-<br>83.459131 | Religious with Cultural<br>Importance/ one project<br>component of Tilottama<br>(Driver Toll – Shivapur)<br>Road) is 6.5 km distance<br>from the temple location.                       |       |
| 6      | Narayan<br>Mandir            | Maya Devi<br>Rural<br>Municipality<br>Latitude-<br>27.52313,<br>Longitude-<br>83.44502    | Religious with Cultural<br>Importance/ one project<br>component in<br>Siddharthnagar (Sugar Mill<br>Link Road) is 980m<br>distance from the temple<br>location.                         |       |
| 7      | Bairimai                     | Devdaha<br>Municipality<br>Latitude-<br>27.64141,<br>Longitude-<br>83.57593               | National Archaeological<br>Importance / one project<br>component in Devdaha<br>(Banchauki Mayadevi -<br>Mildanda Buddha Circuit<br>Road) is 850 m distance<br>from the temple location. |       |

| S<br>N | Name                                   | Location and<br>Coordinates   | Monument Recognition /<br>Project Components<br>Distance   | Image |
|--------|--|---|--|-------|
| 8      | Jitgadi Fort -<br>National<br>Heritage | Butwal Sub-<br>metropolitan<br>City<br>Latitude-<br>27.70337,<br>Longitude-<br>83.45937 | National Heritage / one<br>project component in<br>Tilottama (Driver Toll –<br>Shivapur Road) is 6.3 km<br>distance from the temple<br>location. |       |

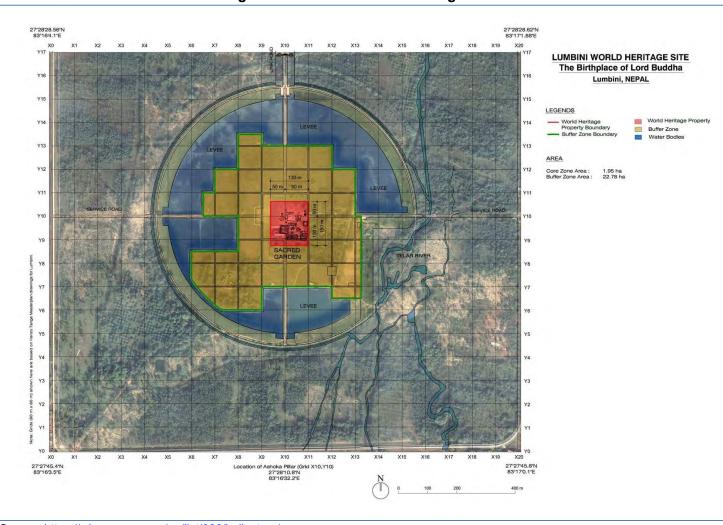
Source: <u>https://en.wikipedia.org/wiki/Department</u> of Archaeology (Nepal)

128. Lumbini which is considered to be one of the most important UNESCO World Heritage sites in Asia, is the birthplace of the Buddha lies within the Lumbini Province. Devdaha, which is nearby the project area, was the capital of the ancient Koliya kingdom, is situated in the Devdaha Municipality of Rupandehi. It is positioned approximately 35 km northeast of Lumbini, the birthplace of Gautama Buddha. Devdaha holds significant historical and religious significance as a revered Buddha shrine. The name of Lord Gautama Buddha's mother, Mawli, is derived from Devdaha, which served as the capital of the Koliya state. The site is now being developed as a Buddhist pilgrimage center, where the archaeological remains associated with the birth of the Lord Buddha form a central feature.

129. **Lumbini World Heritage Site.** Siddhartha Gautama, the Lord Buddha, was born in 623 B.C. in the famous gardens of Lumbini, which soon became a place of pilgrimage. Among the pilgrims was the Indian emperor Ashoka, who erected one of his commemorative pillars there. The site is now being developed as a Buddhist pilgrimage centre, where the archaeological remains associated with the birth of the Lord Buddha form a central feature. This is a World Heritage Site since 1997(Figure 30). Situated in Rupandehi district of Western Nepal, it represents an outstanding universal value in terms of religious importance, culture, spirituality and archaeology<sup>9</sup>.

130. **Lumbini Master Plan**. Buddhist literature describes Lumbini, the birthplace of the Buddha as a Pradimoksha vana, a place blessed with blooming Sal trees and bees of five colors humming among the masses of beautiful flowers. Under the aegis of United Nations, a Master Plan was conceptualized by famed architect Kenzo Tange and approved in 1978. This master Plan covers an area of 5×5 miles with the central square mile being the Sacred Garden within which now lies the UNESCO World Heritage Site. Of the Master Plan, the 1×3 mile area includes the following three zones: (i) the sacred garden zone, (ii) the monastic zone, and (iii) the new Lumbini village zone (Figure 31) . the sacred garden zone includes the World Heritage property, Maya Devi temple, the Asokan Pillar, various stupas, chaityas and old remains of the garden and its trees. The monastic zone includes monasteries and stupas. The Lumbini village zone is allocated for physical facilities like hotels, pilgrims' inns, and other facilities and amenities, a museum, an international Buddhist research center, etc. (www.servelumbini.org)

<sup>&</sup>lt;sup>9</sup> https://www.unesco.org/en/articles/lumbini-living-world-heritage-site



# Figure 37: Lumbini World Heritage Site

Source: https://whc.unesco.org/en/list/666/indicators/

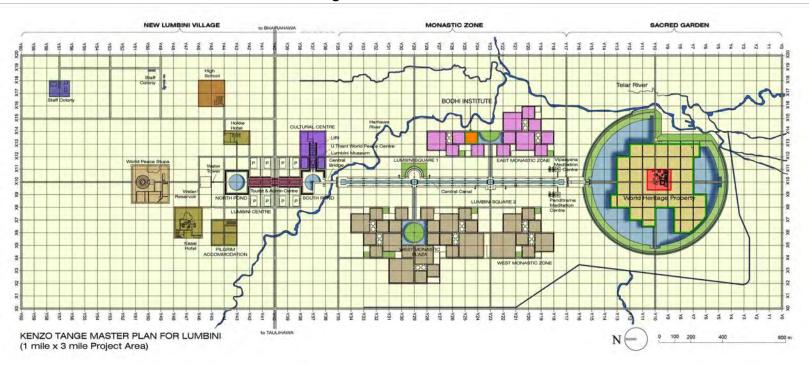


Figure 38: Lumbini Master Plan

Source: http://servelumbini.org/the-masterplan/

131. The project components of the Lumbini Sanskritik mainly the proposed roads, bus terminal and municipal building (Figure 40). The nearest project component is the Mahilwar Chowk-Bus Terminal Road that ends at Vishnupura road which border the Lumbini Master Plan area. The distance of the proposed Municipal building is 600m and Bus terminal is 900m distance from the Lumbni master plan area. Lumbini World Heritage Site is about 350 m inside the boundary of Lumbini master plan area.

# E. Site Environmental Features

132. The Site Environmental Features of each of the project components implemented in the each of the five municipalities are provided in Tables 30 to 34 following the Figures 39 and 40.

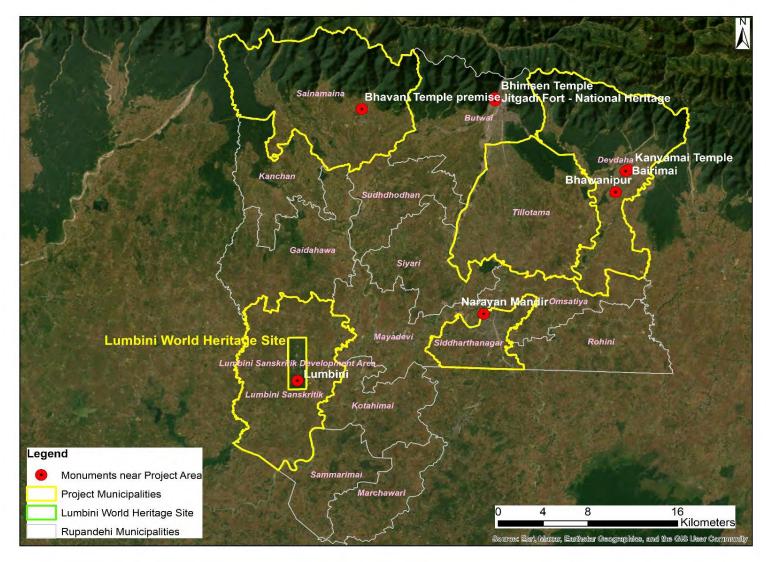


Figure 39: Monuments around the Project Area within Rupandehi District

Source: Google Earth and <u>https://en.wikipedia.org/wiki/Department</u> of Archaeology (Nepal)

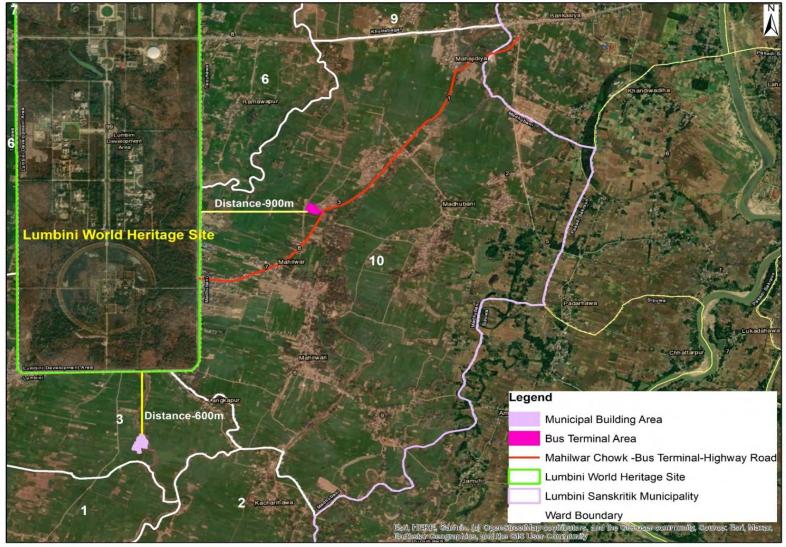


Figure 40: Subproject components nearby the Lumbini World Heritage Site

Source: Google Earth and Department of Survey-Nepal, 2023

| Subproject, Location and Environment Features   | Site Photographs            |  |
|---|-----------------------------|--|
| Devdaha   |                             |  |
| <ol> <li>Bhaluhipul Medical College-Bhatatol-<br/>Mukhiya Tol- Piparahiya Singha-Municipality<br/>Road (7.47 Km): The Bhaluhipul Medical<br/>College – Bhatatol - Mukhiya Tol - Piparahiya<br/>Singha - Municipality Road is significant<br/>transportation route located in Devdaha<br/>Municipality. This road is the easy access to<br/>reach the medical college and an alternative<br/>route to reach Devdaha Municipality office. The<br/>road serves as a vital link connecting East- West<br/>Highway and serves communities within the<br/>region. The main motive of proposing this road<br/>is to make a connecting road to Devdaha</li> </ol> |                             |  |
| Medical College. The road widening activities<br>will impact with loss of few trees like Sal ( <i>Shorea</i><br><i>robusta</i> ), Mango ( <i>Mangifera indica</i> ), and Kadam<br>( <i>Neolamarckia cadamba</i> ). Thus, Compensatory<br>afforestation should be implemented, in such<br>cases.   | <caption><image/></caption> | Another section of the Existing Road at Ch.4+050 |

## Table 30: Site Environmental Features of the Road Projects Proposed in Devdaha Municipality

| Subproject, Location and Environment Features  | Site Photographs  |  |
|--|---|--|
| Devdaha  |   |  |
| Devdaha 2. Banchauki Mayadevi - Mildanda Buddha Circuit Road (4.96 Km): The Road is one of the important roads, which connects the Buddha Circuit route in Devdaha Municipality of Nepal. The road directly connects to the East- west highway and passes through Buddha Circuit serves as a vital link connecting several important areas and communities within the religion. The road starts from SheetaInagar adjoining East-West Highway and ends at Devdaha marga, which directly connects to the Buddha Circuit. The RoW of this road is 12m. The proposed road passes through Ward no 3, Ward no 7 & Ward no 8. The existing road stretched passes through Srijana Community Forest and forest area under Lumbini Buddhist University. Most of the road stretches passes through the settlement and agriculture land area. The road widening activities will impact with loss of few trees like Sal (Shorea robusta), Asna (Terminalia elliptica), Dumri (Ficus racemosa), Mango (Mangifera indica), Neem (Azadirachta indica) and Bakaino (Melia azedarach). Thus, Compensatory afforestation should be | A Section of the exsiting road at Ch. 0+200<br>Road section near Mayadevi Park at Ch. 1+700 |  |

Sal tree at Ch.2+350 to be cut down

-

Road section along the agriculture field at Ch.4+800

| Subproject, Location and Environment Features  | Site Photographs  |  |
|--|---|--|
| Devdaha  |   |  |
| 3. Ward 8-Haatbazar-Mayadevi-Banaha-<br>Tilottama 12-Judapani Road (3.75 Km): The<br>Ward 8-Haatbazar-Mayadevi-Banaha-Tilottama<br>12-Judapani Road is the route located in<br>Devdaha area of Nepal. The road starts from<br>Maya Devi Park under Lumbini Buddhist<br>University area and ends at Rohini River, which<br>is the boundary of Devdaha Municipality and<br>Tilottama Municipality. The starting point is also<br>the proposed Infrastructure Development<br>construction site of Lumbini Buddhist University.<br>The road serves as a vital link connecting<br>Haatbazar (Local Market) of that area and<br>connecting access road of Devdaha and<br>Tilottama Municipality. The RoW of this road is |   |  |
| 12m. The proposed road passes through Ward<br>no 3 and Ward no 8. The existing road is passing<br>through the forest area under the jurisdiction of<br>the Lumbini Buddhist University (Previously<br>Buddha Mawali CF). Few trees like Sal ( <i>Shorea</i><br><i>robusta</i> ), Asna ( <i>Terminalia elliptica</i> ) and Peepal<br>( <i>Ficus religiosa</i> ) will be cut-down and the<br>compensatory afforestation will be performed in<br>the community forest areas.  | Startof Road Section at Mayadevi Park Ch.0+000       Asna tree on right side will be saved at Ch. 0+370         Asna tree on right side will be saved at Ch. 0+370       Image: Character of the saved at Ch. 0+370 |  |

Another section of the Existing Road at Ch.1+150

Peepal tree on right side at Ch.3+380 will be cut

| Subproject, Location and<br>Environment Features  | Site Photographs   |  |
|---|--|--|
| Lumbini Sanskrithik   |  |  |
| 1. Mahilawar Chowk to New<br>Bus Terminal: The road starts<br>Mahilawar Chowk (near the existing<br>Old Municipal Building) and ends at<br>the proposed New Bus Terminal. The<br>road is 1,560 m length. The existing<br>road width varies from 7.5m with<br>blacktopped road at urban sections.<br>Upto the New Bus Terminal the road<br>passes through urban sections. The<br>proposed carriage way is 7.5m with<br>the ROW maintained at 11m in the<br>urban sections and designed to meet<br>the local conditions at the other<br>sections. Initially, at the Mahilawar<br>Chowk point, the road sections are in<br>commercial areas while later the<br>sections go across residential areas.<br>The road sections are in medium- | Existing Road Section View from the Mahilawar Chowk where Commercial establishments and existing Municipalitiy Office is located | Another Road section where trees and utilities may be impacted |
| dense traffic areas. There are certain<br>trees that would be impacted and if the<br>road alignments / sections cannot be<br>altered to protect the trees, the same<br>needs to be cut and compensatory<br>afforestation should be implemented,<br>in such cases.   |  |  |

\_ \_ . . . . ... .. .. .... - -

Another section of the Existing Road along the residential areas

Another section of the road (near the bus terminal) that pass through rural setting

| Subproject, Location and<br>Environment Features   | Site Photographs                            |   |
|--|---|---|
| Lumbini Sanskrithik  |   |   |
| 2. New Bus Terminal to<br>Highway: The road starts from the New<br>Bus Terminal and terminates at<br>Mahajidiya Chowk. The total length of<br>the road is 2.46kms. The road passes<br>through sparsely populated areas<br>Presently, majority of the surrounding<br>areas are agricultural in nature.<br>However, the areas are increasingly<br>getting urbanized and is indicated by the<br>residential plots being marked on the<br>agricultural fields. The existing road<br>section is graveled and certain sections<br>near the urban areas are blacktopped.<br>The current clear road width is 9 m. The<br>proposed carriage way is 7.5m and the<br>ROW maintained at 11.5m. There are a | A section of the road near the Bus Terminal | A Sissoo Tree at the edge of the ROW that may be impacted |
| few trees including Sissoo and Mango<br>Trees that may be impacted. Also, there<br>is a sacred Peepal tree that would need<br>to be protected.   |   |   |

Another Section the Existing Road

Another road section passing through agricultural fields, a Mango tree within the TOW and an educational institution at the far end

| Subproject, Location and<br>Environment Features   | Site Photographs  |  |
|--|---|--|
| Lumbini Sanskrithik  |   |  |
|  | A sacred Peepal Tree beside the ROW that would need to be protected | A view of the existing road section from the End-Point           |
| 3. Access Road from Highway<br>to New Municipal Building: Only the<br>Formation of the existing road has been<br>built. The existing road shall be<br>upgraded into a carriage way of 7.5m<br>and the ROW maintained at 11.5m.<br>There are a few utilities (electric poles)<br>crossing the road that would need to be<br>shifted. Agricultural fields are located<br>along the road. |   | Another close up view of the Access Road from the Highway to the |

One view of the existing condition of the Access Road from the Highway to the proposed New Municipal Building

Another close up view of the Access Road from the Highway to the proposed New Municipal Building

| Subproject, Location and<br>Environment Features   | Site Photographs  |  |  |
|--|---|--|--|
| Lumbini Sanskrithik  |   |  |  |
| 4. <b>New Bus Terminal -</b> The Bus<br>Terminal is located in Ward-10<br>Madhubani of the Lumbini Sanskritik<br>Municipality. Geographically the<br>proposed location is situated at<br>27°40'45.1164" North and longitudes<br>83°30'25.272". It lies at a distance of 2.5<br>km from Jhulanipur, the nearest place<br>on the Siddhartha Highway. The site<br>size of the proposed Bus Terminal is<br>11,775m <sup>2</sup> . The site is selected based or<br>the availability of government land.<br>Surrounding area being developed as | Board indicating the site to have been selected for the Bus Terminal and the Access Road from the Mahilawar Chowk | Image: wide of the set of th |  |

the availability of government land. Surrounding area being developed as residential area, converted from the existing agricultural use. The access road is on the higher elevation compared to the site and surrounding area. A drainage channel is passing through the site in the southern site. This has no defined banks, and as per the local information, it flows only during rains. It also acts as bypass channel during heavy canal flow (during heavy rains) to discharge into River Koiliwaha in the downstream. A proper drainage system is needed for the facility and surroundings.



Closeuup view of the drainage channel located at the periphery of the site and the residential plots being marked on the agricultural field indicating increasing urbanization



A closeup view of the barrage gates that open into the natural drainage channel located at the periphery of the site

| Subproject, Location and<br>Environment Features   | Site Photo                                     | ographs  |
|--|--|----------|
| Lumbini Sanskrithik  |  |          |
| The drainage channel needs to be well<br>defined with proper banks, and<br>adequate capacity provided to smoothly<br>convey water from upstream to<br>downstream without leading to water<br>logging or flooding. This will be ensured<br>in the design. Existing culvert position<br>will not be changed so that flow<br>downstream is uninterrupted. |  | <image/> |
|  | Figation canal on the western side of the site |          |

| Subproject, Location and<br>Environment Features   | Site Photographs   |   |
|--|--|---|
| Lumbini Sanskrithik  |  |   |
| 5. New Municipality Office<br>Building - The Lumbini Sanskritik<br>Municipality has proposed the<br>construction of the Municipal building in<br>ward no. 3 and is 600m distance at<br>southern side from the Lumbini World<br>Heritage Site. The proposed building<br>area is 14,762 sq.m. This site is located<br>near river Telar that flows on the eastern<br>side of the proposed site. There are few<br>trees on the site. | Fe site for the Proposed New Municipality Office Building with a<br>lone tree at the site that may be impacted | Another view of the site for the proposed New Municipality Office<br>Building wth a river at the periphery of the site (near the tree in the photo above) |

| Table 32. Sile   | Environmental Features of the Road Projects Proposed in Saina Maina Municipality |  |
|--|--|--|
| Subproject, Location and<br>Environment Features   | Site Photograph  | ns   |
| Saina Maina  |  |  |
| 1. Saina Maina Ring Road 1 –<br>Panbari to Saljhandi Section: The<br>road starts from Panbari lake near<br>Kanchan River bridge and ends at Pahili<br>Khola bridge, Saljhandi near Bankatti of<br>ward number 10 in Saina Maina<br>Municipality. The road is 9,473 m in<br>length. Both the starting and end point of<br>the road meets the East – West Highway<br>(NH -01). The existing road width varies<br>from 10 m to 12 m with blacktopped road<br>at urban sections and 5 – 7 m width for<br>graveled road of the alignment section.<br>The proposed carriage way is 7.5m with<br>the ROW maintained at 11m in the<br>urban sections and designed to meet<br>the local conditions at the other sections. | Existing Road Section  | A View of the Panbari lake   |
| The road passes through the Panbari<br>Lake that irrigates 300 Bighas of Land<br>which is source of livelihood for 500<br>households. Half of the road sections<br>passes through the Saljhandi<br>Community Forests where majority of<br>the trees are Sal. The rest pass through<br>urban areas and agricultural lands. The<br>road sections are in low-dense traffic<br>areas. There are certain trees that<br>would be impacted and if the road<br>alignments / sections cannot be altered<br>to protect the trees, the same needs to<br>be cut and compensatory afforestation<br>should be implemented, in such cases.  | For the section of the Existing Road   | Another section of the road passing through the Saljhandi Community Forests where tree islands have to be used to save the trees |

Table 32: Site Environmental Features of the Road Projects Proposed in Saina Maina Municipality

| Subproject, Location and<br>Environment Features | Site Photogra   | phs   |
|--|---|---|
| Saina Maina                                      |   |   |
|  | Fanyan Tree at the edge of the ROW along the road section | Another section of road within the Community Forests<br>where road alignments need to be altered to ensure<br>safety of users as well as conserve the trees |

| Subproject, Location and<br>Environment Features  | Site Photographs   |   |
|---|--|---|
| Saina Maina   |  |   |
| 2. Saina Maina Ring Road 2 –<br>Duimuhan Chowk to Thali Section:<br>The road starts from Duimuhan Chowk<br>and ends at Thali of ward number 11 of<br>Saina Maina Municipality. The total<br>length of the road is 5,261 m. The<br>existing road from Ch: 0+000 to Ch:<br>0+540, is graveled and the remaining all<br>is blacktopped except under<br>construction bridge section at Ch:<br>2+980. A new bridge is being<br>constructed at Ch: 0+420 over Kanchan<br>River and with 7.5 m width and footpath<br>1.5 m on either side. The current clear<br>road width is 30 feet (9 meters) only with<br>7 m carriage way and 2 m shoulder<br>width. The proposed carriage way is | A section of the road with culverts and utilities  | Another road section passing through agricultural fields                      |
| 7.5m and the ROW maintained at<br>11.5m. There are a few utilities (electric<br>poles) along the road that would need to<br>be shifted. There are a few local<br>streams that cross the road for which<br>there are existing culverts, as well.   | Another section of the the existing Road passing through areas that have a rural setting | Another section of the Road with a Transmission Tower that cannot be shifted. |

#### Table 33: Site Environmental Features of the Road Projects Proposed in Tilottama Municipality

| Subproject, Location and Environment Features  | Site Photo            |  |
|--|-----------------------|--|
| Tilottama  |                       |  |
| 1. Driver Tole - Shivapur Road: The road starts from Driver Tole and ends to Sukhaura Khola Bridge on another end which ultimately joins to East-West Highway. The total road length is 6.81 km. Majority of the road sections is coming up in residential areas interspersed with agricultural fields as well. The road alignment is blacktopped with few graveled roads section. The existing road width varies from 6-10m and the proposed RoW is 11.5m. There is existing canal at road sides of the alignment, dismantling of canal is not proposed. Presence of Neem, Asana and Mango Tree Species at certain locations and few are to be cut down. The majority of the roads are in medium-dense traffic areas. |                       |  |
| Hence, appropriate arrangements should be provided during the construction period to ensure  | Existing Road Section | Irrigation Canal along the Road Section                  |
| that the existing traffic movement is not impacted to a large extent.  |                       | Another section of the road with canal on the right amid |

Mango Tree at the edge of the Road

residences

| Subproject, Location and Environment Features   | Site Photo   | graphs   |
|---|--|--|
| Tilottama   |  |  |
| 2. Pathardanda-Tinau Road: This road starts from<br>Pathardanda of Ward no. 15 and ends to Tinau<br>River Bridge of ward no. 14 of Tilottama<br>Municipality connecting Siddhartha Highway to<br>Siyari Rural municipality. The majority of road<br>alignment sections is blacktopped. The road<br>alignment passes through Ward no. 15, 13 and 14<br>of the Municipality. The existing road width varies<br>is 8 m - 12 m. Presence of Neem, Asana and<br>Mango Tree Species at certain locations and few<br>are to be cut down. The road is in medium-dense<br>traffic areas. | A Section of the exsiting road   | Neem tree to be cut down at Ch.0+860                             |
|   | Existing Material Sourcing Centre that can impact Baseline Air Quality near the Tinau River Bridge | Existing Religious Structure within the ROW that may be impacted |

| Subproject, Location and Environment Features   | Site Photo  | graphs  |
|---|---|---|
| Tilottama   |   |   |
| <b>3. Cold Storage:</b> The cold storage is located in Ward-17, Gangoliya of the Tilottama municipality. Geographically the the proposed location is situated at 27°34'15.41"N, 83°30'39.23"E. It lies at a distance of 4.6k m from Kotihawa, the nearest place on the Siddhartha Highway. The project site is proposed on government land surrounded by the farmland. Slightly low lying / water logging during heavy rains. The proposed capacity of cold storage is 3000 MT and warehouse is 5000 MT. The cold storage site has an area of 35,576 m <sup>2</sup> of land. Two Simal trees and Mango tree nearby the access road, which will not be disturbed or removed. Site is barren land surrounding by agricultural lands. There are no trees within the site, and the nearest habitation is 1.5kms from the site. Site is accessible by an existing road, that connects to Siddharth Highway about 6km away. | A View of the selected site for Cold Storage Facility                   | Another view of the selected site for the Cold Storage Facility                   |
| Access road improvement is not proposed in the<br>subproject. The cold storage facility will have a<br>6m cold storage plant, a 6m peripheral road, a<br>15m road in the front, areas for unloading and<br>loading of trucks, water and sanitation facilities<br>and solid waste collection facilities. The cold<br>storage area will also house a wetland at the low-<br>lying portion of the site.  | The low-lying portion of the site where a water body / pond is proposed | Simal tree and Mango tree nearby the cold storage facility (but outside the site) |

| S  | ubproject, Location and Environment Features  | Site Photographs                   |  |
|----|---|------------------------------------|--|
|    | ddharthanagar<br>Simapath-Ranigaun-Sakuni_road (0.82 km)<br>- The Simapath-Ranigaun-Sakuni Road is<br>regarded as a significant transportation route<br>starts from Sakuni path and ends at Simapath.<br>The entire road section lies in ward no 1. The<br>ROW of this road is 8m. The existing road is<br>gravel Road up to CH 0+700 whereas from CH   |                                    | 2.4hm                                    |
|    | 0+700 to end, the road is black topped. There<br>is not any existing drain up to Ch 0+700,<br>however a new drain is being constructed at the<br>end section of this road. The drainage flow<br>direction is from Sakuni path to the end. Few<br>pole size tree of sisso needs to be cut down<br>nearby the road section.   | Existing Road Section at Ch.0+800  | Pole size tees to be cutdown at Ch.0+550 |
| 2. | Sakunipath to Danda khola Road (0.725 km)<br>- The proposed road starts from Sakuni path<br>and ends at Danda khola with minimal<br>settlement and road is also proposed to link<br>Danda Corridor. The ROW of this road is 8m.<br>The existing road is a graveled without drain<br>facilities. The majority of the proposed road<br>area sides is cultivation area and no impact to<br>the vegetations. The drainage flow direction is<br>from Sakuni Path to end. | Existing Road Section at Ch. 0+150 | End section of Road at Ch. 0+725         |

#### Table 34: Site Environmental Features of the Road Projects Proposed in Siddharthanagar Municipality

| S               | ubproject, Location and Environment Features  | Site Photo | graphs                                   |
|-----------------|---|------------|--|
| Siddharthanagar |   |            |  |
| 3.              | <b>Bimaanghat to North (0.902 km)</b> - The Road starts from Bimaanghat and ends at Lumbini road (Feeder Road). This road is located at ward No. 4. The ROW of this road is 18m. There is an existing canal crossing at the road section. There is no existing drain. There is a settlement area, but the road is clear. The road serves as a lifeline for the local population, enabling them to access essential facilities such as healthcare, education and employment opportunities. No impact |            | Canal crossing the roadsection at Ch.850 |
| 4.              | <b>Rahim Path 1(0.171 km</b> ) - The Road starts in<br>between from Amar path. The ROW of this road<br>is 7m and lies in ward no 6. The Existing<br>condition of road is poor having no drainage<br>system. The road passes through the dense<br>settlement area.   |            |  |

| s | ubproject, Location and Environment Features  | Site Photo | graphs |
|---|---|------------|--------|
| S | iddharthanagar  |            |        |
| 5 | <b>Rahim Path2 (0.168 km)</b> - The Road starts in<br>between from Amar path and lies in ward no 6.<br>The ROW of this road is 7m. The Existing<br>condition of road is poor. There is collector drain<br>of 1.5m width at right side design by RUDP and<br>small brick masonry drain at left side of the road.   |            |        |
| 6 | <b>Bhimkaali Path (</b> 0.519 km) - The Road starts<br>from Bhimkaali Path adjoining Siddhartha<br>Highway and passes through the dense<br>settlement area. The existing condition of the<br>road is poor, although there is drain at right side.<br>The drainage water flows from start to end and<br>the road. The scarifying of premix carpet is<br>required. The existing road width varies from 7 -<br>8.5m. |            |        |

| Subproject, Location and Environment Features  | Site Photos | graphs |
|--|-------------|--------|
| Siddharthanagar  |             |        |
| 7. East of Gallamandi to Durga Colony (New Colony Road) (0.580 km) - This road is a short but important transportation route connecting the east of Gallamandi to the Durga colony road. The road lies within ward 13 boundary having densely populated area. The ROW of this road is 7m. In this section there are two roads parallel at IUDP cannel line and one road is dead end. The Existing condition of road is poor, and it is earthen road. There is no existing drainage system. There is heavy Settlement area. |             |        |
| 8. Udhyog puri road (Buddha Colony) (0.710<br>Km): Udhyog Puri Road is a prominent<br>thoroughfare in Siddharthanagar, known for its<br>commercial activities and the presence of various<br>industries and businesses. The road is lined with<br>shops, offices, and factories, contributing to the<br>economic development of the area. The existing<br>road is graveled without drainage system.<br>Junction improvement is required in this road<br>section.   |             |        |

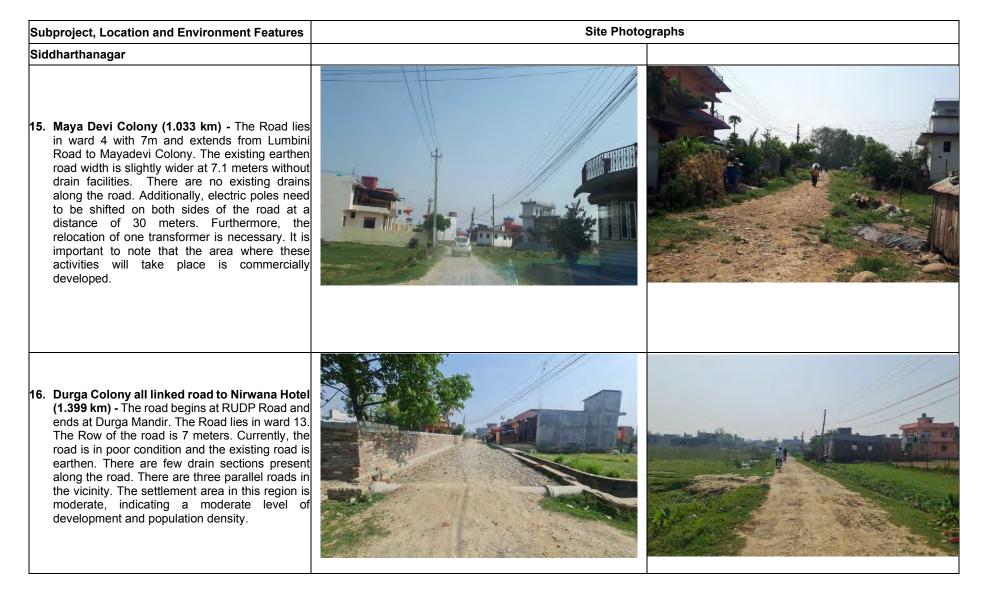
| Subproject, Location and Environment Features   | Site Photographs |
|---|------------------|
| Siddharthanagar   |                  |
| 9. Radhakrishna, Annapurna path all linked<br>roads (1 KM) - Radhakrishna and Annapurna<br>Path are connected roads located in<br>Siddharthanagar Municipality ward no. 1. They<br>form part of a network of roads in the area, linking<br>various neighborhoods and establishments. The<br>combined length of the linked roads is 1 km. The<br>road starts from Siddhartha Highway near by<br>Nepal-India boarder (boarder 300m distance)<br>and ends at RUDP road. The ROW of this road<br>is 7m. The existing road is an earthen road.   |                  |
| 10. Benipur East South Boarder Road (0.892 km)<br>- Benipur East South Boarder Road is 0.892<br>kilometers in length and serves as an important<br>route in the area. The road lies in ward 1 of<br>Siddharthanagar municipality and half of the road<br>section pass through Rohini Rural Municipality.<br>The road starts from Benipur and ends at Nepal<br>India Border. The ROW of this road is 8m. The<br>road passes through cultivation area. The<br>existing condition of road is poor, and it is earthen<br>road. There is no drainage system. There is very<br>low settlement area. |                  |

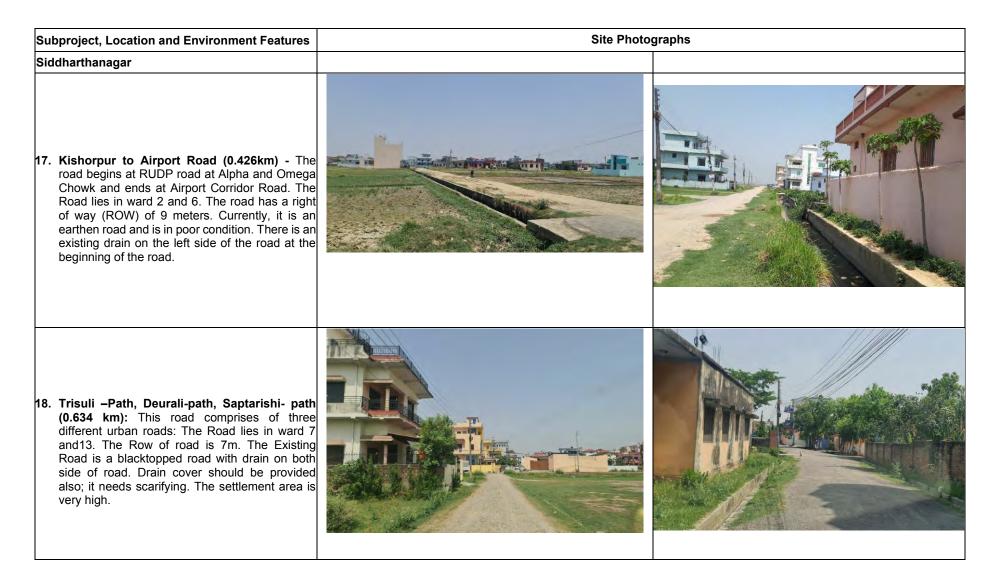
| Subproject, Location and Environment Features   | Site Photogr | raphs |
|---|--------------|-------|
| Siddharthanagar   |              |       |
| 11. Ward no 2- Ward no 4-connecting road (0.892 km) - The Road starts from Meodihawa and ends at airport corridor road. The road lies in ward 2. The ROW of this road is 12m. This road proposed for airport corridor link up road. The road is completely Gravel Road. From chainage 0+000 to 0+175, there is brick masonry drain of sized 1.5x0.75m at both sides. The Existing Road width is 9.7m. The road passes through cultivation area with minimal settlement. |              |       |
| 12. Darkhasuwa West Siddhartha Yatayat (0.892 km) - The road starts from Siddharth highway and ends at Laxmi path. The road lies in ward 3. The ROW of this road is 7m and 8m as per provided plan. There are four parallel road sections proposed I this road stretch.   |              |       |

| 1 | 1 | 0 |
|---|---|---|
|---|---|---|

| Subproject, Location and Environment Features  | Site Photo | graphs |
|--|------------|--------|
| Siddharthanagar  |            |        |
| 13. Siddhartha Colony/Manmohan Path (1.2 km) -<br>The colony road passes through different parallel<br>roads in this section like Manmohan Path,<br>Pragati Path, Shiva Path, Siddhartha Path and<br>Mayadevi Path. The road lies in ward 3. The<br>ROW of this road is 7m. The Existing condition of<br>road is poor and it is earthen road. There is no<br>existing drainage system. There is Average<br>Settlement area. Shifting of one Transformer is<br>required. Dismantling of six building boundary<br>walls is required. No impact on vegetation |            |        |

| Subproject, Location and Environment Features  | Site Photo | graphs   |
|--|------------|----------|
| Siddharthanagar  |            |          |
| 14. Sugarmill Link Road (3.432 km)- The Row of<br>the road is 10.5 meters with the middle horizontal<br>section having the same width as the remaining<br>portions. This road is at ward 4. The drainage<br>water outflow needs to be planned at each<br>junction point along the Bimanghat to North<br>Road. The current road width is 8 - 10 meters.<br>Due to being situated in a low-lying area, there is<br>an existing issue with drainage on the road. The<br>road's condition is poor. There is no drainage<br>system in place, and there are areas where<br>settlement occurs on average. |            | <image/> |





| Subproject, Location and Environment Features  | Site Photo | graphs |
|--|------------|--------|
| Siddharthanagar  |            |        |
| <b>19. Uchami Path to South (Way to Dhurva Adhikari) 0.607 km</b> - The road begins at Uchami Path and ends at the southern part of the road. The Road lies in ward 8. It has a right of way (ROW) width of 7 meters. Currently, the road is in poor condition and earthen. The settlement in this area is very low, indicating a sparse population. As part of the project, one boundary needs to shift. Furthermore, there is an existing canal perpendicular to the road, measuring 4.8 meters in width. The area surrounding the road has a significant cultivation area, suggesting that agriculture plays a prominent role in this region. |            |        |
| 20. Abhay Durga Path (0.333 km)- The road begins<br>at Modern Public School, located on the left side<br>of the road, and ends at a link road called Sachin<br>Path. The road lies in Ward no 8. Along this road,<br>there are three link roads, with the other two<br>being perpendicular to the main road. The right<br>of way (ROW) for the road is 6 meters. To<br>improve the road, it is necessary to lower the<br>road and drain levels. Additionally, the settlement<br>area along this road is high, indicating a densely<br>populated and developed region.  |            |        |

| Subproject, Location and Environment Features   | Site Photo | graphs |
|---|------------|--------|
| Siddharthanagar   |            |        |
| 21. Dumdumuwa Road to Gonahiya Road - 1.167<br>km The road starts from Prabat Path, which is an<br>existing RUDP road, and extends to<br>Dumdumuwa. The Road lies in ward 9. This road<br>alignment is a completely new route designed to<br>connect with another RUDP road. The right of<br>way (ROW) for the road varies, with sections<br>having a width of 7 meters and others having a<br>width of 8 meters, as per the provided plan. The<br>purpose of this road is to establish a<br>transportation link between Prabat Path and<br>Dumdumuwa benefiting the local residents and<br>visitors in the area.   |            |        |
| 22. Doghari Gaau East Chowk to Sahari Bikash<br>Sadak 1.373 km - The road starts from Doghari<br>Gaau and extends to Bhujauli-Sishwa Road. The<br>Road lies in ward 10 & 11. The right of way<br>(ROW) for the road is 10 meters. Doghari Gaau<br>East Chowk and Sahari Bikash Sadak are both<br>locations within Siddharthanagar. Doghari Gaau<br>East Chowk is likely an intersection or junction<br>within the Doghari Gaau area, while Sahari<br>Bikash Sadak refers to a road associated with<br>urban development. The road currently has a<br>blacktopped (pre-mix) surface, indicating a<br>higher quality road compared to an earthen or<br>gravel road. There are no existing drains along<br>the road. The traffic volume on the road is not |            |        |

heavy.

115

| Subproject, Location and Environment Features   | Site Photographs |
|---|------------------|
| Siddharthanagar   |                  |
| 23. Suvarna path 0.28km - The road starts from<br>Siddhartha Highway and ends at Rudra path.<br>The Road lies in ward 12. The Row of road is 6m.<br>AT the start of the chainage there is a Sai Global<br>Academy on the left side of the road. The existing<br>road is black topped road. There is an existing<br>side drain on both side of the road. Scarifying of<br>existing premix roads should be done. There is<br>High settlement in this section. |                  |
| 24. Others Road - 0.632km The Row of roads is 6m.<br>The Roads lies in ward 12. The road starts<br>between the Buddha H20 Mineral Plant and<br>Kashi Novel Academy of chainage 0+226.<br>Whereas another road has a change of 0+298.<br>There is existing drain on only one side of Road.<br>The road is clear. There is medium settlement in<br>those area.  |                  |

| Subproject, Location and Environment Features  | Site Photographs |
|--|------------------|
| Siddharthanagar  |                  |
| <b>25.</b> Lacoul Road - The Road starts from Siddhartha<br>Highway and ends at OYO Lacoul hotel. The<br>Road lies in ward 13. The Row of road is 6m. The<br>existing road is earthen type road. The width of<br>existing road is 5.6m including drain. The<br>settlement in these is area is low as there are<br>only few houses in these roads |                  |

### V. ANTICIPATED ENVIRONMENTAL IMPACTS AND MITIGATION MEASURES

133. Environmental impact assessment is the systematic identification and evaluation of the potential impacts (effects) of proposed projects, plans, programs, or legislative actions relative to the physical, chemical, biological, cultural, and socioeconomic components of the total environment. ADB SPS (2009) requires the assessment of environmental impacts during the different stages of the project, including Project Planning and Design, Pre-Construction, Construction and Operation Phases and the formulation of corresponding mitigation measures to avoid, minimize or offset environmental impacts. All the project components taken up under Output 1 viz., Improvement to Roads and Drains at all the five municipalities within the WUC, Construction of Cold Storage Facility at Tilottama Municipality, Construction of New Bus Terminal and New Municipality Office Building at Lumbini Sanskrithik Municipality are evaluated for its environmental impacts and accordingly mitigation measures have been developed.

#### A. Planning and Design Phase

134. **Design of the Proposed Components:** Technical design of all the components (roads, drains, footpath, cold storage, municipal building and bus terminal will follow the relevant national planning and design guidelines. Road designs will comply with the applicable standards to meet the needs of the road users, keeping in view the road function, type and volume of traffic, potential traffic hazards and safety, capital cost, maintenance costs, vehicle operating costs, environment impacts, aesthetics as well as convenience of the road users. The principal geometric features for fulfilment of these objectives are road classification, the horizontal alignment, vertical alignment and the road cross-section. Roads are will be designed with traffic control and safety measures commensurate with the traffic. These include road markings ensuring consistency, clarity, and sufficiency; facilities for pedestrians to cross are ensured by road markings; traffic signs (mandatory/regulatory signs, cautionary/warning signs and information signs); road delineators; lighting, etc.,

135. **Impacts to local hydrology**. Water logging during rainy season is a common feature in the project area. This has been corroborated during discussions with the local community. The waterlogging of the roads is often attributed to poor drainage system resulting from failure to consider the local hydrology in the planning and design phase of the project. The site of the proposed New Municipality Office Building in Lumbini is allocated on the bank of River Telar. Although consultation with local people indicated no flooding of site, proper measures are needed to protect the site from heavy floods Further, the site of the proposed Cold Storage Facility at Tilottama Municipality has a large depression that currently retains water during the rainy season. At all the three sites, designing a good drainage system would be imperative to prevent flooding of the site during rainfall events. To address these impacts, the detailed design will consider the following:

- (i) Conduct detailed assessment of the micro hydrology and topography of the project sites;
- (ii) Design the roads according to the slope and elevation relative to the water bodies that may exist in the area; ensure that necessary cross drainage structures are provided to avoid water logging or flooding
- (iii) Provide the appropriate design of drains for road stretches that do not have existing drainage or where persistent flooding has been recorded;
- (iv) Plan and design the facilities at the New Municipality Building at Lumbini Sanskrithik and Cold Storage Facility at Tilottama in a way that would prevent flooding during rainfall events.

- (v) Ensure proper site protection measures at Municipal building to safeguard against heavy floods in Telar river and to avoid flooding / water logging
- (vi) Accommodate existing drainage lines within the layout design to ensure uninterrupted flow; provide peripheral drains to carry the runoff from upstream areas where required to avoid flooding / water logging.

136. Impact on local drainage at Bus terminal site. While access road is on the higher elevation, the proposed site and surroundings are on lower elevation (about 2-3 m). A drainage channel is passing through the site in the southern side. This has no defined banks, and as per the local information, it flows only during rains. It also acts as bypass channel during heavy canal flow (during heavy rains) to discharge into River Koiliwaha in the downstream. The existing road formed as a ridge in the vase flat landscape restricting the free movement of runoff. The runoff flow is facilitated via an existing culvert on the access road. Any disturbance to the culvert will lead to water logging and flooding. The surrounding area is converted from the existing agricultural use to residential uses, and formation of residential layouts can be seen around the proposed site. Site is mainly selected based on the availability of government land. Given its location, site and surroundings are prone to water logging/flooding during heavy rains and proper measures will be needed. Proposed increase in ground level of the site to avoid flooding of bus terminal facility may also disturb the surrounding drainage system, which requires detailed review and planning to address the issue. Any disruption of natural flow in the drain may affect the area, and therefore it needs to be ensured that it is properly restored with minor geometrical changes. Following measures are suggested:

- (i) Conduct detailed assessment of the micro hydrology and topography of the bus terminal site and surrounding area during the detailed design
- (ii) Design proper drainage system for the bus terminal site and surroundings low land that drains into existing channel drain to ensure that there is no flooding or water logging during rains.
- (iii) avoid changing the alignment of drainage channel as far as possible by channelizing and accommodating within the site
- (iv) In unavoidable cases, ensure the realignment is minor and do not affect the flow through existing culvert
- (v) Obtain prior permission from Canal authority / Irrigation Department for realignment and channelizing the drain within the site
- (vi) Ensure that drainage system is designed with adequate capacity duly account to the climate change risks; liaison with Canal authority / irrigation department and design the drainage channel appropriately.
- (vii) Design peripheral/lateral drains and cross drainage works (such as additional culverts) as required to ensure that elevated bus terminal area do not block the free flow from surrounding areas into existing culvert
- (viii) No facilities such fuel, oil, lubricant stores, or maintenance facilities, garage should be located close to the drain.

137. **Damage** /**Disturbance to physical cultural resources.** The five subproject municipalities (Devdaha, Lumbini Sanskirtik, Sainamaina. Siddharthanagar, and Tilottama) are part of the Greater Lumbini Buddhist Circuit in the western Terai region of Nepal. Lumbini, the birthplace of Lord Buddha, situated in Lumbini Sankritik municipality is a UNESCO World Heritage Site (since 1997). None of the subproject components are located in the world heritage site. The WHS is protected with a boundary fencing of larger Lumbini Master Plan area. WHS site is about 350 m inside the boundary wall. A road (know as Vishnupura road) runs on all four sides outside the boundary fencing of the master plan area. Proposed municipal building site, and bus terminal

site are located at about 600 m, and 900 m (areal distance) respectively from the out outer boundary of the master plan area. The existing road proposed improvement (Maliwar Chowk – Bus terminal – Highway) is the closest, as the Maliwar Chowk is located at the boundary of the WHS. This road joins the Vishnupur Road, forming boundary, from where the WHS is about 350 m inside. Therefore, no impacts envisaged. Damage to common properties, and physical cultural resources such as temples and the sacred Peepal Trees (Ficus religiosa) located along the Panbari to Saljandhi Ring Road in Sainamaina and near New Bus Terminal Building site in Lumbini Sanskrithik will be avoided. There are other monuments and places of religious cultural importance, however, none of the components located in or close to those sites. No impacts envisaged. There are places like temples, schools, hospitals, etc., along the road. Except one small temple within the right of way, none of the temples or PCRs are located in the subproject sites. Construction phase disturbances like safety risk, access, noise and dust will need to be managed properly. The following mitigation measures shall be implemented during the detailed design to ensure no impacts:

- (i) Consult with Lubmini WHS and museum authorities and tourist agencies prior to scheduling of works
- (ii) Ensure that all works are confined to existing roads right-of-way (ROWs).
- (iii) For small local temples of recent origin located within the ROW, as far as possible ensure no relocation by appropriate design; if relocation is needed conduct further meaningful consultation with stakeholders and take mitigation measures accordingly including reconstruction in nearby land
- (iv) ensure implementation of construction phase EMP to avoid disturbance / damage to common properly resources and PCRs.

138. **Chance finds**. As stated earlier, subproject area is part of Greater Lubmini Buddhist Circuit and Lumbini and Devdaha are significant cultural centers of international repute. Given its historical and cultural significance, chances of finding items of archaeological importance in the subproject area, particularly in the town of Lumbini and Devdaha cannot be ruled out. Accordingly, the Contractor, as a precautionary approach, will be required to implement the following measures in the event of a chance finds:

- Strictly follow the protocol by coordinating immediately with PIU and Nepal Department of Archaeology for any suspicion of chance finds during excavation works;
- (ii) Create awareness among the workers, supervisors and engineers about the chance finds during excavation work;
- (iii) Stop work immediately to allow further investigation if any finds are suspected; and
- (iv) Inform the Nepal Department of Archaeology (NDA) if a find is suspected and take any action they require to ensure its removal or protection in situ
- (v) Follow the written instructions of NDA for continuation of works.

139. **Impact on Forests, Terrestrial Flora and Fauna:** Some roads proposed for improvement in Saina Maina and Devdaha are traversing community forests. In the Rupandehi District (where the five project municipalities are located), 15,820 ha. of national forest has been handed over to 97 community forest user groups benefitting 64,410 households. Similarly, 2084 ha. of national forest has been managed as two collaborative forests, and 24.8 ha.of national forest has been handed over as three religious forests in the district. In a case study conducted on five community forests of Sainamaina Municipality (previously, Saljhandi Village Development Committee) and two community forests of Devdaha Municipality of Rupandehi district, it was found that the forests in Saljhandi and Bhaluhi (Devdaha) area are one of the most productive forest areas in the district.

Forest products especially timber and fuel wood are available during regeneration felling operation of each community forest. Road improvement is unlikely to increase the traffic significantly, therefore road improvement may not have any notable impacts on forests These are mostly existing earthen roads connecting habitations, and proposed for improvement. Traffic on the roads is very minimal and limited mostly to pedestrians, bicycles and two-wheelers. Roads are also used occasionally for transport (mainly agricultural produce). The works will however require cutting of few trees, which are located within the roadway. During the works presence and movement of workers, and machinery may damage / disturb the vegetation and wildlife. None of the components are located in the farmlands in Lumbini, habitat for protected Sarus cranes. Municipal building site is close to farmlands, although the surrounding area is being already converted into residential uses, no active farmlands noted during the visits. Following measures shall be implemented:

- (i) Develop a protocol for workers and staff for working in forest areas and in sites close to Lumbini farmlands, and for workers engaged in site clearance and tree cutting; this should clearly list do's and don't and procedures and reporting mechanism
- (ii) Do not remove trees or clear vegetation outside the actual area of construction; all works, construction material storage/ancillary works shall be confined to the demarcated areas of the road, no movement of workers, vehicles, equipment allowed outside this area
- (iii) Ensure proper barricading, and measures to prevent entry of wildlife into work area
- (iv) No labour camps or construction facilities, storage areas, shall be established in or within 250 m of forest area; no debris/waste disposed within forest or within 1 km of forests
- (v) Limit the work to daylight hours only; no works after sunset
- (vi) No workers /personnel shall be confined to the construction area, and shall not enter forest area; it is the contractor responsibility to take necessary precautions & prevent workers removing/damaging trees/vegetation, hunting / harming animals; PMDSC and PIU should strictly monitor and ensure
- (vii) Create awareness among workers on environment, human-wildlife conflicts, safety; workers should be made aware of the wildlife and birds (especially protected species such as Sarus cranes and vultures) present in the local areas; photographs of such species shall be provided in the sites, and construction workers shall be instructed to move away from the areas when such species are spotted and do not disturb them in anyway, and immediately report to the supervising engineer and PMC experts to record such events
- (viii) No noisy works shall be conducted, especially during night time.

140. **Impact to Local Vegetation and Trees:** Proposed project roads are mainly urban roads, there are trees along the roads in some sections. Road widening may impact some trees. The road alignment from Bhaluhipul Medical College-Bhatatol-Mukhiya Tol- Piparahiya Singha-Municipality Road in Devdaha passes through the Shristi Community Forest and a number of trees, Sal (*Shorea robusta*) in particular, may be impacted. Similarly, in Siddharthnagar, a Sissoo (*Dalbergia sissoo*) tree will be impacted. Sissoo tree houses nests of birds such as crows and hence it is important to avoid cutting of these tree species. Further, the Simal (*Bombax cieba*) tree is a protected species and cutting of the simal tree (like the one located along the Bus Terminal access road in Lumbini and one near cold storage site in Tilottama) will be prevented under the project. Additionally, efforts will be made to minimize tree cutting to a large extent. Municipal building site in Lumbini is mostly barren, and there is one tree on the site. This will be preserved as much as possible by incorporating into the layout design as large vacant land is available, and the requirement for municipal building is only 9% of total area. Following mitigation

measures are implemented during preliminary design and will be further be followed during detailed design:

- (i) Conduct investigation along the proposed road alignment with final design to confirm the number and type of tree species that will be impacted;
- (ii) Identify the trees that plays a beneficial role in the local environment i.e., those trees that house bird nests or whose foliage is used by animals etc.
- (iii) Conduct meaningful consultation with stakeholders to determine the trees that would need to be protected;
- (iv) consider alternative and innovative road alignments to avoid tree cutting and where tree cutting is unavoidable, appropriate compensatory afforestation measures should be implemented
- (v) Avoid cutting of tree in municipal building site by adapting site-sensitive layout building
- (vi) Do not cut protected trees such as Simal (*Bombax cieba*); retain the tree / alter the alignment/layout of road/drain locally to preserve the trees;
- (vii) obtain any necessary approval from appropriate agencies such as Forest Department, to implement the Tree Conservation measures for the sub-project.
- (viii) Conduct survey of trees for bird nests prior to cutting; if any active nests, ensure that trees are not disturbed until young birds fly away from the nests; do not cut trees during the breeding season.

141. **Impact of Cold Storage Facility:** Cold Storage Facility proposed at Tilottama Municipality is being established with an objective to store perishable agricultural products and off-season products in bulk and distribute them in the region. The products that are expected to be stored include potatoes, chillies, spices, seeds, corns, fruits etc that are regularly grown in the region. While the cold storage facilities are required to ensure food security, the cold storage facility can negatively impact the environment during both construction and operational stages. Certain operational stage impacts, such as impacts from use of energy and refrigerants have to be addressed at the design stage. Hence, during the detailed design, the following mitigation measures should be utilized:

- (i) Layout plan and design shall ensure that there is no harm or disturbance to Simal tree next adjacent to the proposed cold storage site.
- (ii) Adapt design that will ensure minimum energy use
- (iii) Adapt zero ozone depleting potential (zero-ODP), low global warming potential (low-GWP) and energy efficient technologies for cold storage.
- (iv) Ensure that design and operation minimize energy use
- (v) Ensure proper safety systems, include fire safety, electrical safety, chemical safety (e.g., coolant chemical)
- (vi) Facility design and operation shall confirm to national standards and/or internationally recognized standards
- (vii) Facility should be built and operated with necessary licenses including food safety, fire safety etc.,
- (viii) Develop all necessary amenities and facilities to support safe and efficient operation power supply, water supply, sanitation, waste management, on-site treatment like septic tanks and soak pits.
- (ix) Ensure design of septic tank and compost facilities prevents infiltration/seepage of contaminants into groundwater.
- (x) Ensure to designate an area of emergency vehicle / truck maintenance, refuelling, repairs etc and ensure this area is provided with impervious surface, and oil/fuel spill collection system.

142. **Municipal Building and Bus Terminal at Lumbini:** Proposed site for bus terminal is located away from habitation and is already connected with an access road. To avoid any negative impacts, following measures needs to be incorporated into detailed design:

- (i) Avoid / minimize tree cutting by integrating the existing trees in the layout plans as far as possible; plan trees and create green areas within the facility to the extent possible
- (ii) Adapt energy efficient design;
- (iii) Follow local building bylaws in planning and design, ensure all necessary clearances and approvals
- (iv) Develop facility with all necessary amenities like drinking water, sanitation, segregated solid waste management, etc.,
- (v) Ensure that areas designed for vehicle / bus emergency maintenance (garage), refuelling, repairs etc are provided with impervious surface, and oil/fuel spill collection system; train staff, mechanics, drivers etc., in safe operations
- (vi) Ensure that wastewater outlets of washrooms and toilets are connected to a onsite treatment system such as septic tank and soak pit for treatment and safe disposal; ensure that septic tank is designed water tight to avoid seepage into groundwater; ensure that location of septic tank is at least 50 m away from nearest well
- (vii) Ensure that collected solid waste is disposed properly.

# B. Pre-Construction Phase Impact and Mitigation Measures

143. **Consents, Permits and Clearances**. The sub-project would require Environmental Clearance from the Line Agency viz., Ministry of Urban Development, Government of Nepal. Environmental clearance for the entire Project shall be obtained by the PCU from the MoUD. Failure to obtain necessary consents, permits, and other appropriate regulatory clearances can result in design revisions and work stoppage. All the necessary consents, permits, and clearances shall be obtained before the start of civil works.

144. **Integration of EMP in bidding documents and contracts**. Lack of awareness by contractors on ADB SPS requirements may result in insufficient budget and non-implementation of EMP. To ensure that EMP will be provided with sufficient budget and implemented:

- (i) The PCU will incorporate the costs of implementing OHS and the EMP as well as specific provisions requiring contractors to comply with all other conditions required by ADB into the bidding and contract document.
- (ii) Once the Contractor is selected, the PIU with support from PMCDC will inform contractors on their responsibilities in EMP implementation, in compliance with ADB and government requirements, self -monitoring and reporting procedures.

145. **EMP Implementation Training**. If the contractors and construction supervision engineers are not aware about the requirements of this EMP, the project may not proceed and comply with ADB and GoN environmental policies. The PCU, PIU and contractors will be required to undergo training on EMP implementation. The capacity building program will be participatory to the extent possible to make it more effective, with learning by doing, role playing, group exercises, on-the-job training, etc. Pre- and post-training assessment will be conducted to measure the effectiveness of the program.

146. **Updating of IEE**. The PCU shall update the IEE in case of change in design/based on the final detailed design and submit the same for review and clearance of ADB.

147. **Community awareness on project activities and impacts**. Lack of community awareness on project activities may result in potential community health and safety concerns and complaints. Before the start of project construction, a meaningful consultation with the affected communities will be conducted. This meaningful consultation will aim to engage community stakeholders, listen to their views, and arrive at a common understanding on the ways to implement the project. To aid in the consultation process, it is important that the community should be made aware of the details of project activities. Important information to be disseminated to the people are, among others, the following:

- (i) Overview and objectives of the proposed project;
- (ii) Preliminary and/or final detailed design of proposed project components;
- (iii) Potential environmental and social impacts (positive and negative) of the project, and the proposed mitigation measures for the perceived negative impacts; and
- (iv) Grievance redress mechanism and contact details of the project.

Construction materials. Significant quantities of construction material will be required for 148. the project, especially for the proposed raising of ground level of bus terminal site in Lumbini and cold storage site in Tilottama. Extraction of materials can disrupt natural land contours and vegetation resulting in accelerated erosion, disturbance in natural drainage patterns, ponding and water logging, and water pollution. To mitigate the potential environmental impacts, locations of guarry site/s and borrow pit/s (for loose material other than stones) would be assessed by PIU. Priority would be sites already permitted by Department of Mines and Geology (DOMG) of Nepal. If new sites are necessary, these would be located away from population centres, drinking water intakes and streams, cultivable lands, and natural drainage systems; and in structurally stable areas. It will be the construction contractor's responsibility to verify the suitability of all material sources and to obtain the approvals of DOMG and from the local revenue administration. If additional guarries will be required after construction is started, then the construction contractor shall use the mentioned criteria to select new quarry sites, with written approval of PCU/PIU. Contractor will identify sources of water for construction purposes and obtain necessary permissions as required, and approval of PIU before the use. Details of material sources and water sources will be provided in SEMP. The construction contractor will be required to:

- (i) Reuse the excavated soils and road material as much as possible in the construction and raising ground, and minimize the need for new material. Lumbini and Tilottama municipalities /PIUs to coordinated with other construction works/projects in the respective areas to source the excess soil
- (ii) If new material is needed, use only the existing material sources and borrow areas permitted by government(DOMG)
- (iii) Avoid creation of new borrow areas as much as possible, in unavoidable cases, obtain all permissions and clearances, including conduct of environmental assessment studies and obtaining environmental clearances
- (iv) Ensure that borrow areas are not located in environmentally sensitive areas; conduct baseline assessment prior to selecting a site
- (v) Prepare borrow area management plan and implement
- (vi) Verify suitability of all material sources and obtain approval of PIU;
- (vii) Ensure that the loading and unloading of the materials and the transportation of the materials from source to construction site does not cause impact on health and safety of the workers and the community; and

(viii) Submit to PIU on a monthly basis documentation of sources of materials. . If contractor is purchasing ready mix concrete, asphalt/macadam and aggregates from third party, contractor will ensure that all the parties/ suppliers necessary clearances and permission as per the Nepal law and will provide the documentary evidence to PIU/consultants.

## C. Construction Phase Impact and Mitigation Measures

149. The construction phase involves site preparation, transportation of materials, equipment and labor to the site and carrying out the required construction activities while adhering to the Environmental Management Plan (EMP)

150. **Construction Planning**. It has been observed that inadequate planning could lead to nonimplementation of EMP during the construction phase and result in significant environmental impacts leading to non-compliance with ADB's environmental safeguard requirements. To ensure that EMP will be implemented during the construction phase, the contractor should, prior to start of construction activities undertake the following:

- (i) Appoint an Environmental Health and Safety (EHS) supervisor;
- (ii) Develop a Site-Specific Environmental Management Plan (SEMP) and get it approved from the Client;
- (iii) Conduct training on the rationale for and implementation of the SEMP and EMP to enhance general understanding and clarify responsibilities regarding implementation, including monitoring and reporting, must also be provided to all relevant staff of contractors;
- (iv) While the locations of all project components have been finalized, the locations for labour campsites, batching plant site etc. that would be required by the Contractor temporarily during the construction period, have not been finalized. The Contractor should select the locations for the campsites, batching plant sites etc. in consultation with local municipalities and get it approved from the PCU and PIU. The Contractor should provide all infrastructure and services necessary to ensure that the labourers' needs are addressed throughout their stay at the campsites. Also, the Contractor should deploy construction equipment, plant and machinery in good condition, provided with necessary pollution control apparatus, and operate as per standards and meet all environmental standards specified by the GoN for such operations; Contractor shall ensure necessary fitness, pollution under control certificates, and are operated by qualified / licensed drivers/operators.
- (v) The Contractor will be required to submit to PCU, for review and approval, a SEMP including (a) proposed sites/locations for construction work camps, storage areas, hauling roads, lay down areas, disposal areas for solid and hazardous wastes, (b) specific mitigation measures following the approved EMP; (c) monitoring program as per EMP; and (d) budget for SEMP implementation. No works can commence prior to approval of SEMP. The SEMP will include the following, among others:
  - (a) Construction Compound Management Plan;
  - (b) Construction Health and Safety Plan (including COVID-19 H&S guidance);
  - (c) Emergency Incident Response Plan.

151. **Disruption of Existing Utilities**. Along majority of the road lengths where the road improvements are being taken up in the WUC, utilities such as electric poles, water lines etc. are present. Construction activities may disrupt the existing utilities installed. To avoid/minimize or manage the disruption of existing utilities, the following measures will be implemented:

- (i) conduct investigation at site to determine all the existing utilities that are likely to be disturbed during construction phase;
- (ii) all underground utilities should be marked prior to any construction works to be taken up at the locations; and
- (iii) coordinate with agencies responsible for the maintenance of the utilities and formulate a plan to minimize disruption of services during construction phase. The plan must be formulated in coordination with PCU and stakeholders at the site. Where required, the responsible agency shall be requested by PIU to carry out the necessary works at the time required and at cost of the subproject. For essential supplies like water supply, any disruption more than 24 hours, shall be minimized by providing alternative water supply, e.g via mobile tankers.

152. **Tree Conservation:** A tree survey was conducted along the road alignment and other locations which has revealed the presence of 226 trees belonging to Ambha (*Psidium guajava*), Amaro (*Spondias pinnata*), Amla (*Phyllanthus emlica*), Asna (*Terminalia eliptica*), Ashoka (*Saraca asoca*), Bakaino (*Meria azedarach*), Bar (*Ficus benghalensis*), Bhellar (*Trewia nudiflora*), Cherry (*Muntingia calabura*), Dhabdhabe (*Garuga pinnata*), Dumri (*Ficus racemose*), Guava (*Psidium guajava*), Imli (*Tamarindus indica*), Jamun (*Syzgium cumini*), Kabhro (*Ficus lacor*), Kadam (*Neolamarckia cadamba*), Karma (*Adina cordifolia*), Kalki Phul (Callistemon citrimus), Katahar (*Artocarpus heterophyllus*), Mango (*Mangifera indica*), Neem (*Azadirachta indica*), Peepal (*Ficus religiosa*), Saijan (*Moringa oleifera*), Sal (*Shorea robusta*), Sarifa (*Annona squamosa*), Shami (*Prosopis cineraria*), Sissoo (*Darbargia sissoo*), Simal (*Bmobax cieba*) and Tilkar (*Coccinia grandis*).

153. Amongst these, 56 trees are saved with various measures incorporated in the design. Sissoo (*Darbargia sissoo*) tress house bird nests and hence all efforts would be made to save the sissoo trees. There are 11 trees, of which 8 are present in the Siddharthnagar sub-project areas. Another tree species, the Simal (*Bombax cieba*) tree species, are considered protected species. The Simal trees are 6 in number and are present in Lumbini and Siddharthnagar towns. The Simal trees will not be cut for the project. Also, Neem (*Azadirachta indica*) and Peepal (*Ficus religiosa*) trees are considered sacred and changes in road design will be incorporated to conserve the trees.

154. Despite these efforts, the project impacts 170 trees which would need to be cut. Accordingly, compensatory afforestation in the ratio of 1:10 (i.e., 10 trees to be planted for one tree cut) would be incorporated as a mitigation measure in the respective municipalities where the trees need to be cut. In Sainamaina, Devdaha and Tilottama, a portion of the road alignments pass through community forest areas. Along the road alignments passing through the community forests, innovative design solutions shall be incorporated to conserve the trees and in extreme cases when trees need to be cut, compensatory afforestation shall be carried out. The details of the tree survey including the species that are present and those that need to be cut, saved etc. have been provided in **Appendix 1**.

155. The tree count will be further reviewed during the detailed design phase. The following actions are proposed to mitigate the impact of tree removal and promote tree conservation:

- The first priority is to avoid cutting of trees through changes in design and road alignments. This is in particular important when the tree species is protected or considered sacred by the community and / or houses nests for birds;
- (ii) Do not cut protected trees such as Simal (*Bombax cieba*); retain the tree / alter the alignment/layout of road/drain locally to preserve the trees;

- (iii) after the finalization of the designs and layout of the project components, the trees within proposed construction areas will be marked;
- (iv) trees within area required for construction will be felled after prior approval;
- (v) replacement of the tree shall be undertaken by the project i.e., PIU at the replacement ratio of ten trees for every tree that is cut (i.e., 1:10 ratio as per Forest Regulations<sup>10</sup>,2022) Indigenous/native species will be preferred in tree planting;
- (vi) only trees that will require removal within the proposed construction areas of the sites will be cut;
- (vii) For trees that will not be cut, take all precautions to protect them from any damage from construction activities
- (viii) Conduct survey of trees for bird nests prior to cutting; if any active nests, ensure that trees are not disturbed until young birds fly away from the nests; do not cut trees during the breeding season
- (ix) prevent workers from removing / damaging any other flora and fauna found in the project vicinity; and
- (x) prohibit employees and workers from poaching animals and cutting of trees for firewood in the vicinity of the construction sites.

156. **Excavation Works**. Excavations are inevitable considering that the WUC Sub-project involves improving the drainage network along the road alignments as well as at the Cold Storage Facility at Tilottama and New Bus Terminal and Municipality Building locations at Lumbini Sanskrithik. Excavations may affect local drainage patterns if surface and groundwater collect in voids as they are being dug. Further, it may cause safety issues for the local community using the road alignments for their daily commute. To mitigate, the contractor will ensure the following:

- (i) All excavations shall be done to the minimum dimension as required for safety and working facility;
- (ii) Excavations should be carried out after identifying the location of all utilities that exist along the project area;
- (iii) The excavation shall be executed in such manner, that the contractor does not damage or interfere with existing services or structures. If damage or interference is so caused, the contractor shall make arrangements with the supply and/or building owner to execute the repairs at the contractor's own cost;
- (iv) Explore working in off-peak hours or night on busy road sections with prior permission and with proper lighting and safety measures; however, no noisy works shall be conducted in the night
- (v) Road drains and channels shall be kept free from obstructions at all times;
- (vi) Excavated areas should be sufficiently demarcated so as not to affect the health and safety of workers and the people using the road alignment for their daily activities.

157. **Excavated Earth Management:** Excavations are inevitable considering that the WUC Sub-project involves improving the drainage network along the road alignments as well as at the Cold Storage Facility at Tilottama and New Bus Terminal and Municipality Building locations at Lumbini Sanskrithik. Excavation during construction will generate loose soil which can be carried through surface run-off during a rainfall. During construction phase, the Contractor shall implement the measures at all times to control soil erosion that shall include, but not be limited to the following:

<sup>&</sup>lt;sup>10</sup> Forest Regulations 2022-Rule 93 (5), loss of 1 tree should be compensated by planting 10 trees and Rule 93 (5), the amount must include bi-annual production or purchase of trees, trees transportation, afforestation of 1600 trees per hectare, fencing and boundary for the protection of trees and require number of people for look after.

- (i) The Contractor shall plan the works in a way that minimizes surface excavation works during the rainy season, where practicable.
- (ii) Precautions to be taken at any time of year when rainstorms are likely, actions to be taken when a rainstorm is imminent or forecast, and actions to be taken during or after rainstorms shall be developed by the Contractor.
- (iii) The earthwork sites where exposed land surface is vulnerable to runoff shall be consolidated and/or covered.
- (iv) Channels, earth bunds, netting, tarpaulin and or sandbag barriers shall be used on site to manage surface water runoff and minimize erosion.
- (v) The overall slope of the works areas and construction yards shall be kept to a minimum to reduce the erosive potential of surface water flows.
- (vi) Monitor water quality that could exist close to the working areas to ensure compliance.

158. **Impact on Air Quality**. Air quality is impacted at the construction sites because of vehicle movements, operations of construction equipment, generator sets etc., and generation of dust. Dust and gaseous emissions will be generated by the construction machinery. Construction work also involves breaking up, digging, transporting, and dumping large quantities of dry material. The particulate matter from these can cause health impacts, i.e., respiratory problems, irritation in eyes and reduction in visibility. During the construction period, the Contractor shall implement the following mitigation measures:

- (i) Take every precaution to reduce the levels of dust at construction sites;
- (ii) Fit all heavy equipment and machinery with air pollution control devices that are operating correctly;
- (iii) Construction vehicles must travel at speeds that minimizes dust generation;
- (iv) Reduce dust by spraying water on stockpiled soil, excavated materials, and spoils;
- (v) Cover with tarpaulin vehicles transporting soil and sand;
- (vi) Cover stockpiled construction materials with tarpaulin or plastic sheets;
- (vii) Water spraying to access roads, camp sites and work sites to reduce dust emissions;
- (viii) Machines and vehicles must be regularly examined and maintained to comply with requirements of technical specifications;
- (ix) All vehicles, equipment, and machinery used for construction will be regularly maintained to ensure that pollution emission levels comply with the relevant standards;
- (x) Repair and maintain access roads, as necessary.
- (xi) Monitor air quality according to the environmental monitoring plan.
- (xii) prohibit burning firewood in work and labor camps (promote liquified petroleum gas for cooking purposes and electric heater for heating purposes;
- (xiii) use vehicles that have government-issued permits and registrations; and
- (xiv) prohibit open burning of solid waste.

159. **Noise**. Noise-emitting construction activities include earthworks, road cutting, concrete mixing, concrete formation works, movement and operation of construction vehicles and equipment, and loading and unloading of coarse aggregates, among others. All the road alignment locations in the five municipalities are located in primarily residential areas and hence the local communities are susceptible to construction noise. Sensitive receptors such as hospitals and schools are also located on some of the road alignments. Additionally, the onsite workers are also exposed to noise levels that may be higher than the permitted levels due to their proximity to the noise sources. The significance of noise impact will be higher at the immediate vicinity of

the subproject site where sensitive receptors is situated. Mitigation measures to reduce the noise impacts off-site at the nearest sensitive receptors include the following:

- (i) Arrive at the construction schedule upon discussions with the nearby stakeholders, especially when works are carried out near sensitive receptors such as hospitals, schools, places of worship etc.;
- (ii) Install noise barriers between the source and receptor, where necessary;
- (iii) Enclose and locate generators away from sensitive receptors;
- (iv) Operate construction machines / conduct noise operations sequentially rather than all together;
- (v) spread out the schedule of material, spoil and waste transport;
- (vi) minimize drop heights when loading and unloading coarse aggregates;
- (vii) avoid use of horns unless absolutely necessary;
- (viii) Select electrically powered plant that is quieter than diesel or petrol-driven plant, if interchangeable;
- (ix) Use modern vehicles and machinery with standard adaptations to reduce noise and exhaust emissions, and ensure they are maintained to manufacturers' specifications;
- (x) Noise-generating equipment must be fitted with silencers;
- (xi) Optimize the use of noisy construction equipment and turn off any equipment if not in use;
- (xii) Regular maintenance of all equipment and vehicles;
- (xiii) Stop all construction activities during at night;
- (xiv) Implement a complaint handling system;
- (xv) Workers should be provided with Ear muffs / protective hearing equipment in noise critical areas;
- (xvi) Place visually clear instructions in areas where noise levels are significant;
- (xvii) Measure noise levels periodically as per the Environmental Monitoring Plan;

160. **Drainage Management**. Construction material getting into surface run off or uncontrolled disposal may cause drainage congestion. The impact of these on hydrology is expected to be more pronounced during post monsoon period with rapid movement of rainwater through existing drainage structures, which if blocked by construction waste and debris may cause flooding or waterlogging in neighboring areas. The following mitigation measures should be adopted by the Contractor:

- (i) The contractor shall adopt a site clearance procedure; dispose debris / waste soil only in designated and pre-approved locations by the PIU
- (ii) Wastes and construction debris will not be disposed in a manner that these would end up in drainage canals.
- (iii) The on-site storage of excessive quantities of unwanted spoil and aggregate materials should be avoided. Where storage is necessary, the Contractor shall ensure heaps and stockpiles are located at sites that they do not permit direct runoff into watercourses and are on land sloping at less than 1.5%.
- (iv) All heaps shall be of a size and stability that will ensure the risk of mass movement during period of heavy rainfall is minimized.

161. **Impact on Surface Water Quality:** During project implementation, the Contractor shall be setting campsites, material storage areas and vehicle washing areas. Silt-laden run-off from stockpiled materials, solid wastes and domestic wastewater from the construction camp, and leaks from chemical storage areas and machineries may contaminate or result in water pollution

if disposed or discharged to nearby receiving bodies of water. Solvents and vehicle maintenance fluid (oil, coolant) and diesel fuel may contaminate surface and groundwater if these are spilled on ground, disposed of directly into the ground or washed into the streams. Human waste from construction workers may also contaminate surface water and groundwater if there are no adequate sanitary facilities. To mitigate these impacts, the contractor will be required to:

- Provision of temporary sedimentation canal and/or silt traps along construction areas, particularly alignments that are adjacent to receiving bodies of water or canals;
- (ii) The measures to address soil erosion at the proposed facilities will consist of measures as per design, or as directed by the PMCDC to control soil erosion, sedimentation, and water pollution. All temporary sedimentation, pollution control works, and maintenance thereof will be deemed incidental to the earthwork or other items of work;
- (iii) All temporary discharge points shall be located, designed and constructed in a manner that will minimize erosion in the receiving channels;
- (iv) Ensure proper compaction of refilled soil and there shall not be any loose soil particles on the top; the material shall be refilled in layers and compacted properly layer by layer;
- (v) Use surplus soil for beneficial purposes such as in any other construction activities, or to raise the level of low-lying areas;
- (vi) Avoid scheduling of excavation work during the monsoon season;
- (vii) Confine construction area including the material storage (sand and aggregate) so that runoff will not enter the site;
- (viii) Ensure that drains are not blocked with excavated soil or other materials;
- (ix) Stockyards at least 50 meters (m) away from watercourses;
- (x) Fuel and other petroleum products stored at storage areas away from water drainage and protected by impermeable lining and bunded 110%;
- (xi) Effective maintenance of machinery and vehicles to avoid leakages;
- (xii) For effluents from workplace, camps, and offices, provide treatment arrangements such as retention ponds and septic tanks which should be incorporated in the facility designs; provide proper systems for collection, treatment and safe disposal of wastewater from construction camps and facilities; no pit latrines shall be allowed; toilets. And wastewater outlets shall be connected to city sewerage systems (if available) or septic tanks and soak pit systems developed within the site. Septic tanks should be sealed from bottom and sides to prevent seepage.
- (xiii) Solid waste management, as detailed in the approved Site Environmental Management Plan, should be implemented throughout the construction period;
- (xiv) Monitor water quality according to the environmental monitoring plan.

162. **Impact on Groundwater.** During the construction period, there is an increased demand for groundwater arising from water required for various civil works and for personal consumption by the workers. The Contractor will be required to source the groundwater from approved sources so as to avoid impact on availability of the water to the local community, in particular, when the local community are dependent on the same aquifer. Additionally, material storage areas, equipment and vehicle maintenance areas, solid waste disposal and the like, if not managed effectively, can result in the contamination of the groundwater. Mitigation measures will include:

(i) Use the groundwater resources judiciously and with the prior approval of competent authority;

- (ii) All tube wells, test holes, monitoring wells that are no longer in use or needed shall be properly decommissioned;
- (iii) Storage of lubricants and fuel at least 50 m from water bodies and in double-hulled tanks;
- (iv) Effective maintenance of machinery and vehicles to avoid leakages;
- (v) Effective management of solid waste and construction debris as per an approved SEMP;
- (vi) Provide uncontaminated water for dust suppression;

163. **Construction Wastes Management**. Solid wastes will include construction wastes (solid wastes: piece of rods, woods, bricks, stones, containers, electric wire, pipes etc. liquid waste: paint, bitumen, oil etc.) and general wastes (solid wastes: papers, plastic containers, residues of food, fruits etc. and liquid waste: from kitchen and bathroom etc.). These wastes will be generated due to construction camps, construction activities and materials used for construction. Inadequate management of construction wastes will result in negative impact on the soil, surface water, groundwater, aesthetic beauty of area and workers' health and safety. To mitigate the impacts, the contractor will implement the following to manage wastes:

- (i) Prepare Construction Waste Management Plan as part of the SEMP;
- (ii) Identify and seek approval for the areas where construction waste could be disposed;
- (iii) The contractors should take every opportunity to reduce the amounts of waste generated and collect recyclable material for processing by local operators.
- (iv) Contractor shall implement waste segregation on site.
- (v) Receptacles for solid waste should be provided for the use of workers, and their contents should be disposed properly.
- (vi) Clean construction waste such as excess soil or rubble should be used in landscaping on site or given to landowners and developers seeking fill material.
- (vii) Waste auditing. The contractor will record the quantity in tons and types of waste and materials leaving site during the construction phase;
- (viii) Waste fuels/oils may be generated from equipment used on-site during construction and may be classified as hazardous waste. Such wastes will be stored in a secure, bunded area on-site prior to collection by relevant parties.

164. **Impacts on aquatic ecology.** Some of the subproject alignments are near or adjacent to irrigation canals (Tilottama) and also near Tinau River (Siddharthnagar) and ponds. The construction of the subproject may affect these water bodies due to siltation and chemical spills, and improper waste disposal, and therefore may impact the quality of the water and any thriving aquatic species. To mitigate this impact, contractor will be required to:

- (i) Provide temporary protection at sections near the river/ponds to avoid sliding of soils;
- (ii) Store spoils away from the side of the river/pond;
- (iii) Implement proper storage/disposal of materials, chemicals and waste
- (iv) Implement mitigation measures for excavation, soil erosion and sediment mobilization, surface water pollution, and construction waste generation;
- (v) Conduct sampling and analysis of the surface water near to the construction sites as part of the Environmental Monitoring Plan.

165. **Impact on Traffic and Access**. Improvements to the road alignments in the five municipalities would impact the regular traffic movements during the construction period. This

can create traffic congestion and disturbance to pedestrians and motorists in the vicinity of the affected area if not properly managed. Majority of the construction activities in all the five municipalities in the WUC are in residential areas where the local community need to have access to their properties. However, public access along these road alignments may be disrupted during construction activities. Mitigation measures to ensure safe access shall be implemented by the contractor. A generic Traffic Management Plan can be presented in the SEMP which can be updated in consultation with the local stakeholders to incorporate the site-specific needs at each site. The Contractor should carryout the following activities as part of the mitigation measures:

- (i) Plan roads and drain works minimizing traffic disturbance/blockades; work planning is crucial to minimize the inconvenience to public due to road works; provide diversions / alternative roads where required
- (ii) Schedule road works close to the Lumbini heritage area in consultation with WHS, museum authorities, tourist agencies and traffic police; works that may affect the tourist places shall not be conducted during the tourist season
- (iii) A Site-Specific Traffic Management Plan should be drawn up in consultation with the local community on construction operations and work schedules.;
- (iv) Coordinate with traffic police for temporary road diversions and for provision of traffic aids;
- (v) Notify public and provide sign boards informing nature and duration of construction works and contact numbers for concerns/complaints;
- (vi) Maintain sufficient access to houses and shopkeepers (commercial establishments) during works; provide proper and safe pedestrian access.
- (vii) Awareness should be built amongst the community on the implementation of the Site-Specific Traffic Management Plan;
- (viii) Emergency response plan must be prepared for any traffic accident during construction and should be included in the SEMP.
- (ix) As necessary, increase workforce for speedy completion;
- (x) Schedule material deliveries on low pedestrian traffic hours;
- (xi) Restore damaged properties and utilities;
- (xii) Erect and maintain barricades if required;
- (xiii) Pedestrian access will be maintained with the use of walking boards. Wheelchair and disabled access shall be maintained.
- (xiv) Surfaced roads shall be subject to road cleaning and unsurfaced roads to dust suppression, the methodology and frequency of which shall be included in the SEMP.

166. **Impacts on socio-cultural resources, tourism and chance finds**. The project area, especially Lumbini, attracts large number of tourists during April – May when Buddha Jayanti is celebrated on a grand scale. Works may distrurb the tourism activity, however, it is unlikely to be significant as works are mostly located outside the tourism areas. There are local religious places, like temples and mosques, access to which may be disrupted. Lumbini and Devdaha are significant cultural centers of international repute. And, Lumbini hosts the UNESCO Heritage Area that marks the birthplace of Lord Buddha. Hence, there are chances of finding items of archeological importance in the towns of Lumbini and Devdaha. Accordingly, the Contractor, as a precautionary approach, will be required to implement the following measures in the event of a chance finds.

(i) Prior to commencement of construction, consult with concerned religious authorities of these temples, nearby people and devotees and explain the work method and duration of proposed works, take their suggestions and comments in scheduling and conducting the works

- (ii) Schedule road works close to the Lumbini heritage area in consultation with museum authorities and traffic police; works that may affect the tourist places shall not be conducted during the tourist season
- (iii) No construction camps (workers accommodation, material / waste / soil storage) should be established within 1 km of the monuments in Lumbini
- (iv) Put in place proper dust and noise control measures
- (v) Adjacent to religious/social/historical buildings, undertake excavation and construction work in such a way that no structural damage is caused to the structures
- (vi) Schedule and plan works considering the tourist season and tourist areas
- (vii) Observe the local rituals and important dates of festivals, weekly/monthly/annual religious occasions in the religious places and do not make any disturbance/hindrance/obstacles during such time to the religious places
- (viii) Provide proper signage, barricades etc. to protect public and devotees from dangers of construction works.
- (ix) Ensure proper traffic management planning to minimize the disruption to the normal traffic flow in the area and ensure the safety of the people.
- (x) Clear the work site of unnecessary material, equipment, and debris / surplus soil; do not stock material / soil at the sites
- (xi) Conduct continuous consultations with the local people during the works
- (xii) Strictly follow the protocol by coordinating immediately with PIU and Nepal Department of Archaeology for any suspicion of chance finds during excavation works;
- (xiii) Create awareness among the workers, supervisors and engineers about the chance finds during excavation work;
- (xiv) Stop work immediately to allow further investigation if any finds are suspected; and
- (xv) Inform the Department of Archaeology (DOA) if a find is suspected and take any action they require to ensure its removal or protection in situ
- (xvi) Follow the written instructions of DOA for continuation of works.

167. **Impacts on socio-economic activities**. All the project components in the five municipalities are located in residential areas with significant economic activities taking place on a daily basis. The impacts that will result from construction works including excavation, stockpiling, construction equipment and vehicle operation and accidental damage to utilities are significant, but temporary. The potential impacts include disturbance to economic activities, particularly to the businesses operating along the alignments of construction works. Contractor will be required to:

- (i) Develop the construction schedule in discussions with the community so that movement of construction vehicles can be avoided during school travel timings, festival times and /or any other local events that would require local communities to travel;
- (ii) Implement the traffic management plan in collaboration with local authorities;
- (iii) Where traffic congestion will likely occur, place traffic flagmen during working hours;
- (iv) Avoid full road closures by applying the construction method on section-wise and/or chainage-wise approach during excavation, concreting and/or curing periods;
- If full road closure is not possible, especially on very narrow roads, ensure that alternate routes are identified and that affected residents and establishments are informed prior to conducting the construction activities;
- (vi) Provide convenient access to pedestrians when works occur in front of residential, commercial or institutional establishments. Examples are planks with handrails that should be provided to cross excavated areas.

- (vii) At all points of time, ensure that the local communities have at a minimum, access to their households;
- (viii) Manage stockpile;
- (ix) Manage pumped water from excavations either to drains or drums for later use;
- (x) Relocate the affected power supply poles, and
- (xi) Advise the concerned authority during accidental damage to utilities.

168. **Occupational health and safety risks**. Safety risks and health issues arise from storage, handling and transport of hazardous construction material. Construction workers are also at risk of accidents due to moving vehicles, and other construction related activities. Workers are also exposed to high level of pollution from dust, exhaust of vehicles and machinery and noise exposed to pathogens contained in wastewater and untreated sewage and septic tank effluents flowing through the roadside drains. Further, if workers do not keep to regulated working hours, the risk of accident events will be higher due to fatigue. Insufficient supply and improper use of personal protective equipment (PPE) and lack of safety procedures may cause injuries or fatal accidents. Spread of COVID-19 is also a risk to manage among workers. There is also a risk of transmitting COVID-19 to the residents. The contractor will be required to implement the following measures:

- (i) Contractor to prepare health and safety plan prior to commencement of works, and part of SEMP
- All relevant provisions of the National Health Care Waste Management Standards and Operating Procedure<sup>11</sup>-2020 and relevant WHO guidelines will be adhered to, concerning the provision of adequate measures to avoid contracting and/or spreading diseases during construction phase;
- (iii) Follow international best practices on occupational health and safety such as those in Section 4.2 of World Bank EHS Guidelines on Construction and Decommissioning Activities; and EHS Guidelines on Waste Management Facilities<sup>12</sup>. These practices include recommended measures to prevent, minimize and control pathogens from inflicting workers through training and use of appropriate PPEs, clothing and equipment when working along the drainage system, and immunization and health monitoring (e.g., hepatitis B and tetanus).
- (iv) Existing drains may present hazardous working conditions in some places due to lack of oxygen and flammable nature of methane emissions which will be detrimental to the health and safety of workers. Put in place standard operating procedures with appropriate equipment, and workers are provided with necessary training and personnel protection equipment to safeguard health and safety
- Follow established occupational health and safety protocol on emerging infectious diseases such as the corona virus disease (COVID19). See Appendix 2 for a sample guidance note in responding to COVID19;
- (vi) A readily available first aid unit, including an adequate supply of sterilized dressing material and appliances, will be provided as per the factory rules. Suitable transport will be provided to facilitate the transfer of injured or ill persons to the nearest hospital;
- (vii) Other first aid medical equipment and nursing staff will be made available or arranged on-call;

<sup>&</sup>lt;sup>11</sup> National Health Care Waste Management Standards and Operating Procedures-2020-Document developed based on the "Health Care Waste Management Guideline 2014", "The Public Health Service Act, 2018, Public Health Service Regulation 2020 and National Health Policy, 2019.

<sup>&</sup>lt;sup>12</sup> IFC World Bank Group. 2007. Environmental, Health and Safety (EHS) Guidelines – General EHS Guidelines: Environmental – Noise Management.

- (viii) The contractor will, at his own expense, conform to all disease prevention instructions as may be given by PCU/PIU;
- (ix) Provide regular health check-ups, sanitation and hygiene, health care, and control of epidemic diseases to the workforce;
- (x) The contractor shall provide all labor and materials and construct/install and maintain site safety, hard barricading, flexible green net, signboards, temporary day/light traffic diversions throughout the construction activities according to the specifications and provide personal protective equipment (PPE) to all the laborers working at the construction site;
- Launch awareness programs concerning human trafficking and the possibility of spread of sexually transmitted diseases (STDs) and HIV/AIDS using brochures, posters, and signboards;
- (xii) Make available first aid kits, ambulance facilities, and fire extinguishers in camp sites, if any;
- (xiii) Compensation for the loss of life (a zero tolerance to loss of life policy should be developed and implemented) or for any type of injuries; and
- (xiv) Provide adequate insurance to the workers that is current throughout the construction period;
- (xv) Conduct Health and safety training periodically and Daily Tool Box Training for all site personnel.

169. **Community health and safety risks**. Communities will be moderately exposed to threats due to impacts on air and water quality, ambient noise level; mobility of people, goods, and services; accesses to properties, economic activities, and social services; service disruptions, etc. Construction workers may potentially bring communicable diseases in the community, including COVID-19. To mitigate these impacts, the contractor will be required to implement the following measures:

- Code of conduct for workers includes restricting workers in designated areas, no open defecation, no littering, no firewood collection, no fire except designated places, no trespassing, no residence at construction sites, and no obligation to potentially dangerous work;
- (ii) Follow International best practices on community health and safety such as those in Section 4.3 of World Bank Environmental Health and Safety (EHS) Guidelines on Construction and Decommissioning Activities<sup>13</sup>.
- (iii) Follow established community health and safety protocol on emerging infectious diseases such as COVID19.
- (iv) Implement measure to prevent proliferation of vectors of diseases at work site;
- (v) Maintain a complaint logbook in worker's camp and take action promptly of complaints. Follow the established GRM of the overall project (URLIP);
- (vi) Schedule transportation activities by avoiding peak traffic periods;
- (vii) Clean wheels and undercarriage of haul trucks prior to leaving construction site;
- (viii) Educate drivers: enforce vehicle speed limit in settlements and avoid use of horn;
- (ix) Earmark parking place for construction equipment and vehicles when idling; no parking shall be allowed on the roads, that may disturb the traffic movement;
- (x) Provide prior information to local people, particularly the Temples, Madrasa and mosques nearby about work schedules;

<sup>&</sup>lt;sup>13</sup> IFC World Bank Group. 2007. Environmental, Health and Safety (EHS) Guidelines – General EHS Guidelines: Environmental – Noise Management.

- Avoid heavy noisy works near sensitive areas; if needed, noise barriers be installed in between the construction site and any community halls or places of worship to reduce the noise level;
- (xii) Provide adequate space and lighting, temporary fences, reflectorized barriers and signages at the work site; and
- (xiii) Ensure contractor has staff trained on emergency response.

170. **Post-construction clean-up and reinstatement.** Construction debris, spoils, and excess construction materials may pose hazards to properties, community and environment if left unattended after construction. The contractor will reinstate all working areas and access routes as work proceeds during construction. All plant, equipment, materials, temporary infrastructure and vehicles will be removed at the earliest opportunity and the surface of the ground restored as near as practicable to its original condition. The following generic measures should be taken:

- (i) Remove all spoils wreckage, rubbish, or temporary structures (such as buildings, shelters, and latrines) which are no longer required;
- (ii) All excavated roads shall be reinstated to original condition;
- (iii) All disrupted utilities restored;
- (iv) All affected structures rehabilitated/compensated;
- (v) The area that previously housed the construction camp is to be checked for spills of substances such as oil, paint, etc. and these shall be cleaned up;
- (vi) All hardened surfaces within the construction camp area shall be ripped;
- All imported materials removed, and the area shall be top soiled and regressed using guidelines set out in the re-vegetation specification that forms part of this document;
- (viii) The contractor must arrange the cancellation of all temporary services;
- (ix) Request PIU to report in writing that worksites and camps have been vacated and restored to pre-project conditions before acceptance of work.

### D. Operational Phase Impacts and Mitigation Measures

171. **Impact from O&M of Roads and Drains**. In the operations and maintenance (O&M) phase, the roads will operate with routine maintenance, which should not affect the environment. Routine repairs will be very small in scale, to be conducted manually by small teams of men with simple equipment (shovels, wheelbarrows, etc.) and works will be very short in duration thus will not cause significant physical impacts. Traffic may be interrupted temporarily but this work will be very small in scale, infrequent, and short in duration, so there will be no economic or other implications. The infrastructures will need to be repaired from time to time, but environmental impacts will be much less than those of the construction period as the work will be infrequent, affecting small areas only.

172. To maintain the safety of workers and road-users, such work should be coordinated with the local traffic department so that adequate warning signs and traffic diversions can be set up when necessary. Debris need to be collected and disposed at a designated site. Community participation will be encouraged in ensuring drainage canals are clog-free through information and behavior change campaigns and incentives, if possible.

173. **Air pollution and noise**. Improved roads may result in elevated noise level and air emissions from increased vehicular traffic over time. However, the extent of air pollution will depend upon i) the rate of vehicular emission and ii) the prevailing meteorological conditions. Air

quality is likely to improve in the initial years after commissioning because of saving of fuel in the vehicular traffic riding on smooth and improved roads with much less interruption.

174. **Community safety**. Improved roads may give way to faster vehicle speeds which could endanger people and households along the road alignments. Damage in roads may also cause accidents to motorists. To mitigate these impacts, the PIU will be required to:

- (i) Conduct regular inspection of the roads to check for damages, and undertake rehabilitation measures for any damages found;
- (ii) Inspect and maintain the integrity of road barriers, especially at critical curves or locations that are prone to vehicular accidents;
- (iii) Inspect and maintain speed limiters such as humps installed on road sections near residential areas, schools, and religious establishments.
- (iv) Inspect and maintain all road signages, including appropriate warning signages at silent zones, and ensure that these are reflectorized and visible even during night time; and
- (v) Ensure pedestrian crossings are maintained.

175. **Impact from O&M of Cold Storage Facility at Tilottama**. In the operations and maintenance (O&M) phase, the operations of the Cold Storage Facility can impact the environment. The air quality near the facility is impacted by the continuous movement of trucks to and from the facility. The impacts would be from the truck emissions as well as dust that is generated during the truck movements. Also, the operations of the DG sets at the facility will impact the air quality and the noise levels, as well. Moreover, the discarded agricultural produce that may not find its way into the facility, will be discarded at the site which can be an eyesore at first and later the decomposition of these wastes can impact the air quality, as well. Additionally, the operation of the sanitation infrastructure at the facility should be efficient in order to avoid any impact on the surface and groundwater quality in the area. Repair and maintenance of trucks (if any) at the Cold Storage Facility can lead to discharge of oil and other hazardous materials that can impact the surface and groundwater quality.

176. Impact on air quality can be mitigated by ensuring that all trucks that enter the facility are issued Pollution Under Control (PUC) certificate by the relevant agency. Additionally, the roads and the pavement within the facility should be sprayed with water periodically to prevent generation of dust. Impact on noise can be mitigated by appropriate sound-dissipating equipment near the DG sets and also by ensuring that the truck engines are switched off during loading / unloading of the trucks.

177. Impact on Surface and Groundwater quality can be mitigated by managing the solid wastes, discarded agricultural wastes and any maintenance related wastes in an environmentallyfriendly manner. Accordingly, these wastes should be treated at the composting facility proposed within the cold storage facility, and produce will be used as manure. Additionally, the sanitation facilities within the cold storage facility including the Septic Tanks should be operated efficiently as per standard practices and the fecal sludge should be disposed at a pre-identified and approved disposal facility.

178. To maintain the safety of workers and the local community arising from the movement of trucks and cold-storage facility operations, standard operating procedures should be developed and implemented at all levels. Adequate awareness and training should be provided to all facility users, visitors and workers to ensure the safety of workers and the local community. The

mitigation measures for all the impacts arising from the operations of the Cold Storage Facility are the following:

- (i) Prepare standard operating procedures, and ensure that SOPs are followed during operation
- (ii) Train workers and staff in safe and efficient operation, and SOPs
- (iii) Develop and emergency response plan; train workers and staff in emergency procedures, breakdowns
- (iv) Train workers in occupational health and safety, food safety and contamination
- (v) Ensure that all safety equipment, personnel protection equipment is provided and are used properly and are in working conditions
- (vi) Ensure proper maintenance of facilities and amenities like drinking water, sanitation, compost plants
- (vii) Ensure that qualified/trained supervision is available all times
- (viii) Provide necessary first aid, and ensure on-call service with local hospitals; and
- (ix) Ensure road safety, and ensure provisions and maintenance of road safety infrastructure, caution and information boards.

179. **Impact from O&M of New Bus Terminal at Lumbini Sanskrithik:** In the operations and maintenance (O&M) phase, the operations of the New Bus Terminal at the Lumbini Sanskrithik can impact the environment. The air quality near the facility is impacted by the continuous movement of buses to and from the facility. The impacts would be from the bus emissions as well as dust that is generated during the bus movements. Also, the operations of the DG sets at the facility will impact the air quality and the noise levels, as well. Moreover, the solid waste discarded at the site by the bus terminal users which can be an eyesore at first and later the decomposition of these wastes can impact the air quality, as well. Waste may also enter drains / stream leading to blockages. Additionally, the operation of the sunface and groundwater quality in the area. Bus maintenance operations (if any) at the New Bus Terminal can lead to discharge of oil and other hazardous materials that can impact the surface and groundwater quality. Ensure that these works are conducted only in designated places with impervious floods and spill collection systems.

180. Impact on air quality can be mitigated by ensuring that all buses that enter the Bus Terminal are issued Pollution Under Control (PUC) certificate by the relevant agency. Additionally, the roads and the pavement within the Bus Terminal should be sprayed with water periodically to prevent generation of dust. Impact on noise can be mitigated by appropriate sound-dissipating equipment near the DG sets and also by ensuring that the bus engines are switched off during idle time.

181. Impact on Surface and Groundwater quality can be mitigated by managing the solid wastes, and any maintenance related wastes in an environmentally-friendly manner. Accordingly, these wastes should be disposed at a pre-identified and approved landfill facility. Additionally, the sanitation facilities within the cold storage facility including the Septic Tanks should be operated efficiently as per standard practices and the fecal sludge should be disposed at a pre-identified and approved disposed at a pre-identified and approved be disposed at a pre-identified and approved be disposed at a pre-identified and approved be disposed at a pre-identified and approved disposed at a pre-identified a

182. To maintain the safety of workers and the local community arising from the movement of buses and bus-terminal facility operations, standard operating procedures should be developed and implemented at all levels. Adequate awareness and training should be provided to all bus

terminal facility users, visitors and workers to ensure the safety of workers and the local community.

183. To ensure that the environmental impact from the operational phase is at a minimum, the design accommodates adequate parking space for the buses that ply to and from the facility. Also, adequate parking for the visitors to the facility is also provided. Further, design ensures that adequate water and sanitation services and solid waste management services is provided for the users of the facility.

184. **Impact from O&M of New Municipality Office Building at Lumbini Sanskrithik:** In the operations and maintenance (O&M) phase, the operations of the New Municipality Building at the Lumbini Sanskrithik can impact the environment. The air quality near the facility is impacted by the continuous movement of vehicles to and from the facility. The impacts would be from the vehicle emissions as well as dust that is generated during the vehicle movements. Also, the operations of the DG sets at the facility will impact the air quality and the noise levels, as well. Moreover, the solid waste discarded at the site by the users which can be an eyesore at first and later the decomposition of these wastes can impact the air quality, as well. Waste may also enter drains / stream leading to blockages. Additionally, the operation of the sanitation infrastructure at the facility should be efficient in order to avoid any impact on the surface and groundwater quality in the area.

185. To ensure that the environmental impact from the operational phase is at a minimum, the design accommodates adequate parking space for the users and visitors to the facility is also provided. Further, design ensures that adequate water and sanitation services and solid waste management services is provided for the users of the facility.

### E. Cumulative Impacts and Mitigation Measures

186. There are no notable other construction or project activities in the area that would result in cumulative environmental impacts. Direct impacts during construction phase, including, among others, increase in noise levels, fugitive dust, and common air emissions near the construction areas, are temporary in nature and will not result in cumulative adverse impacts to people and environment with the implementation of mitigation measures discussed in this IEE report.

### F. Unanticipated Impacts during Construction and Operation

187. In the event of unanticipated environmental impacts not considered as significant during implementation and not considered in the IEE and EMP, the PCU shall prepare a corresponding time-bound and budgeted corrective action plan acceptable to ADB and ensure that these are implemented by the contractor/s and reported accordingly in environmental monitoring reports to ADB. If unanticipated environmental impacts deemed as significant become apparent during project implementation, the PCU will: (i) inform and seek ADB's advice, wherever necessary; (ii) assess the significance of such unanticipated impacts; (iii) evaluate the options available to address them; and (iv) update the IEE including EMP.

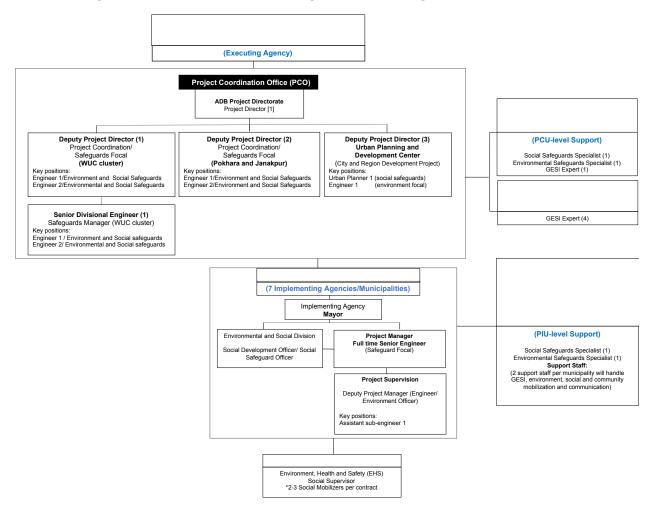
188. This Environmental Management Plan (EMP) has been prepared in accordance with the ADB's Safeguard Policy Statement 2009. This EMP identifies the minimum requirements with regard to the appropriate mitigation, monitoring, inspection and reporting mechanisms that need to be implemented throughout design, construction and operation periods of the project, to avoid, minimize or mitigate the potential environmental impacts identified in the chapter on Anticipated Environmental Impacts and Mitigation Measures of this IEE. This chapter also discusses the institutional arrangement, roles, and responsibilities for the effective implementation of the EMP.

### A. Institutional Arrangement

189. The Ministry of Urban Development through the Department of Urban Development and Building Construction will be the executing agency of the project, which will be supported by the Project Management and Capacity Development Consultant (PMCDC), and Institutional Strengthening and Community Participation Consultant (ISCPC). The PCO will be responsible for the overall management of the project. The municipalities will be the key implementing units of the project. The PIU with the support of the Supervision and Design Consultant (SDC) will be responsible for social safeguards compliance, monitoring, and reporting to ADB.

#### **Safeguards Implementation Arrangement**

190. **Project Coordination Office (PCO).** The PCO will be headed by a Project Director, who will be responsible for the overall project management. The Project Director shall be supported by three Deputy Project Directors (DPDs) – DPD WUC cluster, DPD Pokhara and Janakpur cluster, and DPD for Urban Planning and Development. The PCO will have an environment safeguards officers of engineer rank, who will be responsible for environmental safeguards compliance, planning, and implementation as per the agreed environmental assessment and review framework, IEEs and EMPs prepared consistent with the ADB's SPS and GON rules and regulations. Implementation arrangements for safeguards in implementation in URLIP presented in Figure 3.



# Figure 41: Implementation Arrangement for Safeguard Implementation

191. **Project Coordination Office (PCO).** Roles and responsibilities of PCO (environmental safeguards) are:

- (i) Ensure subprojects comply with the national and local statutory and legal environmental requirements, ADB SPS 2009, EARF and environmental safeguards provisions of the ADB loan covenants;
- (ii) Ensure subprojects conform to exclusion criteria and subproject selection guidelines as stipulated in this EARF;
- (iii) Review and approve the environmental categorization of future subprojects;
- (iv) Engage additional experts (heritage and biodiversity experts) if project conditions warrant such expertise to prepare safeguard documents
- (v) Review and approve subproject IEE reports, including EMPs, and ensure that subproject IEEs and EMPs are updated based on final detailed designs and submit to ADB for review, clearance, and disclosure prior to bid invitation;
- (vi) Ensure that robust chance-find protocol is put in place and implemented properly;
- (vii) Ensure that updated/final IEEs based on final detailed design are provided to the construction contractor prior to start of construction;

- (viii) Ensure that the IEEs including EMPs are updated in case of changes in detailed design that may occur during implementation phase, and submitted to ADB for review, clearance and disclosure;
- (ix) Ensure that IEEs with EMPs are included in bidding documents and civil works contracts;
- Ensure that the requirement for contractors to prepare their respective Health and Safety (H&S) Plans including COVID-19 H&S Plans is included in bidding documents and civil works contracts;
- (xi) Review and approve site-specific EMP (SEMP) of selected contractor;
- (xii) Provide oversight on environmental management aspects of the project, and ensure EMP and SEMP is implemented by contractors;
- (xiii) Establish a system to monitor environmental safeguards of the Project including monitoring the indicators set out in the monitoring plan of the IEE;
- (xiv) Facilitate timely and ensure overall compliance with all national and local government rules and regulations regarding site and environmental permits/clearances/approvals as well as any other environmental requirements as relevant;
- (xv) Review, monitor and evaluate effectiveness with which the EMP, SEMP, and Health and Safety Plan are implemented, and recommend necessary corrective actions to be taken;
- (xvi) With support from PMCDC, consolidate quarterly monitoring reports from the PIUs and submit semi-annual environmental monitoring reports (SEMRs) to ADB;
- (xvii) Ensure availability of budget for safeguards activities;
- (xviii) Ensure adequate awareness campaigns, information disclosure among affected communities and timely disclosure of final IEEs/EMPs and SEMRs, including corrective action plans, if any, in project website and in a form accessible to the public;
- (xix) Address any grievances brought through the grievance redress mechanism (GRM) described in this IEE report in a timely manner;
- (xx) Undertake regular review of safeguards-related loan covenants, and the compliance during project implementation; and
- (xxi) Organize periodic capacity building and training programs on safeguards for stakeholders, PIUs and contractors.

192. **Project Coordination Unit (PCU).** The municipalities will act as the implementing agencies of the project, under the guidance and overall management of the PCO. The roles and responsibilities of the PIU (Environmental Safeguards) are as follows:

- (i) Ensure subprojects comply with the national and local statutory and legal environmental requirements, ADB SPS 2009, EARF and environmental safeguards provisions of the ADB loan covenants;
- (ii) Ensure subprojects location and design confirms with exclusion criteria and subproject selection guidelines as stipulated in this EARF; closely work with design teams to ensure compliance
- (iii) Review subproject IEE reports, including EMPs, and ensure that subproject IEEs and EMPs are updated based on final detailed designs and submit to ADB for review, clearance, and disclosure prior to bid invitation;
- (iv) Ensure compliance with government and ADB requirements on environmental safeguards;
- (v) With support from SDC, review and approve SEMPs prepared by contractor;

- (vi) Conduct regular site visits, including spot checks, to ensure the proper implementation of EMP;
- (vii) Review monthly reports from contractor;
- (viii) Prepare Quarterly Reports on all aspects concerning environmental assessment, management, and monitoring obtain approval from PIU and submit approved reports to the PCU;
- (ix) Address any grievances brought about through the GRM as described in the IEE report in a timely manner; and
- (x) Support all other environmental safeguards-related activities and tasks of the PCU as may be needed.

193. **Project Management and Capacity Development Consultants (PMCDC)**. PMCDC will provide capacity building support on safeguards, and safeguards compliance in line with ADB procedures. PMCDC will appoint an environmental safeguards specialist to carry out all environmental safeguards related tasks and provide support to PCO safeguards team to oversee the implementation of the safeguards framework/safeguards planning documents. The environmental safeguards specialist will guide the safeguards officers at the PCO and shall coordinate with the SDC's Environmental Safeguards Specialist (PIU-support) for carrying out all social safeguards related tasks. The Environmental Safeguards Specialist (PMCDC) will be responsible for carrying out following tasks:

- (i) Support PCU and PIUs in selecting the output 2 components in compliance with subproject selection criteria; ensure that no components falling under exclusion criteria are considered for implementation under the project
- (ii) Screen and categorize output 2 subprojects based on this EARF;
- (iii) Guide PIUs / prepare the initial environmental examination (IEE) reports including environmental management plans (EMPs) based on design of the subprojects and in accordance with ADB SPS and national laws, regulations, policies and guidelines;
- (iv) Advise PCO in engaging additional experts (heritage and biodiversity) where required if the project conditions warrant
- (v) Support PCU/PIU in obtaining clearances and permissions per GON regulations
- (vi) Update/Finalize the IEE report including EMP based on final detailed design of the subproject and in accordance with ADB SPS and national laws, regulations, policies and guidelines;
- (vii) Conduct due diligence of associated facilities and/or audit of existing facilities, if any, during the detailed design phase, as defined in ADB SPS;
- (viii) Conduct of meaningful consultations and ensure issues/concerns/suggestions raised are incorporated in the design and updated/final IEE report;
- (ix) Ensure relevant provisions from the updated/final IEE report and EMP are incorporated in the bid and contract documents;
- (x) Establish grievance redressal mechanism and ensure members of the grievance committee have the necessary capacity to resolve project-related issues/concerns;
- Together with the social safeguard experts, conduct safeguards capacity building to ensure PCU and PIU have the capacity to implement, monitor, and report on implementation of EMP, resettlement plans and indigenous peoples plans (if any); and
- (xii) Monitor implementation of EMP at all work sites, including all potential safeguard issues identified in the safeguard documentation mentioned above;
- (xiii) Monitor any unanticipated environmental risks or impacts that arise during construction, implementation or operation of the subproject that were not

considered in the IEE report and EMP. Prepare corrective action plans and ensure that these are implemented by the contractor and reported accordingly in environmental monitoring reports to ADB; and

(xiv) Undertake all other tasks to ensure the subproject complies with ADB SPS and national environmental laws, rules, and regulations.

194. **Supervision and Design Consultant (SDC).** Two SDCs will be established – (i) the WUC cluster, covering Devdaha, Siddharthnagar, Tilottama, Sainamaina and Lumbini; and (ii) Janakpur. SDCs will be responsible to support the PIU in the implementation and monitoring of safeguards compliance. They will also be responsible to prepare Output 2 designs, prepare safeguards documents in line with the EARF for Output 2 components. The SDCs will be supported by two support staff per municipality who will handle gender, environment and social safeguards, community mobilization, and communication.

195. **Design Supervision Consultant (DSC).** The DSC will support Pokhara municipality in the design and supervision of infrastructure and greens solutions, implementing heritage and cultural improvement plans, and design of tourism infrastructure components. The DSC environmental safeguards specialist will be involved in detailed design and safeguards documents preparation of output 2 components.

- 196. The key environmental safeguards tasks of SDC and DSC include:
  - (i) Work closely with technical teams, and assist PIUs in selecting the output 2 components in compliance with subproject selection criteria; ensure that no components falling under exclusion criteria are considered for implementation under the project
  - (ii) Prepare categorization checklists and assist in categorization of the project output 2 components in respective municipality
  - (iii) Update/Finalize the initial environmental examination (IEE) report including environmental management plans (EMP) based on final detailed design of the subproject and in accordance with ADB SPS and national laws, regulations, policies and guidelines;
  - (iv) Conduct due diligence of associated facilities and/or audit of existing facilities, if any, during the detailed design phase, as defined in ADB SPS;
  - (v) take proactive action to anticipate and avoid delays in implementation;
  - (vi) under the guidance of PMCDC, develop system of indicators to monitor implementation of resettlement activities and ensure corrective actions are undertaken, if and as required;
  - (vii) obtain environmental safeguard related information with the help of field support staff and consolidate them; prepare periodic environmental safeguard monitoring reports;
  - (viii) compile all monitoring inputs at PIU level for quarterly progress reports, for onward transmission to PCU and PMCDC;
  - (ix) assist PIUs in conducting public consultation and disclosure activities related to social safeguards; and
  - (x) actively participate, assist in resolving all grievance redress activities; and support ISCPC in all training and capacity building activities.

197. **Civil Works Contract and Contractor.** The IEE with EMP will form part of bidding and contract documents and verified by PMU. The Contractor will be required to designate an Environment, Health and Safety (EHS) Officer (or equivalent) with relevant qualifications and

adequate experience to ensure implementation of EMP during construction period. Contractor is to carry out all environmental mitigation and monitoring measures outlined in their contract and the IEE. The Contractor will be required to submit to PIU, for review and approval, a SEMP including (i) proposed sites/locations for construction work camps, storage areas, hauling roads, lay down areas, disposal areas for solid and hazardous wastes; (ii) specific mitigation measures following the approved EMP; (iii) monitoring program per EMP; and (iv) budget for SEMP and EMP implementation. No works can commence until SEMP is approved by PIU.

198. Specifically, the Contractor will have the following responsibilities, among others that will be included in the bid and contract documents.

- (i) Ensure that the infrastructure development works are carried out in an environmentally friendly manner, minimizing environmental impacts while ensuring the health and safety of all its workers and the minimizing disturbance to the surrounding environment and communities;
- (ii) Consideration of ADB SPS, national regulations and the EMP during bid preparation and cost estimation;
- (iii) Appoint a full time EHS Officer with relevant qualifications and adequate experience to carryout responsibilities for complying with the ADB SPS requirements, national regulations and the EMP. The officer/staff must have a clear term of reference and responsibilities to ensure proper management of environmental issues;
- (iv) Ensure regular reporting to the PIU on work progress and alert management on any potential issues or delays;
- Strictly follow COVID 19 protocols and other COVID-19 related instructions issued by the GoN at all construction sites and campsites and provide periodic reports to PIU on its compliance;
- (vi) Obtain the necessary permits and clearances, if any is required for the contractor, to implement the subproject;
- (vii) Ensure that all worker recruitment and OHS requirements are complied with;
- (viii) Take necessary corrective action to rectify any non-conformance, including actions related to grievances;
- (ix) Institute an emergency plan for natural calamities/disasters and accidents at the site; and
- (x) Follow chance finds procedures to discovery of any physical cultural artifact.

199. A copy of the EMP/approved SEMP will be kept on-site during the construction period at all times. Non-compliance with, or any deviation from, the conditions set out in the EMP/SEMP constitutes a failure in compliance and will require corrective actions.

200. PCU will ensure that bidding and contract documents include specific provisions requiring contractors to comply with: (i) all applicable labor laws and core labor standards on (a) prohibition of child labor as defined in national legislation for construction and maintenance activities; (b) equal pay for equal work of equal value regardless of gender, ethnicity, or caste; and (c) elimination of forced labor; and with (ii) the requirement to disseminate information on sexually transmitted diseases, including HIV/AIDS, to employees and local communities surrounding the proposed project sites

## B. Environmental Management Plan (EMP)

201. The EMP is necessary on the grounds that it will manage the environment by offsetting the negative impacts with possible mitigation measures and enhancing the positive impacts within the allocated fund from the project. Thus, the main objectives of the EMP for the construction of the access road project are:

- (i) Define the responsibilities of the project proponents in accordance with all project phases viz., (design, pre-construction, construction and operation);
- (ii) Facilitate the implementation of the mitigation measures by providing the technical details of each project impact, and proposing an implementation schedule of the proposed mitigation measures;
- (iii) Define a monitoring mechanism and identify monitoring parameters to ensure that all proposed mitigation measures are completely and effectively implemented;
- (iv) Identify training requirements at various levels and provide a plan for the implementation of training sessions;
- (v) Identify the resources required to implement the EMP and outline corresponding financing arrangements; and providing a cost estimate for all proposed EMP actions.

202. The Environmental Management Plan (EMP) Matrix for Construction Phase and applicable to all project components is presented in Table 35, Table 36 and 37, provides the EMP Matrix for Operational Phase to cover (i) Road and Drains in all municipalities and (ii) Construction of Cold Storage Facility at Tilottama and Bus Terminal at Lumbini Sanskrithik, respectively.

| Parameter                          | Environmental  | nental Mitigation Measures  | Institutional Responsibility |                            |
|------------------------------------|--|---|------------------------------|----------------------------|
|                                    | Impacts  |   | Implementation               | Monitoring/<br>Supervision |
| 1. Design phase                    |  |   |                              |                            |
| Design of<br>project<br>components | Improper design<br>leading to safety,<br>environmental<br>pollution and health<br>concerns during<br>operation phase | <ul> <li>Ensure that technical design of all the components (roads, drains, footpath, cold storage, municipal building and bus terminal will follow the relevant national planning and design guidelines.</li> <li>Ensure that road designs comply with the applicable standards to meet the needs of the road users, keeping in view the road function, type and volume of traffic, potential traffic hazards and safety, environment impacts, aesthetics as well as convenience of the road users</li> <li>Ensure that roads are designed with traffic control and safety measures commensurate with the traffic. These include road markings ensuring consistency, clarity, and sufficiency; facilities for pedestrians to cross are ensured by road markings; traffic signs (mandatory/regulatory signs, cautionary/warning signs and informatory signs); road delineators; lighting, etc.,</li> </ul>  | PIU, DSC                     | PCU, PMCDC                 |
| Impacts to Local<br>hydrology      | Local waterlogging<br>problems and<br>obstruction of natural<br>water flows in the<br>vicinity                       | <ul> <li>Detailed assessment of the micro-hydrology and topography of the project site;</li> <li>Design the roads according to the slope and elevation relative to the water bodies that may exist in the area; ensure that necessary cross drainage structures are provided to avoid water logging or flooding</li> <li>Provide the appropriate design of drains for road stretches that do not have existing drainage or where persistent flooding has been recorded;</li> <li>Plan and design the facilities at the New Municipality Building at Lumbini and Cold Storage Facility at Tilottama in a way that would prevent flooding during rainfall events</li> <li>Ensure proper site protection measures at Municipal building to safeguard against heavy floods in Telar river and to avoid flooding / water logging</li> <li>Accommodate existing drainage lines within the layout design to ensure uninterrupted flow; provide peripheral</li> </ul> | PIU, DSC                     | PCU, PMCDC                 |

Table 35: Environmental Management Plan Matrix (Construction Phase) – Applicable for all Project Components

| Parameter   | Environmental   | Mitigation Measures  | Institutional Responsibility |                            |
|---|---|--|------------------------------|----------------------------|
|   | Impacts   |  | Implementation               | Monitoring/<br>Supervision |
|   |   | <ul> <li>drains to carry the runoff from upstream areas where required to avoid flooding / water logging;</li> <li>No facilities such fuel, oil, lubricant stores, or maintenance facilities, garage should be located close to the drain</li> </ul>   |                              |                            |
| Impacts to Local<br>hydrology –<br>proposed bus<br>terminal<br>building | Low-lying site along a<br>drainage channel –<br>risk of flooding and<br>water logging | <ul> <li>Conduct detailed assessment of the micro hydrology and topography of the bus terminal site and surrounding area during the detailed design</li> <li>Design proper drainage system for the bus terminal site and surroundings low land that drains into existing channel drain to ensure that there is no flooding or water logging during rains.</li> <li>avoid changing the alignment of drainage channel as far as possible by channelizing and accommodating within the site</li> <li>In unavoidable cases, ensure the realignment is minor and do not affect the flow through existing culvert</li> <li>Obtain prior permission from Canal authority / Irrigation Department for realignment and channelizing the drain within the site</li> <li>Ensure that drainage system is designed with adequate capacity duly account to the climate change risks; liaison with Canal authority / irrigation department and design the drainage channel appropriately.</li> <li>Design peripheral/lateral drains and cross drainage works (such as additional culverts) as required to ensure that elevated bus terminal area do not block the free flow from surrounding areas into existing culvert</li> </ul> | PIU, DSC                     | PCU, PMCDC                 |

| Parameter  | Environmental  |  | Institutional Responsibility |                            |
|--|--|--|------------------------------|----------------------------|
|  | Impacts  |  | Implementation               | Monitoring/<br>Supervision |
| Damage /<br>Disturbance of<br>private and<br>common<br>properties and<br>physical cultural<br>resources. | Disturbance of private<br>and common<br>properties (such as<br>ramps, drainage,<br>boundary walls,<br>houses, soak well,<br>lamp post), and<br>physical cultural<br>resources such as<br>graveyards and<br>places of worship will<br>be avoided. | <ul> <li>Consult with Lubmini WHS and museum authorities and tourist agencies prior to scheduling of works</li> <li>Ensure that all works are confined to existing roads right-of-way (ROWs).</li> <li>For small local temples of recent origin located within the ROW, as far as possible ensure no relocation by appropriate design; if relocation is needed conduct further meaningful consultation with stakeholders and take mitigation measures accordingly including reconstruction in nearby land.</li> <li>ensure implementation of construction phase EMP to avoid disturbance / damage to common properly resources and PCRs.</li> </ul>                  | PIU, DSC                     | PCU, PMCDC                 |
| Chance Finds   | Damage to<br>archeological items /<br>PCRs   | <ul> <li>Strictly follow the protocol by coordinating immediately with PIU and Nepal Department of Archaeology for any suspicion of chance finds during excavation works;</li> <li>Create awareness among workers, supervisors and engineers about the chance finds during excavation work;</li> <li>Stop work immediately to allow further investigation if any finds are suspected; and</li> <li>Inform the Nepal Department of Archaeology if a find is suspected and take any action they require to ensure its removal or protection in-situ;</li> <li>Follow the written instructions of Nepal Department of Archaeology for continuation of works.</li> </ul> | PIU, DSC                     | PCU, PMCDC                 |
| Impact on<br>Forests,<br>Terrestrial Flora<br>and Fauna  | Impact to local<br>biological<br>environment including<br>forests, terrestrial<br>flora and fauna will be<br>avoided.  | <ul> <li>Develop a protocol for workers and staff for working in forest areas and in sites close to Lumbini farmlands, and for workers engaged in site clearance and tree cutting; this should clearly list do's and don't and procedures and reporting mechanism</li> <li>Do not remove trees or clear vegetation outside the actual area of construction; all works, construction material storage/ancillary works shall be confined to the demarcated areas of the road, no movement of workers, vehicles, equipment allowed outside this area</li> </ul>   | PIU, DSC                     | PCU, PMCDC                 |

| Parameter                                  | Environmental   | Mitigation Measures  | Institutional Resp | onsibility                 |
|--|---|--|--------------------|----------------------------|
|  | Impacts   |  | Implementation     | Monitoring/<br>Supervision |
|  |   | <ul> <li>Ensure proper barricading, and measures to prevent entry of wildlife into work area</li> <li>No labour camps or construction facilities, storage areas, shall be established in or within 250 m of forest area; no debris/waste disposed within forest or within 1 km of forests</li> <li>Limit the work to daylight hours only; no works after sunset</li> <li>No workers /personnel shall be confined to the construction area, and shall not enter forest area; it is the contractor responsibility to take necessary precautions &amp; prevent workers removing/damaging trees/vegetation, hunting / harming animals; PMDSC and PIU should strictly monitor and ensure</li> <li>Create awareness among workers on environment, human-wildlife conflicts, safety; workers should be made aware of the wildlife and birds (especially protected species such as Sarus cranes and vultures) present in the local areas; photographs of such species are spotted and do not disturb them in anyway, and immediately report to the supervising engineer and PMC experts to record such events</li> <li>No noisy works shall be conducted, especially during night time.</li> </ul> |                    |                            |
| Impact to Local<br>Vegetation and<br>Trees | Impact to local<br>biological<br>environment including<br>trees, birds and other<br>animals will be<br>avoided. | <ul> <li>Conduct investigation along the proposed road alignment to determine the number and the kind of tree species that would be impacted;</li> <li>Identify the trees that plays a beneficial role to the local environment i.e., those trees that house bird nests or whole foliage is used by animals or protected tree species etc.</li> <li>Conduct meaningful consultations with stakeholders to determine the trees that would need to be protected;</li> <li>Consider alternative and innovative road alignments (that fully complies with design standards) to avoid tree cutting and where tree cutting is unavoidable, appropriate</li> </ul>  | PIU, DSC           | PCU, PMCDC                 |

| Parameter                          | Environmental  | Mitigation Measures   | Institutional Resp |                            |  |
|------------------------------------|--|---|--------------------|----------------------------|--|
|                                    | Impacts  |   | Implementation     | Monitoring/<br>Supervision |  |
|                                    |  | <ul> <li>compensatory afforestation measures should be implemented;</li> <li>Do not cut protected trees such as Simal (<i>Bombax cieba</i>), retain the tree, alter the road alignment /layout of road / drain locally to preserve the trees; and</li> <li>Obtain any necessary approval from appropriate agencies such as Forest Department to implement the Tree Conservation measures for the sub-project.</li> <li>Conduct survey of trees for bird nests prior to cutting, if any active nests, ensure that trees are not disturbed until young birds fly away from the nests, do not cut trees during the breeding season.</li> </ul>   |                    |                            |  |
| Impact of Cold<br>Storage Facility | operational stage<br>impacts such as<br>resource use (energy,<br>refrigerant etc.) that<br>have an impact on<br>environment should<br>be addressed in the<br>design stage. | <ul> <li>Layout plan and design shall ensure that there is no harm or disturbance to Simal tree next adjacent to the proposed cold storage site.</li> <li>Adapt design that will ensure minimum energy use</li> <li>Adapt zero ozone depleting potential (zero-ODP), low global warming potential (low-GWP) and energy efficient technologies for cold storage.</li> <li>Ensure that design and operation minimize energy use</li> <li>Ensure proper safety systems, include fire safety, electrical safety, chemical safety (eg., coolant chemical)</li> <li>Facility design and operation shall confirm to national standards and/or internationally recognized standards</li> <li>Facility should be built and operated with necessary licenses including food safety, fire safety etc.,</li> <li>Develop all necessary amenities and facilities to support safe and efficient operation – power supply, water supply, sanitation, waste management, on-site treatment like septic tanks and soak pits.Ensure design of septic tank and compost facilities prevents infiltration/seepage of contaminants into groundwater.</li> <li>Ensure to designate an area of emergency vehicle / truck maintenance, refueling, repairs etc., and ensure this area is provided with impervious surface, and oil/fuel spill collection system</li> </ul> | PIU, DSC           | PCU, PMCDC                 |  |

| Parameter  | Environmental  | Mitigation Measures  | Institutional Resp | onsibility                 |
|--|--|--|--------------------|----------------------------|
|  | Impacts  |  | Implementation     | Monitoring/<br>Supervision |
| Impact of Cold<br>Storage Facility                             | Operational stage<br>impacts such as<br>resource use,<br>pollution, generation<br>of wastes, etc., that<br>have an impact on<br>environment should<br>be addressed in the<br>design stage. | <ul> <li>Avoid / minimize tree cutting by integrating the existing trees in the layout plans as far as possible; plan trees and create green areas within the facility to the extent possible</li> <li>Adapt energy efficient design;</li> <li>Follow local building bylaws in planning and design, ensure all necessary clearances and approvals</li> <li>Develop facility with all necessary amenities like drinking water, sanitation, segregated solid waste management, etc.,</li> <li>Ensure that areas designed for vehicle / bus emergency maintenance (garage), refuelling, repairs etc are provided with impervious surface, and oil/fuel spill collection system; train staff, mechanics, drivers etc., in safe operations</li> <li>Ensure that wastewater outlets of washrooms and toilets are connected to a on-site treatment system such as septic tank and soak pit for treatment and safe disposal; ensure that septic tank is designed water tight to avoid seepage into groundwater; ensure that location of septic tank is at least 50 m away from nearest well</li> <li>Ensure that collected solid waste is disposed properly</li> </ul> | PIU, DSC           | PCU, PMCDC                 |
| 2. Pre-Construct   | tion Phase   |  |                    |                            |
| Consents,<br>permits and<br>clearances                         | Failure to obtain<br>necessary consents,<br>permits, and<br>clearances can result<br>in design revisions<br>and/or stoppage of<br>the Works.   | <ul> <li>All necessary local clearances and no objection certificates will be obtained prior to award of contract.</li> <li>Environmental clearance will be obtained prior to award of contract.</li> </ul>  | PCU, PIU,<br>PMCDC | EA, ADB                    |
| Integration of<br>EMP in bidding<br>documents and<br>contracts | Lack of awareness by<br>contractors on ADB<br>SPS requirements<br>may result in<br>insufficient budget<br>and non-   | <ul> <li>The PCU will incorporate the costs of implementing OHS and the EMP as well as specific provisions requiring contractors to comply with all other conditions required by ADB into the bidding and contract document.</li> <li>Once the Contractor is selected, the PCU/PIU with support from PMCDC will inform contractors of their responsibilities in EMP implementation, in compliance</li> </ul>   | PCU, PMCDC         | EA, ADB                    |

| Parameter   | Environmental  | Mitigation Measures  | Institutional Resp | onsibility                 |
|---|--|--|--------------------|----------------------------|
|   | Impacts  |  | Implementation     | Monitoring/<br>Supervision |
|   | implementation of EMP  | with ADB and government requirements, self -monitoring and reporting procedures.   |                    |                            |
| EMP<br>Implementation<br>Training                                 | If the contractors and<br>construction<br>supervision engineers<br>are not aware about<br>the requirements of<br>this EMP, the project<br>may not proceed and<br>comply with ADB and<br>GoN environmental<br>policies. | <ul> <li>The PCU, PIU and contractors will be required to undergo<br/>training on EMP implementation.</li> </ul>   | PCU, PIU,<br>PMCDC | EA, ADB                    |
| Updating of IEE   | IEE and EMP out of<br>date due to changing<br>conditions or design   | • The PCU shall update the IEE in case of change in design/based on the final detailed design and submit the same for review and clearance of ADB.   | PCU, PMCDC         | EA, ADB                    |
| Community<br>Awareness on<br>Project<br>Activities and<br>Impacts | Lack of community<br>awareness on project<br>activities may result in<br>potential community<br>health and safety<br>concerns and<br>complaints.   | <ul> <li>Before the start of project construction, a meaningful consultation with the affected communities will be conducted. This meaningful consultation will aim to engage community stakeholders, listen to their views, and try to come to a common understanding about the need for an improved drainage system and the sacrifices that need to be made to achieve it. To aid in the consultation process, it is important that the community should be made aware of the details of project activities. Important information to be disseminated to the people are, among others, the following:</li> <li>Overview and objectives of the proposed project;</li> <li>Preliminary and/or final detailed design of proposed project components;</li> <li>Potential environmental and social impacts (positive and negative) of the project, and the proposed mitigation measures for the perceived negative impacts; and</li> <li>Grievance redress mechanism and contact details of the project.</li> </ul> | PIU, Contractor    | PCU, PMCDC                 |

| Parameter                 | Environmental                             | Environmental Mitigation Measures  | Institutional Responsibility |                            |
|---------------------------|---|--|------------------------------|----------------------------|
|                           | Impacts                                   |  | Implementation               | Monitoring/<br>Supervision |
| Construction<br>schedule  | Impact on tourism<br>activities           | • Schedule road works close to the Lumbini heritage area in consultation with museum authorities and traffic police; works that may affect the tourist places shall not be conducted during the tourist season   | PIU, Contractor              | PCU, PMCDC                 |
| Construction<br>materials | Impacts due to mining<br>and borrow areas | <ul> <li>Reuse the excavated soils and road material as much as possible in the construction and raising ground, and minimize the need for new material. Lumbini and Tilottama municipalities /PIUs to coordinated with other construction works/projects in the respective areas to source the excess soil</li> <li>If new material is needed, use only the existing material sources and borrow areas permitted by government(DOMG)</li> <li>Avoid creation of new borrow areas as much as possible, in unavoidable cases, obtain all permissions and clearances, including conduct of environmental assessment studies and obtaining environmental clearances</li> <li>Ensure that borrow areas are not located in environmentally sensitive areas; conduct baseline assessment prior to selecting a site</li> <li>Prepare borrow area management plan and implement</li> <li>Verify suitability of all material sources and obtain approval of PIU;</li> <li>Ensure that the loading and unloading of the materials and the transportation of the materials from source to construction site does not cause impact on health and safety of the workers and the community; and</li> <li>Submit to PIU on a monthly basis documentation of sources of materials. If contractor is purchasing ready mix concrete, asphalt/macadam and aggregates from third party, contractor will ensure that all the parties/ suppliers necessary clearances and permission as per the Nepal law and will provide the documentary evidence to PIU/consultants.</li> </ul> | PIU, Contractor              | PCU, PMCDC                 |

| Parameter                           | Environmental   | Mitigation Measures  | Institutional Responsibility |                            |
|-------------------------------------|---|--|------------------------------|----------------------------|
|                                     | Impacts   |  | Implementation               | Monitoring/<br>Supervision |
| Construction<br>Planning            | Inadequate planning<br>could lead to non-<br>implementation of<br>EMP during the<br>construction phase<br>and result in<br>significant<br>environmental<br>impacts leading to<br>non-compliance with<br>ADB's environmental<br>safeguard<br>requirements. | <ul> <li>Appoint an Environmental Health and Safety (EHS) Supervisor;</li> <li>Develop a Site-Specific Environmental Management Plan (SEMP) and get it approved from the Client;</li> <li>Conduct training on the rationale for and implementation of the SEMP and EMP to enhance general understanding and clarify responsibilities regarding implementation, including monitoring and reporting, must also be provided to relevant staff of contractors;</li> <li>While the locations of all project components have been finalized, the locations of labour campsites, batching plant site etc. have not been finalized. The Contractor should select the locations in consultation with local municipalities and get the approval of PCU and PIU. All necessary infrastructure should be provided at the facility for effectively operating the infrastructure during the construction period;</li> <li>The Contractor will be required to submit to PCU, for review and approval, a SEMP including (a) proposed sites/locations for construction work camps, storage areas, hauling roads, lay down areas, disposal areas for solid and hazardous wastes, (b) specific mitigation measures following the approved EMP; (c) monitoring program as per EMP; and (d) budget for SEMP implementation. No works can commence prior to approval of SEMP. The SEMP will include the following: (i) Construction Compound Management Plan; (ii) Construction Health and Safety Plan (including COVID-19 H&amp;S guidance); and (iii) Emergency Incident Response Plan.</li> </ul> | Contractor                   | DSC, PIU,<br>PMCDC, PCU    |
| Disruption of<br>Existing Utilities | Disruption of<br>infrastructure and<br>services   | <ul> <li>conduct investigation at site to determine all the existing utilities that will likely be disturbed during construction phase;</li> <li>all underground utilities should be marked prior to any construction works to be taken up at the locations; and</li> <li>coordinate with agencies responsible for the maintenance of the utilities and formulate a plan to</li> </ul>   | Contractor                   | PCU, PMCDC                 |

| Parameter            | Environmental   | Mitigation Measures   | Institutional Resp | onsibility                 |
|----------------------|---|---|--------------------|----------------------------|
|                      | Impacts   |   | Implementation     | Monitoring/<br>Supervision |
|                      |   | minimize disruption of services during construction<br>phase. The plan must be formulated in coordination with<br>PCU and stakeholders at the site. Where required, the<br>responsible agency shall be requested by PIU to carry out<br>the necessary works at the time required and at cost of<br>the subproject.  |                    |                            |
| Excavation<br>Works  | Excavations may<br>affect local drainage<br>patterns if surface and<br>groundwater collect in<br>voids as they are<br>being dug.  | <ul> <li>All excavations shall be done to the minimum dimension as required for safety and working facility.</li> <li>Excavations should be carried out after identifying the location of all utilities that exist along the project area;</li> <li>The excavation shall be executed in such manner, that the contractor does not damage or interfere with existing services or structures. If damage or interference is so caused, the contractor shall make arrangements with the supply and/or building owner to execute the repairs at the contractor's own cost.</li> <li>Explore working on off-peak hours or night on busy road sections with prior permission and proper lighting and safety measures, however, no noisy works shall be conducted during night;</li> <li>Road drains and channels shall be kept free from obstructions at all times.</li> <li>Excavated areas should be sufficiently demarcated so as not to affect the health and safety of workers and the people using the road alignment for their daily activities.</li> </ul> | Contractor         | DSC, PIU,<br>PMCDC, PCU    |
| Tree<br>Conservation | There are 226 trees<br>belonging to various<br>species along road<br>alignment which may<br>be affected by the<br>road construction/<br>improvement. Out of<br>these 170 trees may<br>be impacted by the<br>project activities. | <ul> <li>The first priority is to avoid cutting of trees through changes in design and road alignments. This is in particular important when the tree species is protected or considered sacred by the community and / or houses nests for birds;</li> <li>Don not cut protected trees such as Simal (<i>Bombax cieba</i>) retain the tree / alter the alignment / layout of road / drain locally to preserve the trees;</li> <li>after the finalization of the designs and layout of the project components, the trees within proposed construction areas will be marked;</li> </ul>   | Contractor         | DSC, PIU,<br>PMCDC, PCU    |

| Parameter                        | Environmental   | Mitigation Measures  | Institutional Responsibility |                            |
|----------------------------------|---|--|------------------------------|----------------------------|
|                                  | Impacts   |  | Implementation               | Monitoring/<br>Supervision |
|                                  |   | <ul> <li>trees within area required for construction will be felled after prior approval;</li> <li>replacement of the tree shall be undertaken by project office PIU at the replacement ratio of ten trees for every tree that is cut (i.e., 1:10 ratio) Indigenous/native species will be preferred in tree planting;</li> <li>only trees that will require removal within the proposed construction areas of the sites will be cut; and</li> <li>For trees that will not be cut, take all precautions to protect them from any damage from construction activities.</li> <li>Conduct survey of trees for bird nests prior to cutting, if any active nests, ensure that trees are not disturbed until young birds fly away from the nests, do not cut trees during the breeding season;</li> <li>Prevent workers from removing / damaging any other flora and fauna found in the project vicinity; and</li> <li>Prohibit employees and workers from poaching animals and cutting of trees for firewood in the vicinity of the construction site.</li> </ul> |                              |                            |
| Excavated<br>Earth<br>Management | Excavation during<br>construction will<br>generate loose soil<br>which can be carried<br>through surface run-<br>off during a rainfall. | <ul> <li>The Contractor shall plan his works to minimize surface excavation works during the rainy season where practicable.</li> <li>Precautions to be taken at any time of year when rainstorms are likely, actions to be taken when a rainstorm is imminent or forecast, and actions to be taken during or after rainstorms shall be developed by the Contractor.</li> <li>The earthwork sites where exposed land surface is vulnerable to runoff shall be consolidated and/or covered.</li> <li>Channels, earth bunds, netting, tarpaulin and or sandbag barriers shall be used on site to manage surface water runoff and minimize erosion.</li> <li>The overall slope of the works areas and construction yards shall be kept to a minimum to reduce the erosive potential of surface water flows.</li> </ul>  | Contractor                   | DSC, PIU,<br>PMCDC, PCU    |

| Parameter                             | Environmental  | Mitigation Measures  | Institutional Resp | onsibility                 |
|---------------------------------------|--|--|--------------------|----------------------------|
|                                       | Impacts  |  | Implementation     | Monitoring/<br>Supervision |
|                                       |  | <ul> <li>Monitor groundwater quality that could exist close to the<br/>working areas to ensure compliance.</li> </ul>  |                    |                            |
| Impact on<br>Surface Water<br>Quality | Silt-laden run-off from<br>stockpiled materials,<br>solid wastes and<br>domestic wastewater<br>from the construction<br>camp, and leaks from<br>chemical storage<br>areas and<br>machineries may<br>contaminate or result<br>in water pollution if<br>disposed or<br>discharged to nearby<br>receiving bodies of<br>water. | <ul> <li>Provision of temporary sedimentation canal and/or silt traps along construction areas, particularly alignments that are adjacent to receiving bodies of water or canals</li> <li>The measures to address soil erosion at the proposed facilities will consist of measures as per design, or as directed by the PMCDC to control soil erosion, sedimentation, and water pollution. All temporary sedimentation, pollution control works, and maintenance thereof will be deemed incidental to the earthwork or other items of work.</li> <li>All temporary discharge points shall be located, designed and constructed in a manner that will minimize erosion in the receiving channels.</li> <li>Ensure proper compaction of refilled soil and there shall not be any loose soil particles on the top; the material shall be refilled in layers and compacted properly layer by layer.</li> <li>Use surplus soil for beneficial purposes such as in any other construction activities, or to raise the level of low-lying areas.</li> <li>Avoid scheduling of excavation work during the monsoon season.</li> <li>Confine construction area including the material storage (sand and aggregate) so that runoff will not enter the site.</li> <li>Ensure that drains are not blocked with excavated soil</li> <li>Stockyards at least 50 meters (m) away from watercourses.</li> <li>Fuel and other petroleum products stored at storage areas away from water drainage and protected by impermeable lining and bunded110%.</li> <li>Effective maintenance of machinery and vehicles to avoid leakages;</li> <li>For effluents from workplace, camps, and offices, provide treatment arrangements such as retention ponds and</li> </ul> |                    | DSC, PIU,<br>PMCDC, PCU    |

| Parameter                | Environmental<br>Impacts  | Mitigation Measures  | Institutional Responsibility |                            |
|--------------------------|---|--|------------------------------|----------------------------|
|                          |   |  | Implementation               | Monitoring/<br>Supervision |
|                          |   | <ul> <li>septic tanks which should be incorporated in the facility designs. A sewage management plan has to be prepared by the contractor and agreed with the PMCDC.</li> <li>Solid Waste Management, as detailed in the SEMP, should be implemented throughout the construction period;</li> <li>Monitor water quality according to the environmental monitoring plan.</li> </ul>   |                              |                            |
| Impact on<br>Groundwater | Increased<br>groundwater demand<br>for construction and<br>consumption use can<br>deplete the<br>Groundwater Table;<br>Unscientific Solid<br>Waste and<br>Construction Waste<br>Disposal can lead to<br>contamination of<br>ground water, | <ul> <li>Use groundwater resources judiciously and as per the approved Groundwater Management Plan defined in the SEMP;</li> <li>All tube wells, test holes, monitoring wells that are no longer in use or needed shall be properly decommissioned;</li> <li>Storage of lubricants and fuel at least 50m from water bodies and in double-hulled tanks;</li> <li>Effective maintenance of machinery and vehicles to avoid leakages;</li> <li>Effective management of solid waste and construction debris as per an approved SEMP;</li> <li>Provide uncontaminated water for dust suppression;</li> <li>Monitor Groundwater Quality according to the Environmental Monitoring Plan.</li> </ul> | Contractor                   | DSC, PIU,<br>PMCDC, PCU    |
| Drainage<br>Management   | Construction material<br>getting into surface<br>run off or uncontrolled<br>disposal may cause<br>drainage congestion,<br>flooding or<br>waterlogging in<br>neighboring areas.  | <ul> <li>The contractor shall adopt a site clearance procedure that separates topsoil and stores it under appropriate conditions for reuse as instructed by the Engineer.</li> <li>Wastes and construction debris will not be disposed in a manner that these would end up in drainage canals.</li> <li>The on-site storage of excessive quantities of unwanted spoil and aggregate materials should be avoided. Where storage is necessary, the Contractor shall ensure heaps and stockpiles are located at sites that they do not permit direct runoff into watercourses and are on land sloping at less than 1.5%.</li> </ul>   | Contractor                   | DSC, PIU,<br>PMCDC, PCU    |

| Parameter                | Environmental   | vironmental Mitigation Measures  | Institutional Responsibility |                            |
|--------------------------|---|--|------------------------------|----------------------------|
|                          | Impacts   |  | Implementation               | Monitoring/<br>Supervision |
|                          |   | <ul> <li>All heaps shall be of a size and stability that will ensure<br/>the risk of mass movement during period of heavy rainfall<br/>is minimized.</li> </ul>  |                              |                            |
| Impact on Air<br>Quality | Construction activities<br>including transport<br>and storage of raw<br>materials will likely<br>create dust and<br>emissions that could<br>deteriorate ambient<br>air quality in the area. | <ul> <li>Take every precaution to reduce the levels of dust at construction sites, and not exceeding the pre-project ambient air quality standards.</li> <li>Fit all heavy equipment and machinery with air pollution control devices that are operating correctly.</li> <li>Construction vehicles must travel at speeds that minimizes dust generation;</li> <li>Reduce dust by spraying water stockpiled soil, excavated materials, and spoils.</li> <li>Cover with tarpaulin vehicles transporting soil and sand.</li> <li>Cover stockpiled construction materials with tarpaulin or plastic sheets.</li> <li>Water spraying to access roads, camp sites and work sites to reduce dust emissions.</li> <li>Machines and vehicles must be regularly examined and maintained to comply with requirements of technical specifications.</li> <li>All vehicles, equipment, and machinery used for construction will be regularly maintained to ensure that pollution emission levels comply with the relevant standards;</li> <li>Repair and maintain access roads, as necessary.</li> <li>prohibit burning firewood in work and labor camps (promote liquified petroleum gas for cooking purposes and electric heater for heating purposes;</li> <li>use vehicles that have government-issued permits and registrations; and</li> <li>prohibit open burning of solid waste.</li> <li>Monitor air quality according to the environmental monitoring plan.</li> </ul> | Contractor                   | DSC, PIU,<br>PMCDC, PCU    |

| Parameter       | Environmental<br>Impacts                                      | •  | Institutional Responsibility |                            |
|-----------------|---|--|------------------------------|----------------------------|
|                 |   |  | Implementation               | Monitoring/<br>Supervision |
| Impact on Noise | Noise generation may<br>disturb nearby<br>sensitive receptors | <ul> <li>Arrive at the construction schedule upon discussion with nearby stakeholders, especially when works are carried out near sensitive receptors such as hospitals, schools, places of worship etc.</li> <li>Install noise barriers between the source and receptor, as necessary;</li> <li>Enclose and locate generators away from sensitive receptors;</li> <li>Start machines and vehicles sequentially rather than all together;</li> <li>spread out the schedule of material, spoil and waste transport;</li> <li>minimize drop heights when loading and unloading coarse aggregates;</li> <li>avoid use of horns unless absolutely necessary;</li> <li>Select electrically powered plant that is quieter than diesel or petrol-driven plant, if interchangeable;</li> <li>Use modern vehicles and machinery with standard adaptations to reduce noise and exhaust emissions, and ensure they are maintained to manufacturers' specifications;</li> <li>Noise-generating equipment must be fitted with silencers.</li> <li>Optimize the use of noisy construction equipment and turn off any equipment if not in use;</li> <li>Regular maintenance of all equipment and vehicles;</li> <li>Stop all construction activities during night;</li> <li>Implement a complaint handling system;</li> <li>Workers should be provided with earmuffs/protective hearing equipment in noise critical areas</li> <li>Place visually clear instructions in areas where noise emissions are significant.</li> </ul> | Contractor                   | DSC, PIU,<br>PMCDC, PCU    |

| Parameter                           | Environmental  | nvironmental Mitigation Measures   |                | Institutional Responsibility |  |
|-------------------------------------|--|--|----------------|------------------------------|--|
|                                     | Impacts  |  | Implementation | Monitoring/<br>Supervision   |  |
| Construction<br>Waste<br>Management | Inadequate<br>management of<br>construction wastes<br>will result in negative<br>impact on the soil,<br>aesthetic beauty of<br>area and workers'<br>health and safety. | <ul> <li>Develop and seek approval for the Construction Waste management Plan as part of the SEMP;</li> <li>Identify and seek approval for the areas where the construction waste could be disposed;</li> <li>The contractors should take every opportunity to reduce the amounts of waste generated and collect recyclable material for processing by local operators.</li> <li>Contractor shall implement waste segregation on site.</li> <li>Receptacles for solid waste should be provided for the use of workers, and their contents should be disposed properly; .</li> <li>Construction waste should also be disposed of in legal local landfills</li> <li>Clean construction waste such as excess soil or rubble should be used in landscaping on site or given to landowners and developers seeking fill material.</li> <li>Waste auditing. The contractor will record the quantity in tons and types of waste and materials leaving site during the construction phase;</li> <li>Waste fuels/oils may be generated from equipment used on-site during construction and may be classified as hazardous waste. Such wastes will be stored in a secure, bunded area on-site prior to collection by relevant parties;</li> </ul> | Contractor     | DSC, PIU,<br>PMCDC, PCU      |  |
| Impact on<br>Aquatic Ecology        | Siltation, chemical<br>spills, improper waste<br>disposal may affect<br>the water quality of<br>nearby canals,<br>ponds/river, and any<br>thriving aquatic<br>species. | <ul> <li>Provide temporary protection at sections near the river/ponds to avoid sliding of soils;</li> <li>Store spoils away from the side of the river/pond;</li> <li>Implement proper storage/disposal of materials, chemicals and waste</li> <li>Implement mitigation measures for excavation, soil erosion and sediment mobilization, surface water pollution, and construction waste generation; and</li> <li>Conduct sampling and analysis of surface water near to the construction sites as part of the Environmental Monitoring Plan.</li> </ul>  | Contractor     | DSC, PIU,<br>PMCDC, PCU      |  |

| Parameter                       | Environmental<br>Impacts   | 6   | Institutional Responsibility |                            |
|---------------------------------|--|---|------------------------------|----------------------------|
|                                 |  |   | Implementation               | Monitoring/<br>Supervision |
| Impact to Traffic<br>and Access | Road rehabilitation<br>works will render<br>some portions of the<br>road unusable at<br>periods of time<br>resulting in traffic<br>congestion and<br>inconveniences to<br>pedestrians and<br>motorists in the<br>vicinity of the affected<br>area. | <ul> <li>Plan roads and drain works minimizing traffic disturbance/blockades; work planning is crucial to minimize the inconvenience to public due to road works; provide diversions / alternative roads where required</li> <li>Schedule road works close to the Lumbini heritage area in consultation with WHS, museum authorities, tourist agencies and traffic police; works that may affect the tourist places shall not be conducted during the tourist season</li> <li>A Site-Specific Traffic Management Plan should be drawn up in consultation with the local community on construction operations and work schedules.;</li> <li>Coordinate with traffic police for temporary road diversions and for provision of traffic aids;</li> <li>Notify public and provide sign boards informing nature and duration of construction works and contact numbers for concerns/complaints;</li> <li>Maintain sufficient access to houses and shopkeepers (commercial establishments) during works; provide proper and safe pedestrian access.</li> <li>Awareness should be built amongst the community on the implementation of the Site-Specific Traffic Management Plan;</li> <li>Emergency response plan must be prepared for any traffic accident during construction and should be included in the SEMP.</li> <li>As necessary, increase workforce for speedy completion;</li> <li>Schedule material deliveries on low pedestrian traffic hours;</li> <li>Restore damaged properties and utilities;</li> <li>Erect and maintain barricades if required;</li> <li>Pedestrian access will be maintained with the use of walking boards. Wheelchair and disabled access shall be maintained.</li> </ul> | Contractor                   | DSC, PIU,<br>PMCDC, PCU    |

| Parameter  | Environmental  | Mitigation Measures  | Institutional Responsibility |                            |
|--|--|--|------------------------------|----------------------------|
|  | Impacts  |  | Implementation               | Monitoring/<br>Supervision |
|  |  | <ul> <li>Surfaced roads shall be subject to road cleaning and<br/>unsurfaced roads to dust suppression, the methodology<br/>and frequency of which shall be included in the SEMP.</li> </ul>   |                              |                            |
| Impact on<br>Socio-Cultural<br>Resources,<br>Tourism and<br>Chance Finds | There are no notified<br>PCR in the sub-<br>project area.<br>However, Lumbini<br>and Devdaha are<br>significant cultural<br>centres of<br>international repute.<br>And, Lumbini is a<br>designated UNESCO<br>Heritage Site. Hence,<br>chances of finding<br>items of archeological<br>importance are high in<br>these two towns. | <ul> <li>Prior to commencement of construction, consult with concerned religious authorities of these temples, nearby people and devotees and explain the work method and duration of proposed works, take their suggestions and comments in scheduling and conducting the works</li> <li>No construction camps (workers accommodation, material / waste / soil storage) should be established within 1 km of the monuments in Lumbini</li> <li>Put in place proper dust and noise control measures</li> <li>Adjacent to religious/social/historical buildings, undertake excavation and construction work in such a way that no structural damage is caused to the structures</li> <li>Schedule and plan works considering the tourist season and tourist areas</li> <li>Observe the local rituals and important dates of festivals, weekly/monthly/annual religious occasions in the religious places and do not make any disturbance/hindrance/obstacles during such time to the religious places</li> <li>Provide proper signage, barricades etc. to protect public and devotees from dangers of construction works.</li> <li>Ensure proper traffic management planning to minimize the disruption to the normal traffic flow in the area and ensure the safety of the people.</li> <li>Clear the work site of unnecessary material, equipment, and debris / surplus soil; do not stock material / soil at the sites</li> <li>Conduct continuous consultations with the local people during the works</li> <li>Strictly follow the protocol by coordinating immediately with PIU and Nepal Department of Archaeology for any suspicion of chance finds during excavation works;</li> </ul> | Contractor                   | DSC, PIU,<br>PMCDC, PCU    |

| Parameter                                 | Environmental   | vironmental Mitigation Measures  | Institutional Responsibility |                            |
|---|---|--|------------------------------|----------------------------|
|   | Impacts   |  | Implementation               | Monitoring/<br>Supervision |
|   |   | <ul> <li>Create awareness among the workers, supervisors and engineers about the chance finds during excavation work;</li> <li>Stop work immediately to allow further investigation if any finds are suspected; and</li> <li>Inform the Nepal Department of Archaeology (NDA) if a find is suspected and take any action they require to ensure its removal or protection in situ</li> <li>Follow the written instructions of DOA for continuation of works .</li> </ul>   |                              |                            |
| Impact on<br>socio-economic<br>activities | Disturbance to<br>economic activities<br>may result from<br>excavation works,<br>stockpiling, the<br>operation of<br>construction vehicles<br>and equipment, and<br>accidental damage to<br>utilities | <ul> <li>Develop the construction schedule in discussions with the community so that movement of construction vehicles can be avoided during school timings, festival times and / or any other local events that would require local communities to travel;</li> <li>Implement Traffic Management Plan in collaboration with local authorities;</li> <li>Where traffic congestion will likely occur, place traffic flagmen during working hours;</li> <li>Avoid full road closures by applying the construction method on section-wise and/or chainage-wise approach during excavation, concreting and/or curing periods;</li> <li>If full road closure is not possible, especially on very narrow roads, ensure that alternate routes are identified and that affected residents and establishments are informed prior to conducting the construction activities;</li> <li>Provide convenient access to pedestrians when works occur in front of residential, commercial or institutional establishments. Examples are planks with handrails that should be provided to cross excavated areas.</li> <li>Provide appropriate compensation to qualified affected people or businesses per approved resettlement plan for the subproject;</li> <li>Manage pumped water from excavations either to drains or drums for later use;</li> <li>Relocate the affected power supply poles, and</li> </ul> | Contractor                   | DSC, PIU,<br>PMCDC, PCU    |

| Parameter                            | Environmental   | ronmental Mitigation Measures  |                | Institutional Responsibility |  |  |
|--------------------------------------|---|--|----------------|------------------------------|--|--|
|                                      | Impacts   |  | Implementation | Monitoring/<br>Supervision   |  |  |
|                                      |   | <ul> <li>Advise the concerned authority during accidental damage to utilities.</li> </ul>  |                |                              |  |  |
| Occupational<br>Health and<br>Safety | Construction activities<br>could create health<br>and safety risks to<br>construction workers | <ul> <li>All relevant provisions of the National Health Care Waste<br/>Management Standards and Operating Procedure-2020<br/>and relevant WHO guidelines will be adhered to,<br/>concerning the provision of adequate measures to avoid<br/>contracting and/or spreading diseases during<br/>construction phase;</li> <li>Follow international best practices on occupational health<br/>and safety such as those in Section 4.2 of World Bank<br/>EHS Guidelines on Construction and Decommissioning<br/>Activities; and EHS Guidelines on Waste Management<br/>Facilities. These practices include recommended<br/>measures to prevent, minimize and control pathogens<br/>from inflicting workers through training and use of<br/>appropriate PPEs, clothing and equipment when working<br/>along the drainage system, and immunization and health<br/>monitoring (e.g. hepatitis B and tetanus).</li> <li>Existing drains may present hazardous working<br/>conditions in some places due to lack of oxygen and<br/>flammable nature of methane emissions which will be<br/>detrimental to the health and safety of workers. Put in<br/>place standard operating procedures with appropriate<br/>equipment, and workers are provided with necessary<br/>training and personnel protection equipment to safeguard<br/>health and safety</li> <li>Follow established occupational health and safety<br/>protocol on emerging infectious diseases such as the<br/>corona virus disease (COVID19).</li> <li>A readily available first aid unit, including an adequate<br/>supply of sterilized dressing material and appliances, will<br/>be provided as per the factory rules. Suitable transport<br/>will be provided to facilitate the transfer of injured or ill<br/>persons to the nearest hospital;</li> </ul> | Contractor     | DSC, PIU,<br>PMCDC, PCU      |  |  |

| Parameter                         | Environmental  | nmental Mitigation Measures  |                | Institutional Responsibility |  |  |
|-----------------------------------|--|--|----------------|------------------------------|--|--|
|                                   | Impacts  |  | Implementation | Monitoring/<br>Supervision   |  |  |
|                                   |  | <ul> <li>Other first aid medical equipment and nursing staff will be made available or arranged on-call;</li> <li>The contractor will, at his own expense, conform to all disease prevention instructions as may be given by PCU/PIU;</li> <li>Provide regular health check-ups, sanitation and hygiene, health care, and control of epidemic diseases to the workforce;</li> <li>The contractor shall provide at cost all labor and materials and construct/install and maintain site safety, hard barricading, flexible green net, signboards, temporary day/light traffic diversions throughout the construction activities according to the specifications and provide personal protective equipment (PPE) to all the laborers working at the construction site;</li> <li>Launch awareness programs concerning human trafficking and the possibility of spread of sexually transmitted diseases (STDs) and HIV/AIDS using brochures, posters, and signboards;</li> <li>Make available first aid kits, ambulance facilities, and fire extinguishers in camp sites, if any;</li> <li>Compensation for the loss of life (a zero tolerance to loss of life policy should be developed and implemented) or</li> </ul> |                | Supervision                  |  |  |
|                                   |  | <ul> <li>for any type of injuries; and</li> <li>Provide adequate insurance to the workers that is current throughout the construction period;</li> <li>Conduct Health and Safety Training periodically and Daily Tool Box Training for all site personnel.</li> </ul>  |                |                              |  |  |
| Community<br>Health and<br>Safety | Construction activities<br>could create health<br>and safety risks to<br>community people. | <ul> <li>Code of conduct for workers should be developed and implemented throughout the construction period;</li> <li>Follow International best practices on community health and safety such as those in Section 4.3 of World Bank Environmental Health and Safety (EHS) Guidelines on Construction and Decommissioning Activities;</li> <li>Follow established community health and safety protocol on emerging infectious diseases such as COVID19.</li> </ul>  | Contractor     | DSC, PIU,<br>PMCDC, PCU      |  |  |

| Parameter  | Environmental   | Mitigation Measures  | Institutional Responsibility |                            |  |
|--|---|--|------------------------------|----------------------------|--|
|  | Impacts   |  | Implementation               | Monitoring/<br>Supervision |  |
|  |   | <ul> <li>Implement measure to prevent proliferation of vectors of diseases at work site;</li> <li>Maintain a complaint logbook in worker's camp and take action promptly of complaints. Follow the established GRM of the overall project (URLIP);</li> <li>Schedule transportation activities by avoiding peak traffic periods;</li> <li>Clean wheels and undercarriage of haul trucks prior to leaving construction site;</li> <li>Educate drivers: limit speed not more than 30 km/h in settlements and avoid use of horn;</li> <li>Earmark parking place for construction equipment and vehicles when idling; no parking shall be allowed on the roads, that may disturb the traffic movement;</li> <li>Provide prior information to local community, temples and other places of worship about work schedules;</li> <li>Noise barriers must be installed in between the construction site and any community locations to reduce the noise level;</li> <li>Provide adequate space and lighting, temporary fences, reflectorized barriers and signages at the work site; and</li> <li>Ensure contractor has staff trained on emergency response.</li> </ul> |                              |                            |  |
| Post-<br>construction<br>clean-up and<br>reinstatement | Construction debris,<br>spoils, and excess<br>construction materials<br>may pose hazards to<br>properties,<br>community and<br>environment if left<br>unattended after<br>construction. | <ul> <li>The contractor will reinstate all working areas and access routes as work proceeds during construction. All plant, equipment, materials, temporary infrastructure and vehicles will be removed at the earliest opportunity and the surface of the ground restored as near as practicable to its original condition. The following generic measures should be taken:</li> <li>Remove all spoils wreckage, rubbish, or temporary structures (such as buildings, shelters, and latrines) which are no longer required;</li> <li>All excavated roads shall be reinstated to original condition;</li> <li>All disrupted utilities restored;</li> </ul>   | Contractor                   | DSC, PIU,<br>PMCDC,<br>PCU |  |

| Parameter | Environmental | Mitigation Measures  | Institutional Responsibility |                            |  |
|-----------|---------------|--|------------------------------|----------------------------|--|
|           | Impacts       |  | Implementation               | Monitoring/<br>Supervision |  |
|           |               | <ul> <li>All affected structures rehabilitated/compensated;</li> <li>The area that previously housed the construction camp is to be checked for spills of substances such as oil, paint, etc. and these shall be cleaned up;</li> <li>All hardened surfaces within the construction camp area shall be ripped;</li> <li>All imported materials removed, and the area shall be top soiled and regressed using guidelines set out in the revegetation specification that forms part of this document;</li> <li>The contractor must arrange the cancellation of all temporary services;</li> <li>Request PIU to report in writing that worksites and camps have been vacated and restored to pre-project conditions before acceptance of work.</li> </ul> |                              |                            |  |

#### Table 36: Environmental Management Plan – Operational Phase – Roads and Drains Component

| Parameter              | Environmental Impacts  | Mitigation Measures | Institutional Responsibility |                             |  |
|------------------------|--|---------------------|------------------------------|-----------------------------|--|
|                        |  |                     | Implementation               | Monitoring /<br>Supervision |  |
| Routine<br>Maintenance | Traffic may be<br>interrupted temporarily<br>but this work will be very<br>small in scale, periodic,<br>and short in duration, so<br>there will be no<br>economic or other<br>implications. Also, the<br>environmental impacts<br>will be much less than<br>those during the<br>construction period. |                     | Respective<br>Municipality   | PCU, DUDBC                  |  |

| Community<br>Safety | Improved roads may<br>give way to faster vehicle<br>speeds which could<br>endanger people and<br>households along the<br>road alignments.<br>Damage in roads may<br>also cause accidents to<br>motorists. | <ul> <li>Conduct regular inspection of the roads to check for damages, and undertake rehabilitation measures for any damages found;</li> <li>Inspect and maintain the integrity of road barriers, especially at critical curves or locations that are prone to vehicular accidents;</li> <li>Inspect and maintain speed limiters such as humps installed on road sections near residential areas, schools, and religious establishments;</li> <li>Inspect and maintain all road signages, including appropriate warning signages at silent zones, and ensure that these are reflectorized and visible even during night time; and</li> <li>Ensure pedestrian crossings are maintained.</li> </ul> | Municipality | PCU, DUDBC |
|---------------------|---|---|--------------|------------|
|---------------------|---|---|--------------|------------|

#### Table 37: Environmental Management Plan – Operational Phase – Cold Storage Facility (Tilottama)

| Parameter             | Environmental Impacts  | Mitigation Measures  | Institutional Respo       | onsibility                  |
|-----------------------|--|--|---------------------------|-----------------------------|
|                       |  |  | Implementation            | Monitoring /<br>Supervision |
| Routine<br>Operations | Operations of the facility<br>will impact the<br>environment and health<br>and safety of workers<br>and local community. | <ul> <li>The O&amp;M of the facilities should be performed as per<br/>Standard Operating Procedures approved by the Asset<br/>Owner and the line Department in the Government;</li> <li>Prepare standard operating procedures, and ensure<br/>that SOPs are followed during operation</li> <li>Train workers and staff in safe and efficient operation,<br/>and SOPs</li> <li>Develop and emergency response plan; train workers<br/>and staff in emergency procedures, breakdowns</li> <li>Train workers in occupational health and safety, food<br/>safety and contamination</li> <li>Ensure that all safety equipment, personnel protection<br/>equipment is provided and are used properly and are in<br/>working conditions</li> <li>Ensure proper maintenance of facilities and amenities<br/>like drinking water, sanitation, compost plants</li> <li>Ensure that qualified/trained supervision is available<br/>all times</li> </ul> | Respective Asset<br>Owner | PCU, DUDBC                  |

| Parameter  | Environmental Impacts  | Mitigation Measures   | Institutional Responsibility |                             |  |
|--|--|---|------------------------------|-----------------------------|--|
|  |  |   | Implementation               | Monitoring /<br>Supervision |  |
|  |  | <ul> <li>Provide necessary first aid, and ensure on-call service with local hospitals; and</li> <li>Ensure road safety, and ensure provisions and maintenance of road safety infrastructure, caution and information boards.</li> </ul>   |                              |                             |  |
| Impact on Air<br>Quality                               | Air quality will be<br>impacted by the<br>operation of trucks /<br>buses as the case may<br>be because of exhaust,<br>dust generation etc.<br>Noise levels will also be<br>impacted because of the<br>operation of DG sets and<br>vehicles at these<br>facilities. | <ul> <li>All vehicles should obtain Pollution Under Control certificate from the relevant line agency;</li> <li>Roads within the facility should be sprayed with water to prevent dust generation;</li> <li>DG sets should be housed in areas with appropriate sound-dissipating equipment nearby</li> </ul>  | Respective Asset<br>Owner    | PCU, DUDBC                  |  |
| Impact on<br>Surface and<br>Ground<br>Water<br>Quality | Inadequate   | <ul> <li>Waste Management should be carried as per an Approval Waste Management Plan;</li> <li>Sanitation Infrastructure should be maintained as per the Standard Operating Procedures;</li> <li>Wastes (including fecal sludge) should be disposed and designated areas and operated as per Standard Operating Procedures;</li> <li>Monitor the Surface and Groundwater at the facilities as well as at the Disposal locations and take mitigation measures if the surface / groundwater is found to be contaminated.</li> </ul> | Respective Asset<br>Owner    | PCU, DUDBC                  |  |

### C. Environmental Monitoring Program

203. Monitoring of mitigation measures during construction is the responsibility of the PIU and PCU, supported by the PMCDC Environmental Specialist. However, monitoring of mitigation measures during operation phase is the responsibility of the Asset Owner. Table 38 and 39 shows the proposed Environmental Monitoring Program for this subproject, which specifies the various monitoring activities, indicating location, frequency of monitoring and responsibility.

|   |                    |                                  | Monitoring Pro  |  |                              |
|---|--------------------|----------------------------------|---|--|------------------------------|
| Activities or Items<br>to Monitor   | Location           | Responsible<br>for<br>Activities | Monitoring<br>Method  | Monitoring<br>Frequency                          | Monitoring<br>Responsibility |
| PRE-CONSTRUCTION  | 1                  |                                  |   |  |                              |
| Secure<br>Environmental<br>Clearance Certificate<br>(ECC) from MoUD                           | PCU office         | PCU,<br>PMCDC                    | Copy of<br>approved ECC   | Before<br>construction<br>activities             | PCU, PMCDC                   |
| IEEs and EMPs are<br>included in bid and<br>contract documents                                | PCU office         | PCU,<br>PMCDC                    | Copies of bid<br>and contract<br>documents  | Before<br>approval<br>tender<br>document         | PCU, PMCDC                   |
| Site-specific EMP<br>(SEMP) submitted by<br>Contractor for<br>approval by PIU                 | PIU office         | Contractor,<br>PIU               | Copy of<br>approved<br>SEMP   | Before<br>construction<br>activities<br>commence | PCU, PMCDC                   |
| Spoil management<br>plan (SMP) submitted<br>by Contractor for<br>approval by PIU              | PIU office         | Contractor,<br>PIU               | Copy of<br>approved SMP   | Before<br>construction<br>activities<br>commence | PCU, PMCDC                   |
| Traffic management<br>plan (TMP) submitted<br>by Contractor for<br>approval by PIU            | PIU office         | Contractor                       | Copy of approved TMP  | Before<br>construction<br>activities<br>commence | PCU, PMCDC                   |
| Secure all other<br>necessary permits<br>and licenses from<br>relevant government<br>agencies |                    | Contractor                       | Copies of<br>permits and<br>licenses  | Before<br>construction<br>activities<br>commence | PCU, PMCDC                   |
| Conduct of baseline<br>ambient air quality<br>and noise level<br>monitoring                   | Subproject<br>site | Contractor                       | Site visits and<br>observations,<br>Contractor<br>records,<br>Results of Air<br>Quality<br>Sampling and<br>Noise Level<br>measurements. | Before<br>construction<br>activities<br>commence | PCU, PIU,<br>PMCDC           |
| Conduct of baseline<br>surface water and<br>ground water quality<br>monitoring                | Subproject<br>site | Contractor                       | Site visits and<br>observations,<br>Contractor<br>records,<br>Results of<br>laboratory<br>analyses                                      | Before<br>construction<br>activities<br>commence | PCU, PIU,<br>PMCDC           |

 Table 38: Environmental Monitoring Program

| Activities or Items<br>to Monitor   | Location                                | Responsible<br>for                | Monitoring<br>Method   | Monitoring<br>Frequency                     | Monitoring<br>Responsibility |
|---|---|-----------------------------------|--|---|------------------------------|
| CONSTRUCTION  |   | Activities                        |  |   |                              |
| Implementation of<br>SEMP; including<br>implementation of<br>community and<br>occupational health<br>and safety measures. | Subproject<br>site                      | Contractor                        | Site visits,<br>Contractor<br>records,   | Weekly or<br>as needed                      | PCU, PIU,<br>PMCDC           |
| Implementation of SMP   | Subproject<br>site                      | Contractor                        | Site visits,<br>Contractor<br>records,   | Weekly or<br>as needed                      | PIU, PMCDC                   |
| Implementation of TMP   | Subproject<br>site                      | Contractor                        | Site visits,<br>Contractor<br>records,   | Weekly or<br>as needed                      | PIU, PMCDC                   |
| Tree Removal and Replacement  | Subproject<br>site and<br>planting site | Contractor                        | Site visits,<br>Contractor<br>records,   | Monthly, or as needed                       | PCU, PIU,<br>PMCDC           |
| Conduct of ambient<br>air quality and noise<br>level monitoring   | Subproject<br>site                      | Contractor                        | Site visits and<br>observations,<br>Contractor<br>records,<br>Results of<br>laboratory<br>analyses,<br>Results of<br>noise level<br>measurements | Quarterly or<br>as needed                   | PCU, PIU,<br>PMCDC           |
| Conduct of surface<br>water quality<br>monitoring   | Subproject<br>site                      | Contractor                        | Site visits and<br>observations,<br>Contractor<br>records,<br>Results of<br>laboratory<br>analyses   | At least<br>semi-<br>annual or as<br>needed | PCU, PIU,<br>PMCDC           |
| Develop and apply<br>archaeological<br>protocol to protect<br>chance finds  | Subproject<br>site                      | Contractor,<br>PCU, PIU,<br>PMCDC | Contractor<br>records  | Once until<br>protocol is<br>approved       | PCU, PIU,<br>PMCDC           |
| Provide EHS training for all personnel  | Subproject<br>site                      | Contractor                        | Contractor<br>records;<br>Interviews to<br>workers   | Monthly                                     | PIU, PMCDC                   |
| Keep accident reports and records   | Subproject<br>site                      | Contractor                        | Contractor<br>records;<br>Interviews to<br>workers and<br>community<br>people  | Monthly                                     | PIU, PMCDC                   |
| Employ workforce<br>from communities<br>near sites  | Subproject<br>site                      | Contractor                        | Contractor<br>records  | Monthly                                     | PIU, PMCDC                   |

| Activities or Items<br>to Monitor                          | Location                  | Responsible<br>for<br>Activities | Monitoring<br>Method                                | Monitoring<br>Frequency | Monitoring<br>Responsibility |
|--|---------------------------|----------------------------------|---|-------------------------|------------------------------|
| Implementation of<br>EHS measures at<br>construction camps | Construction<br>camp site | Contractor                       | Site visits;<br>Interviews to<br>workers at<br>camp | Monthly                 | PIU, PMCDC                   |

#### Table 39: Environmental Monitoring Plan (Sampling & Analysis)

| Monitoring                  | Monitoring  | Monitoring   |   |                | Cost & Source  |
|-----------------------------|---|--|---|----------------|--|
| field                       | location  | parameters   | Frequency   | Responsibility | of Funds   |
| Ambient air<br>quality      | 5 locations –<br>selected for<br>each sampling<br>program<br>depending on<br>the active<br>construction<br>sites at the time<br>of the sampling<br>program  | PM10, PM2.5,<br>NO2, SO2, CO   | Once before<br>start of<br>construction<br>and quarterly<br>(yearly 4-<br>times) during<br>construction | Contractor     | Cost for<br>implementation<br>of monitoring<br>measures<br>responsibility of<br>contractor |
| Ambient<br>noise            | 5 locations –<br>selected for<br>each sampling<br>program<br>depending on<br>the active<br>construction<br>sites at the time<br>of the sampling<br>program. | Day time and<br>night time<br>noise levels   | Once before<br>start of<br>construction<br>and quarterly<br>(yearly 4-<br>times) during<br>construction | Contractor     | Cost for<br>implementation<br>of monitoring<br>measures<br>responsibility of<br>contractor |
| Surface<br>water<br>quality | 5 locations -<br>selected for<br>each sampling<br>program<br>depending on<br>the active<br>construction site<br>at the time of the<br>sampling<br>program   | pH, Oil &<br>grease, Cl, F,<br>NO3, TC, FC,<br>Hardness,<br>Turbidity BOD,<br>COD, DO,<br>Total Alkalinity | Once before<br>start of<br>construction<br>and quarterly<br>(yearly 4-<br>times) during<br>construction | Contractor     | Cost for<br>implementation<br>of monitoring<br>measures<br>responsibility of<br>contractor |

#### D. Capacity Development Training

204. The PMCDC Environment Specialist will be responsible for training the PCU, PIU and contractors. Training modules will need to cover safeguards awareness and management in accordance with both ADB and government requirements as specified below.

- (i) sensitization on ADB's safeguard policy on environment;
- (ii) introduction to environment and environmental considerations in urban infrastructures;
- (iii) review of IEEs and integration into the project detailed design;
- (iv) improved coordination within nodal departments; and
- (v) monitoring and reporting system. The contractors will be required to conduct environmental awareness and orientation of workers prior to deployment to work sites.

205. **Methodology**. Capacity building activities will be achieved through combination of practical methodologies available such as lecture and workshop training by experts, on-the-job training and mentoring, and continuing team meetings and exercises. The PMCDC Environment Specialist will spearhead the designing of specific programs appropriate for the target participants or stakeholders, including the execution of these programs during the different implementation phases of the URLIP, which includes the subproject. Pre-training and post-training assessment will be an integral part of the overall program to measure its effectiveness, and identify any other needed interventions to improve effectiveness, if necessary.

206. As fundamental component for the capacity building program, basic lectures and seminar training sessions will be provided by the PMCDC Environment Specialist to strengthen the awareness of project stakeholders on the requirements of ADB SPS and government environmental laws, rules and regulations. Modules will be prepared and customized based on the skills set and needs of the different stakeholders. The entire training will cover basic principles of environmental assessment and management mitigation plans and programs, implementation techniques, monitoring methods and tools. A proposed lecture and seminar training program along with the frequency of sessions is presented in the following table.

| ltems          | Pre-construction   | Constructi  | on                                     |
|----------------|--|---|--|
| Training Title | Orientation workshop   | Orientation program/ workshop<br>for contractors and supervisory<br>staff   | Experiences and best practices sharing |
| Purpose        | To make the participants<br>aware of the<br>environmental safeguard<br>requirements of ADB and<br>Government of Nepal and<br>how the project will meet<br>these requirements | To build the capacity of the staff<br>for effective implementation of<br>the designed<br>EMPs aimed at meeting the<br>environmental safeguard<br>compliance of ADB and<br>Government of Nepal | Improving<br>implementation of<br>EMP  |

#### Table 40: Sample Lecture and Seminar Training Program for Environmental Management

| Items        | Pre-construction  | Constructi   | on  |
|--------------|---|--|---|
| Contents     | Module 1: Orientation<br>ADB Safeguards Policy<br>Statement<br>Government of Nepal<br>Environmental Laws and<br>Regulations Module 2:<br>Environmental<br>Assessment Process<br>ADB environmental<br>process, identification of<br>impacts and mitigation<br>measures, formulation of<br>an environmental<br>management plan (EMP),<br>implementation, and<br>monitoring requirements<br>Review of environmental<br>assessment report to<br>comply with ADB<br>requirements<br>Incorporation of EMP into<br>the project design and<br>contracts | Roles and responsibilities of<br>officials/contractors/consultants<br>towards protection of the<br>environment Environmental<br>issues during construction<br>Implementation of EMP<br>Monitoring of EMP<br>implementation<br>Reporting requirements | Experiences on EMP<br>implementation –<br>issues and challenges |
| Duration     | 1day  | 1day   | Best practices followed   |
| Participants | PCU and PIU staff<br>(technical and<br>environmental) involved in<br>the project implementation   | PCU, PIU, Contractors  | PCU, PIU, Contractors   |

#### E. Environmental Management and Monitoring Plan Implementation Cost (Indicative)

207. Most of environmental mitigation and enhancement measures are integrated into the design and cost are included as part of the civil works contract. Some items need to be incorporated in the Bill of Quantities (BOQ) of this subproject including the environmental monitoring costs. The environmental costs presented in table below are tentative provisions based on experience of undertaking similar works under different DUDBC projects. For the details of environmental costs under civil works contract, individual contract package bid document may be consulted. Contractors will bear the direct costs of all mitigation measures during construction, which will be included in the tender and contract documents; this includes features built into facility designs to prevent environmental impacts from arising. The PIU will bear the costs related to mitigation measures during operation. Costs related to environmental supervision during construction will be borne by the PIU, the PCU (for the activities of the environmental consultants) and by the contractors (for monitoring work carried out by the EHS Officer/s). During the operation phase, monitoring costs will be borne by the Tilottama Municipality and/or the PIU.

| S.<br>No. | Description of Items  | Unit                                    | Quantity<br>(for all<br>five WUC<br>towns) | Unit of Rate | Item Total (NPR)           |
|-----------|---|---|--|--------------|----------------------------|
| i.        | Environmental Monitoring Cost<br>a) Air Quality, b) Noise level,<br>and c) Water Quality (5 Towns)  | Lumpsum                                 | 5  | NPR 4,94,000 | NPR 24,70,000              |
| ii.       | Insurance Cover for the<br>following: (a) Workmen<br>Compensation and (b)<br>Damages to Third-Party   | Lumpsum                                 |  |              | Part of works<br>contracts |
| iii.      | Tree Replacement (Providing,<br>Planting containerised tree and<br>shrub seedlings, including<br>pitting, transplanting,<br>composting and placing tree<br>guards, curing and<br>maintenance) Compensatory<br>plantation as per Forest<br>Regulations 2022-Rule 93 (5),<br>loss of 1 tree should be<br>compensated by planting 10<br>trees  | Nos.(as per<br>actual loss<br>of trees) | 1700                                       | NPR 3,000    | NPR 51,00,000              |
| iv.       | Environmental Mitigation<br>and Enhancement Measures<br>at Construction Sites (3<br>sites) and Campsites (1 site)<br>as per below:<br>-Providing and maintaining<br>adequate potable water supply<br>facilities at camp site and work<br>sites<br>-Personal protective<br>Equipment (PPE)<br>-Traffic management during<br>construction (barricade with<br>green nets, visible warning and<br>danger signs in construction<br>sites)<br>-Dust suppression measures<br>by spraying water (excluding<br>watering for compaction) (3<br>times a day at 3 construction<br>sites for 1.5 years excluding<br>monsoon and planning period)<br>-Debris disposal and waste<br>management on camp sites | Lumpsum                                 |  |              | NPR 90,00,000              |

# Table 41: Indicative Environmental Management Plan Budget for Bill of Quantities (BOQ)

| S.<br>No. | Description of Items   | Unit | Quantity<br>(for all<br>five WUC<br>towns) | Unit of Rate     | Item Total (NPR)  |
|-----------|--|------|--|------------------|-------------------|
|           | -Restoration of ancillary sites<br>including stockpile sites,<br>borrow areas, workforce camp<br>(assuming 6 locations)                              |      |  |                  |                   |
|           | -Maintain First aid box and fire<br>extinguisher (campsite,<br>construction site and storage<br>site)  |      |  |                  |                   |
|           | -Separate male and female toilet facilities  |      |  |                  |                   |
|           | -Implementation of additional<br>occupational health and safety<br>measures related to<br>prevention of COVID-19<br>Any other measures as per<br>EMP |      |  |                  |                   |
|           |  | Ir   | dicative Cos                               | t (Total Amount) | NPR<br>16,570,000 |

## VII. INFORMATION DISCLOSURE, CONSULTATION AND PARTICIPATION

#### A. Consultation and Participation

208. Meaningful consultation is an essential part of the environmental assessment process which enables the incorporation of all relevant views of affected people and other stakeholders into decision making, such as project design, mitigation measures, and the sharing of development benefits and opportunities, and implementation issues. The process also helps avoid potential conflicts with stakeholders for smooth project implementation. The findings from the public consultations are documented and considered in the development of the EMP, especially in identifying the significant impacts of the proposed Project and developing the corresponding mitigation measures. The key stakeholders consulted were:

- (i) Project beneficiaries;
- (ii) Elected representatives, community leaders and representatives of communitybased organizations;
- Local government and relevant government agency representatives, including local authorities responsible for land acquisition, protection and conservation of forests and environment, archaeological sites, religious sites, and other relevant government departments;
- (iv) Residents, shopkeepers, businesspeople, and farmers who live and work near the subproject.

### B. Public Consultation Conducted

209. Consultations were conducted with key stakeholders and community members in line with ADB's requirements pertaining to environmental and social considerations. These consultations helped in identifying the felt needs, concerns and apprehensions of the communities related to the project and their priorities and likely environmental and social safeguards issues and mitigation measures. The summary of consultation date, place and number of participants is given in the following table.

| S.N | Municipality  | Date and No.                          | Numl | ber of Parti | cipant | Key discussion   |
|-----|---|---------------------------------------|------|--------------|--------|--|
|     | /Sub-Projects   | of Meetings                           | Male | Female       | Total  | points/issues raised   |
| 1   | Tilottama<br>Municipality-3<br>Subprojects            | Dec 2022-June<br>2023 (8<br>Meetings) | 332  | 48           | 380    | <ul> <li>Shared overall scope of the<br/>project to municipal<br/>authorities.</li> </ul>  |
| 2   | Siddrathnagar<br>Municipality-<br>27 Road<br>Sections | April-June 2023<br>(12 Meetings)      | 757  | 216          | 973    | <ul> <li>All the participants were<br/>highly positive toward the<br/>ADB funded WUC and<br/>expressed their willingness to</li> </ul> |
| 3   | Devdaha<br>Municipality-3<br>Road<br>Subprojects      | April-June 2023<br>(6 Meetings)       | 55   | 23           | 78     | provide the required land<br>area within the declared<br>ROW for all the proposed<br>roads.  |

# Table 42: Summary of Public consultations conducted for the subprojects in WesternUrban Towns

| S.N | Municipality   | Date and No.                           | Num  | ber of Parti | cipant | Key discussion  |
|-----|--|--|------|--------------|--------|---|
|     | /Sub-Projects  | of Meetings                            | Male | Female       | Total  | points/issues raised  |
| 4   | Sainamaina<br>Municipality-2<br>Road<br>Subprojects                                | Dec 2022-June<br>2023 (10<br>Meetings) | 241  | 47           | 288    | - The mass meeting<br>culminated that there will not<br>be any impact upon livelihood<br>upgrading of the proposed<br>road sections.  |
| 5   | Lumbini<br>Sanskritik<br>Municipality –<br>3 Road<br>stretches and<br>Bus Terminal | April-June 2023<br>(5 Meetings)        | 51   | 8            | 59     | <ul> <li>All the project affected wards<br/>agreed to conduct mass<br/>meeting at tole/settlement<br/>level and provide minutes of<br/>meeting together with the list<br/>of likely projects affected<br/>persons.</li> </ul> |

210. During the consultations, the project, its benefits, social and environmental impacts were presented to the community. The participants were encouraged to be open and make known their concerns and claims. The meeting minutes of the consultations held at WUC towns are presented in **Appendix 3**. The presentation highlighted the project background, objectives, expected upcoming activities, social economic information, and environmental information. The meetings were conducted to:

- (i) Create awareness of the project;
- (ii) Obtain stakeholders responses, feedback and concerns on the project;
- (iii) Obtain environmental information on the community

211. After the presentations, the community was given opportunity to give their views, comments, and queries. The following lists the topics, issues and concerns discussed during the consultations:

- (i) Awareness of the local community about the Project;
- (ii) Community benefits realized as a result of the road schemes;
- (iii) Opinion of the local people about its need;
- (iv) Community support and participation;
- (v) Prospects of jobs and income generating activities;
- (vi) Road connectivity and access;
- (vii) Construction impacts such as dust and noise;
- (viii) Resettlement and social issues and mitigation measures;
- (ix) Roles and responsibilities of different stakeholders for realizing desired outcome; and
- (x) Construction and maintenance of the roads





Ward-level joint consultation meeting with the key stakeholders of Tilottama



Discussion with PAPs, Drivertol-Shivapur Road Chainage 0+200



ADB mission and WUC consultant teams meeting at Devdaha Municipality Key Personals



Consultation with the people at Lumbini Sanskritik



Meetings - Lumbini Sanskritik members, ADB mission and WUC team

ADB mission team at the cold storage location with WUC team

## C. Future Consultations during Detailed Design Stage

212. Stakeholder consultations will continue during the project implementation. PCU, PIU, DSC and PMCDC will ensure that consultations will be conducted as meaningful per definition of ADB SPS 2009. The summary of IEE will be locally disclosed in an accessible place and in a form and language(s) understandable to affected people and other stakeholders before consultations to give stakeholders a chance to read it and consult experts.

#### D. Information Disclosure

213. Information shall be disclosed through public consultation and making available relevant documents in public locations. The following documents will be submitted by the PCU to ADB for review and disclosure on its website. ADB will disclose upon receipt of acceptable reports and endorsement from the PCU<sup>14</sup>:

- (i) IEE report (including subproject EMP);
- (ii) Updated IEE (including EMP); and
- (iii) Semi-annual environmental monitoring reports, and corrective action plans prepared during project implementation, if any.

214. The EA/IA will send a written endorsement to ADB for disclosing these documents on the ADB website. The PIUs will provide relevant safeguard information in a timely manner, in an accessible place and in a form and language understandable to affected people and other stakeholders. For illiterate people, other suitable communication methods will be used. For the benefit of the community, the summary of the IEE will be translated in Nepali and made available at: (i) office of PCU; and (ii) offices of the contractors. Hard copies of the IEE report will also be available at the PCU and accessible to citizens as a means of disclosing the document and at the same time creating wider public awareness. On demand, the person seeking information can obtain a hard copy of the complete IEE document at the cost of photocopy from the office of the Project Office, on a written request and payment for the same. Electronic version of the IEE will be placed in the official website of DUDBC after approval of the documents by Government and clearance from ADB. Disclosure will follow ADB's Access to Information Policy, 2018.

<sup>&</sup>lt;sup>14</sup> Per ADB SPS, 2009, prior to disclosure on ADB website, ADB reviews the "borrower's/client's social and environmental assessment and plans to ensure that safeguard measures are in place to avoid, wherever possible, and minimize, mitigate, and compensate for adverse social and environmental impacts in compliance with ADB's safeguard policy principles and Safeguard Requirements 1-4." Upon its receipt of acceptable safeguard documents and endorsement by PCU, ADB discloses the same on ADB website.

#### VIII. GRIEVANCE REDRESS MECHANISM

215. A project-specific grievance redress mechanism (GRM) will be established to receive, evaluate, and facilitate resolution of affected persons' concerns, complaints, and grievances related to social, environmental, and other concerns on the project. The project adopts a three-tier GR and will ensure greater accountability of the project authorities towards affected persons. Grievances may be routed through letters, emails, text messages, verbal narration, grievance box and registers. The GRM is not intended to bypass the government's own legal process, but to provide a time-bound and transparent mechanism to resolve such concerns that is readily accessible to all segments of the affected persons and community. The aggrieved party shall be free to approach the national legal system at any given time. All costs involved in resolving the complaints (meetings, consultations, communications, and reporting/information dissemination) will be borne by the project.

216. PIU will ensure local community meetings are held to notify users and affected persons and other stakeholders about grievance redress mechanism of the project. Awareness of grievance redress procedures will be created through the public awareness campaign, with the help of print and electronic media and radio. The key functions of the GRC are to (i) provide support for affected persons or any aggrieved party to lodge their complaints; (ii) record the complaints; (iii) facilitate grievance resolution in consultation with affected persons and concerned authorities; (iv) report to the aggrieved parties about the decision/solution; and (v) forward the unresolved cases to higher levels.

217. Grievance redress committees (GRCs) will be formed at three levels viz. ward/field level, PIU level and PCO level as under:

218. **First Level GRC (Field/Ward-Level):** The contractors, PIU safeguards personnel can immediately resolve issues on-site in consultation with each other with the support of the designated municipal ward chairperson and will be required to do so within seven days of receipt of a complaint/grievance. In addition, contractors will place complaint boxes at prominent places viz. public places, contractor camp site etc. where local community members can put their complaints/grievances and contractor's personnel should be in charge to collect and process the complaints/grievances as necessary. The PIU safeguards personnel, SDC safeguards consultants and contractor can immediately resolve the complaint on site. If the grievance remains unresolved within the stipulated time, the matter will be referred to the next GRC level. The field/ward-level GRC will comprise of the following:

- (i) Ward Chairperson (Committee Chairperson)
- (ii) PIU Engineer
- (iii) Ward Member representing vulnerable community (one women and one *janjanati* representative, if required)
- (iv) Contractor's Representative
- (v) SDC Safeguards Specialist
- (vi) Ward Chairperson's secretary will act as complaint receiving office and provide secretarial services to GRC.

219. The ward-level GRC shall have at least one women member. For project-related grievances, representatives of affected persons, and community-based organizations will be invited as observers during GRC meetings. In case of impact on indigenous peoples, the grievance team must have representation of the affected indigenous peoples, and or CSOs/NGOs working with the indigenous peoples' groups.

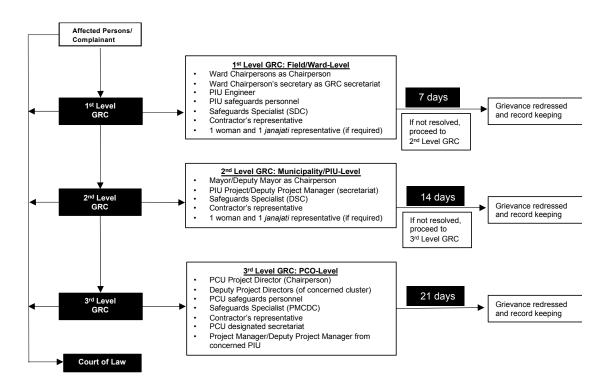
220. **Second Level GRC (Municipality/PIU-Level):** Any unresolved issues at ward level will be referred to the second level GRC chaired by Mayor/Deputy Mayor. The complainant will be notified by the ward-level GRC that the grievance is forwarded to the municipality (PIU) level. All evidence submitted while lodging the complaint by the affected will also be forwarded. After proper examination and verification of the grievances, the committee will facilitate affected persons, and concerned parties to agree on a time-bound action plan to resolve the grievance if found to be valid. The GRC at this level will have to respond to its decision within 14 days of receipt of complaint from first level. The second level GRC will comprise the following:

- (i) Mayor/Deputy Mayor (Committee Chairperson)
- (ii) PIU safeguard personnel
- (iii) SDC social/environment specialist
- (iv) Contractor's representative
- (v) Ward member representing vulnerable community (one women and one *janjanati* representative, if required)
- (vi) Project manager of the PIU will act as a secretariat.

221. **Third Level GRC (PCO-Level**): If the grievance remains unresolved within the stipulated time, the matter will be referred to the PCO level. The PIU safeguards team will refer any unresolved or major issues to the PCO-level GRC. The PCO-level will comprise the following:

- (i) Project Director (Committee Chairperson)
- (ii) Deputy Project Directors
- (iii) PCO Safeguards Personnel
- (iv) Safeguards Specialist
- (v) Contractor's Representative
- (vi) Project Manager/Deputy Project Manager from concerned PIU/municipality
- (vii) PCO-designated personnel who will act as secretariat.
- 222. The grievance redress process is represented in Figure 2.

Figure 43: Grievance Redress Procedures – URLIP



223. **Record-keeping.** The PIU/PCO/ PMCDC will keep records of grievances received, including contact details of complainant, date the complaint was received, nature of grievance, agreed corrective actions and the date these were affected and final outcome. All complaints should be signed with complete information on name, contact address, phone number if any so that the person can be contacted when required. A sample template is provided in Appendix 4. An acknowledgement to the effect that the complaint has been received by the coordinator's office should be promptly sent to the complainants. All complaints received should be first registered, categorized and prioritized. They should be analysed and assessed the concerns raised by the affected parties and have discussion and consultation with them. Records of all such proceedings should be maintained, for future reference, and the attendance of all participants with their signature, in particular the complaints and affected groups should be recorded. The number of grievances recorded and resolved, and the outcomes will be displayed/disclosed in the PCO, PIU offices, and on the web, as well as reported in monitoring reports submitted to ADB on a semi-annual basis.

224. **Periodic review and documentation of lessons learned**. The PCO project officers (Social and Environment) will periodically review the functioning of the GRM in each municipality and record information on the effectiveness of the mechanism, especially on the project's ability to prevent and address grievances.

225. **Costs.** All costs involved in resolving the complaints (meetings, consultations, communication and reporting/information dissemination) will be borne by the PCO and concerned PIU.

226. **Accountability Mechanism.** Despite the project GRM, an aggrieved person shall have access to the country's legal system at any stage and accessing the country's legal system can run parallel to accessing the GRM and is not dependent on the negative outcome of the GRM. In

the event that the established GRM is not in a position to resolve the issue, the affected person also can use the ADB Accountability Mechanism (AM) through directly contacting (in writing) the Complaint Receiving Officer (CRO) at ADB headquarters or the ADB Nepal Resident Mission (NRM).<sup>15</sup> Before submitting a complaint to the Accountability Mechanism, it is necessary that an affected person makes a good faith effort to solve the problem by working with the concerned ADB operations department and/or NRM. Only after doing that, and if they are still dissatisfied, will the Accountability Mechanism information will be included in the project-relevant information to be distributed to the affected communities, as part of the project GRM.

<sup>&</sup>lt;sup>15</sup> ADB. Accountability Mechanism. <u>https://www.adb.org/who-we-are/accountability-mechanism/main</u>

227. PCU will monitor the overall progress of EMP implementation of the entire URLIP through the different subproject jurisdictions, including the roads subproject in Tilottama Municipality. The PCU, and PIU will undertake their respective roles in site inspections and document review to verify compliance with the EMP and SEMP, and progress toward the final outcome. The contractor will conduct day to day implementation of the SEMP.

228. The contractor will submit monthly reports to the PIU. The monthly reports will include compilation of copies of monitoring sheets accomplished and duly signed by the contractor's EHS Supervisor on a daily basis. A sample daily monitoring sheet shall be provided in the SEMP.

229. The PIU will submit quarterly environmental monitoring reports to PCU, which will include summary of monthly monitoring activities of contractor and results of any independent monitoring or inspection activities of the PIU. In the conduct of these independent inspection activities, PIU will be supported by PMCDC in this regard. A sample inspection checklist is in **Appendix 5.** This checklist is indicative which can be further enhanced depending on the actual situations at subproject construction site.

230. PCU shall consolidate quarterly reports from the PIUs including PIU in Tilottama Municipality, and results of its independent monitoring or inspection activities. PCU shall accomplish semi-annual environmental monitoring report (SEMRs) starting from the effectivity date up to the end of construction phase, which shall be submitted to ADB for review and disclosure on ADB website. The template for the SEMR is attached as **Appendix 6**. The PCU shall prepare and submit annual environmental monitoring report during the operation phase until ADB issues a project completion report. Submission of these reports to ADB will be within thirty (30) days from the end date of reporting period.

231. The process described in this document has assessed the environmental impacts of all elements of the roads, drainage and other infrastructure subproject proposed in the towns of Siddharthnagar, Tilottama, Devdaha, Sainamaina and Lumbini Sanskrithik under the ADB funded Urban Resilience and Livability Improvement Program (URLIP). The infrastructure improvements include improvement of 72.27 kms of roads and drains across the five municipalities, construction of Cold Storage Facility at Tilottama Municipality, and construction of a New Bus Terminal and New Municipality Building at Lumbini Sanskrithik.

All potential impacts were identified in relation to planning / design, pre-construction, 232. construction, and operation phases. Potential environmental impacts were assessed based on secondary data, stakeholder consultations, and field visits. The WUC Sub-Project components are located in built-up/mixed use area (residential, commercial, agricultural) and there is no sensitive ecological area (protected area or critical habitats) within at least 10-km radius of the subproject location. Few roads are passing through community forest lands, however, no notable impacts envisaged as the proposal involve improvement of existing roads, and no new roads are proposed. Lumbini Crane sanctuary located within the Lumbini heritage master plan area and surrounding farmlands are habitat for threatened species of Sarus cranes (IUCN VU category) and is an important bird area. None of the components however are located close to the sanctuary or farmlands. Sites are in urban areas in Lumbini, and the sites of bus terminal and municipal building although has agricultural lands around, these are being converted into residential layouts. No impacts therefore envisaged. Various measures included to avoid any damage or disturbance to flora fauna while working in community forests or works close to agricultural lands in Lumbini. Lumbini world heritage site is situated in the project area, however, none of the components are located in this site. No impacts envisaged due to road works located outside the boundary of Lumbini world heritage site. Chance finds procedures are put in place and will be implemented during the construction.

233. Project area is mostly flat, water logging during the rainy season is a common feature in the project areas which is often attributed to poor drainage system. Road improvements in the proposed subproject are combined with drainage improvement, and necessary lateral drains and cross drainage structures already included in the feasibility / preliminary designs. During the detailed design, local hydrology will be further assessed and accordingly the designs of the drainage system should be finalized to mitigate water logging and the flooding on project roads. Due to low-lying site with access road on higher elevation, detailed drainage assessment will be conducted during the detailed design of Bus Terminal Building in Lumbini, and a proper drainage system will be put in place to avoid flooding / water logging of the facility and the surrounding area. The existing drainage channel that runs thought the site will be suitably accommodated as lined open channel of adequate capacity, along with necessary provision of lateral drains and cross drainage works. Prior permission from Irrigation Department/Canal agency will be obtained. It will be ensured that no land part of drainage channel /water body is utilized for construction of bus terminal, and all necessary measures will be taken to avoid flooding / water logging of facility and surroundings. There are 256 trees along the roads per preliminary project design, of which 170 are required to be cut. Tree cutting is minimized through proper alignment and design. There are 6 trees of Simal (Bombax cieba) species in or close to project alignments / sites, which are of protected tree category in Nepal. These trees will not be removed and adapted within the road and drain alignment / designs.

234. Most of the predicted impacts during construction. Road and drain will be conducted on the public roads in urban areas, some of which are congested with people, activities and traffic,

and therefore likely to significant impacts during construction. Construction-related impacts include noise, dust, construction waste generation, disturbance to residents, businesses, traffic by the construction work, construction material sourcing, hauling of material and equipment, and occupational and community health and safety risks including the spread of COVID-19, among others. These are localized and temporary and can be readily mitigated through the measures indicated in the EMP. Other construction activities will be confined to the selected sites, and the interference with the general public and community around is minimal.

235. During the project operation phase, roads and drains are not expected to have any significant impacts. Regular maintenance will be ensured to avoid operational related impacts. Drains will be regularly cleaned, and awareness programs will be conducted to prevent disposal of solid and liquid waste into the road side drains. The proposed cold storage facility will attract significant vehicular traffic, and necessary access roads, and parking facilities are already considered in the design. Also, necessary facilities such as water supply, sanitation including septic tanks with soak pits, compost plants to dispose bio-degradable waste at the cold storage etc., included in the design. Operations need to be carried out using standard engineering practices and in compliance with the applicable standards to avoid any adverse impacts.

236. An Environmental Management Plan (EMP) that defines the mitigation measures to be implemented across all project phases, the institutions responsible for its implementation and monitoring has been developed. One of the key mitigation measures include the compensatory afforestation that should be implemented to account for 170 trees that would need to be cut during the construction phase. Additionally, an Environmental Monitoring Program has been incorporated as part of the EMP to measure the impact of the project on the environmental media viz., air, noise, water, groundwater during the construction period.

237. The EMP will assist the PMU, PIU, Consultant and contractors in mitigating the environmental impacts, and guide them in the environmentally sound execution of the proposed project. The EMP will also ensure efficient lines of communication between PIU/ULB, PMU, consultants and contractor. A copy of the EMP shall be kept on-site during the construction period at all times. The EMP shall be made binding on all contractors operating on the site, and will be included in the contractual clauses. Non-compliance with, or any deviation from, the conditions set out in this document shall constitute a failure in compliance.

238. Public consultation was conducted as part of the environmental assessment process. The stakeholders expressed support for the proposed subproject site. Results of the consultation were documented and considered in the formulation of the project and environmental management plan. Public consultation will continue throughout the project implementation. The IEE will be made available at public locations and will be disclosed to a wider audience via the PCU and ADB websites.

239. The project's Grievance Redress Mechanism (GRM) will provide the citizens with a platform for redress of their grievances, and describes the channels, time frame, and mechanisms for resolving complaints about environmental performance.

240. PCU and PIU, with support from DSC and PMCDC, will be responsible for monitoring the project implementation and compliance with the EMP. Also, the periodic reporting requirements would enable meeting the disclosure needs as per ADB SPS 2009, as well.

241. The WUC Sub-Project in the WUC corridor will result in key environmental benefits such as, but not limited to, reduction in flooding areas, improved road and pedestrian safety to users resulting from improved road infrastructure and drainage facilities. This will also improve storage

facilities for agricultural produce, commuters and citizens will be provided with better bus terminal, and municipality office. The subproject is unlikely to cause any significant adverse impacts to environment and community. And, potential negative environmental impacts associated with construction and operation are being mitigated through proper engineering practice, incorporation of recommended mitigation measures in the EMP and implementing the same effectively.

242. Therefore, as per ADB SPS, 2009, this subproject is classified as environmental category B and does not require further environmental impact assessment. This IEE has been prepared based on preliminary designs of roads and drains, and feasibility study /conceptual designs of bus terminal, municipal building ang cold storage facilities. The PCU, with support from PMCDC, shall update this draft IEE based on final detailed design and submit to ADB for review, clearance and disclosure. To conform to government guidelines, subproject components require environmental clearance from the Ministry of Urban Development. This will be obtained prior to invitation of bids.

243. **Recommendations**. The following are recommendations applicable to the subproject to ensure no significant impacts:

- (i) Update the IEE with detailed design prior to bidding and submit to ADB for review, clearance and disclosure
- (ii) For components will be designed by the contractor under design built contract modality, those components in IEE may be updated after the contract award but prior to commencement of works
- (iii) Ensure that updated/revised reflect the detailed designs and/or, change in scope, alignment, or location;
- (iv) Ensure that detailed designs duly integrates the design measures suggested in this IEE based on preliminary or conceptual designs
- (v) Obtain all statutory clearances timely
- (vi) No Simal (*Bombax cieba*) or Sissoo (*Dalbergia sissoo*) trees should be cut, pruned or harmed
- (vii) Conduct bird survey before cutting of any trees; trees with active bird nests shall not be cut until the young birds fly away.
- (viii) Conduct detail drainage assessment of bus terminal site and surroundings, and design robust surface drainage system for safe disposal of runoff from the bus terminal and surrounding area; design shall ensure that there is no water logging / flooding
- (ix) Ensure that cold storage, bus terminal and municipal buildings are design and built with proper facilities and amenities including water supply, sanitation, access roads, parking, solid waste management etc.,
- (x) Conduct safeguards induction to the contractor upon award of contract; create awareness among the workers, working especially in forest areas, and Lumbini area about the chance of encountering wildlife, and the protocol to be followed to avoid any disturbance / damage to flora or fauna
- (xi) Strictly supervise EMP implementation;
- (xii) Ensure contractor appointed qualified EHS supervisor prior to start of works;
- (xiii) Documentation and reporting on a regular basis as indicated in the IEE;
- (xiv) Continuous consultations with stakeholders;
- (xv) Timely disclosure of information and establishment of grievance redressal mechanism (GRM);
- (xvi) Involvement of contractors, including subcontractors, in first level GRM; and

(xvii) Commitment from PMU, PIUs, project consultants, and contractors to protect the environment and the people from any impact during project implementation.

| Bha        | lubinul_M               | lodic      | al Coll                | lege, Devdaha             |                     | etails of Tree         | Survey                               |                 |              |         |
|------------|-------------------------|------------|------------------------|---------------------------|---------------------|------------------------|--------------------------------------|-----------------|--------------|---------|
| S.<br>No.  | Chain<br>age            | Nur<br>of  | nber<br>trees<br>e cut | Land<br>Ownership<br>/    | Nam<br>e of<br>Tree | Scientific<br>Name     | Average<br>circumfe<br>rence<br>(cm) | Dbh<br>(cm<br>) | Cut/S<br>ave | Remarks |
|            |                         | Le         | Rig                    | Name of                   |                     |                        | (om)                                 |                 |              |         |
|            |                         | ft         | ht                     | the Forest                |                     |                        |                                      |                 |              |         |
| 0+08       | 30 to 0+1               | 90:Bi      | ush an                 | id road side p            | ole size            | trees in majo          | rity left of t                       | he road         | d            |         |
| 1          | 0+100                   |            | 1                      | Roadside                  | Neem                | Azadiracht<br>a indica | 45                                   | 14.3<br>2       | Cut          |         |
| 2          | 0+150                   |            | 1                      | Roadside                  | Neem                | Azadiracht<br>a indica | 49                                   | 15.6<br>0       | Cut          |         |
| 3          | 0+152                   |            | 1                      | Roadside                  | Bhell<br>ar         | Trewia<br>nudiflora    | 40                                   | 12.7<br>3       | Cut          |         |
| 4          | 0+160                   |            | 1                      | Roadside                  | Mang<br>o           | Mangifera<br>indica    | 62                                   | 19.7<br>4       | Cut          |         |
| 5          | 0+170                   |            | 1                      | Roadside                  | Mang<br>o           | Mangifera<br>indica    | 55                                   | 17.5<br>1       | Cut          |         |
| 6          | 0+190                   |            | 1                      | Roadside                  | Bhell<br>ar         | Trewia<br>nudiflora    | 90                                   | 28.6<br>5       | Cut          |         |
| 0+22       | 20 to 0+3               | 50:Bi      | ush an                 | id road side p            | ole size            | trees in majo          | rity (left of t                      | he road         | d)           |         |
| 7          | 0+217                   |            | 1                      | _                         | Bhell<br>ar         | Trewia<br>nudiflora    | 62                                   | 19.7<br>4       | Cut          |         |
| 8          | 0+260                   |            | 1                      | -                         | Bhell<br>ar         | Trewia<br>nudiflora    | 79                                   | 25.1<br>5       | Cut          |         |
| 9          | 0+300                   |            | 1                      | -                         | Mang<br>o           | Mangifera<br>indica    | 30                                   | 9.55            | Cut          | `       |
| 10         | 0+325                   |            | 2                      | -                         | Bhell<br>ar         | Trewia<br>nudiflora    | 40                                   | 12.7<br>3       | Cut          |         |
| 11         | 0+342                   | 1          |                        | -                         | Sisoo               | Dalbergia<br>sissoo    | Pole size                            | <10<br>cm       | Cut          |         |
| 12         | 0+850                   | 1          |                        | -                         | Bakai<br>no         | Melia<br>azedarach     | 60                                   | 19.1<br>0       | Cut          |         |
| 13         | 0+890                   | 1          |                        | -                         | Neem                | Azadiracht<br>a indica | 65                                   | 20.6<br>9       | Cut          |         |
| 14         | 0+960                   | 1          |                        | -                         | Neem                | Azadiracht<br>a indica | 76                                   | 24.1<br>9       | Cut          |         |
| 15         | 0+940                   | 2          |                        | -                         | Bakai<br>no         | Melia<br>azedarach     | 52                                   | 16.5<br>5       | Cut          |         |
| 16         | 0+990                   | 1          |                        | -                         | Bakai<br>no         | Melia<br>azedarach     | 54                                   | 17.1<br>9       | Cut          |         |
| 17         | 1+050                   | 1          |                        | -                         | Neem                | Azadiracht<br>a indica | 60                                   | 19.1<br>0       | Cut          |         |
|            |                         | 1          |                        | -                         | Mang<br>o           | Mangifera<br>indica    | 70                                   | 22.2<br>8       | Cut          |         |
|            | h in 1+13<br>30 to 1+9: |            |                        | (Left)<br>Khola Bridge    | -                   | ·                      | •                                    | ·               |              | •       |
| Mila       | n CF bou                | ndar       | y and                  | gate at 2+170             | (Right)-            | Not affected           |                                      |                 |              |         |
| 2+22<br>18 | 20 to 2+3<br>2+465      | 00 GI<br>1 | nodan                  | a Nadi Bridge<br>Roadside | Unkn                | _                      | 103                                  | 32.7            | Cut          |         |
| 19         | 2+490                   |            | 1                      | Roadside                  | own<br>Unkn<br>own  |                        | 90                                   | 9<br>28.6<br>5  | Cut          |         |

# Appendix 1: Details of Tree Survey

|           |              |                   | -      | -                                     |                     |                             |                                      |                 |                   |   |
|-----------|--------------|-------------------|--------|---------------------------------------|---------------------|-----------------------------|--------------------------------------|-----------------|-------------------|---|
| S.<br>No. | Chain<br>age | of<br>to b<br>dov |        | Land<br>Ownership<br>/                | Nam<br>e of<br>Tree | Scientific<br>Name          | Average<br>circumfe<br>rence<br>(cm) | Dbh<br>(cm<br>) | Cut/S<br>ave      | Remarks   |
|           |              | Le                | Rig    | Name of                               |                     |                             |                                      |                 |                   |   |
|           |              | ft                | ht     | the Forest                            |                     |                             |                                      |                 |                   |   |
|           |              |                   | mbini  | Buddhist Univ                         | -                   |                             |                                      |                 |                   | 1   |
| 21        | 4+100        | 1                 |        | University                            | Sal                 | Shorea<br>robusta           | 255                                  | 81.1<br>7       | Cut               | Only CW required                                |
| 22        | 4+110        | 1                 |        | University                            | Peep<br>al          | Ficus<br>religiosa          | 404                                  | 128.<br>60      | Cut<br>(in<br>CW) | from<br>4+010 to<br>4+110                       |
| 5+24      | 0 to 5+2     | 85 Ba             | angali | Khola Bridge                          | I                   |                             |                                      |                 | 011)              | 1110  |
| 23        | 5+330        |                   | 1      | Shristi CF                            | Sal                 | Shorea<br>robusta           | 235                                  | 74.8<br>0       | Cut               | Only CW required                                |
| 24        | 5+350        |                   | 1      | Shristi CF                            | Sal                 | Shorea<br>robusta           | 220                                  | 70.0<br>3       | Cut               | from<br>5+330 to                                |
| 25        | 5+420        | 1                 |        | Shristi CF                            | Sal                 | Shorea<br>robusta           | 216                                  | 68.7<br>5       | Cut               | 5+440 to prevent                                |
| 26        | 5+430        |                   | 1      | Shristi CF                            | Sal                 | Shorea<br>robusta           | 450                                  | 143.<br>24      | Cut               | loss of<br>more trees                           |
| 5+52      | 0 End of     | Shri              | sti CF |                                       |                     |                             |                                      |                 |                   |   |
| 27        | 5+705        | 1                 |        | _                                     | Amar<br>o           | Spondias<br>pinnata         | 98                                   | 31.1<br>9       | Save<br>d         |   |
| 28        | 5+710        | 1                 |        | _                                     | Amar<br>o           | Spondias<br>pinnata         | 115                                  | 36.6<br>1       | Cut               |   |
| 6+06      | 60 Bushir    | ng                |        |                                       |                     |                             |                                      |                 |                   |   |
| 29        | 6+170        | 1                 |        | -                                     | Karm<br>a           | Adina<br>cordifolia         | 160                                  | 50.9<br>3       | Cut               |   |
| 30        | 6+690        | 1                 |        | Religious<br>tree<br>(worshippe<br>d) | Peep<br>al          | Ficus<br>religiosa          | 294                                  | 93.5<br>8       | Cut<br>(in<br>CW) | No space<br>available,<br>House to<br>the right |
| 31        | 6+700        |                   | 1      | Private                               | Mang<br>o           | Mangifera<br>indica         | 72                                   | 22.9<br>2       | Cut               |   |
| 32        | 7+090        |                   | 1      | _                                     | Kada<br>m           | Neolamarc<br>kia<br>cadamba | 100                                  | 31.8<br>3       | Cut               |   |
| 33        | 7+140        |                   | 1      | _                                     | Kada<br>m           | Neolamarc<br>kia<br>cadamba | 76                                   | 24.1<br>9       | Cut               |   |
|           |              |                   | 1      | -                                     | Tilkar              | Coccinia<br>grandis         | 64                                   | 20.3<br>7       | Cut               |   |
| 34        | 7+170        |                   | 1      | _                                     | Kada<br>m           | Neolamarc<br>kia<br>cadamba | 87                                   | 27.6<br>9       | Cut               |   |
|           | Total        | 17                | 20     |                                       |                     |                             |                                      | 1               |                   |   |

| Ban      | chauki-N     | MayaDeviP           | ark Roac   | l, Devdaha                        |                     |                             |                              |                |                    |  |
|----------|--------------|---------------------|------------|-----------------------------------|---------------------|-----------------------------|------------------------------|----------------|--------------------|--|
| S.<br>No | Chai<br>nage | Number<br>to be cut | down       | Land<br>Ownershi<br>p/            | Nam<br>e of<br>Tree | Scientifi<br>c Name         | Average<br>circumfe<br>rence | Db<br>h<br>(cm | Cut/S<br>ave       | Remar<br>ks  |
|          |              | Left                | Right      | Name of<br>the Forest             |                     |                             | (cm)                         | )              |                    |  |
| 0+0      | 00 to 1+0    | )25 Srijana         | a CF: No t | trees of the C                    | F affect            | ted                         |                              |                |                    |  |
| 1        | 1+06<br>0    | 1                   |            | Roadside                          | Sha<br>mi<br>tree   | Prosopis<br>cineraria       | 186                          | 59.<br>21      | Cut                |  |
| 2        | 1+09<br>0    |                     | 1          | Private                           | Man<br>go<br>Tree   | Mangifer<br>a indica        | 66                           | 21.<br>01      | Cut                |  |
| 1+59     | 95 to 2+4    | 170: Land           | of Lumbi   | ni Buddhist U                     |                     | ty (Previou                 | sly Buddha                   | Mawa           | li CF)             |  |
| 3        | 1+60<br>0    |                     | 1          | Lumbini<br>Buddhist<br>University | Asna                | Terminal<br>ia<br>elliptica | 226                          | 71.<br>94      | Cut                | Space<br>availab<br>le on<br>right<br>side<br>throug<br>hout<br>the<br>univers<br>ity's<br>land<br>section |
| 4        | 1+96<br>0    | 1                   |            | Lumbini<br>Buddhist<br>University | Sal                 | Shorea<br>robusta           | 253                          | 80.<br>53      | Can<br>be<br>saved | Shift<br>CL to<br>right  |
| 5        | 2+06<br>0    | 1                   |            | Lumbini<br>Buddhist<br>University | Sal                 | Shorea<br>robusta           | 227                          | 72.<br>26      | Can<br>be<br>saved | Shift<br>CL to<br>right  |
| 6        | 2+07<br>0    | 1                   |            | Lumbini<br>Buddhist<br>University | Sal                 | Shorea<br>robusta           | 300                          | 95.<br>49      | Can<br>be<br>saved | Shift<br>CL to<br>right  |
| 7        | 2+09<br>0    | 1                   |            | Lumbini<br>Buddhist<br>University | Sal                 | Shorea<br>robusta           | 280                          | 89.<br>13      | Can<br>be<br>saved | Shift<br>CL to<br>right  |
| 8        | 2+13<br>0    |                     | 1          | Lumbini<br>Buddhist<br>University | Sal                 | Shorea<br>robusta           | 248                          | 78.<br>94      | Cut                | As CL<br>shifted<br>to right   |
| 9        | 2+15<br>0    | 1                   |            | Lumbini<br>Buddhist<br>University | Sal                 | Shorea<br>robusta           | 390                          | 124<br>.14     | Can<br>be<br>saved | Shift<br>CL to<br>right  |
| 10       | 2+18<br>0    | 1                   |            | Lumbini<br>Buddhist<br>University | Sal                 | Shorea<br>robusta           | 316                          | 100<br>.59     | Can<br>be<br>saved | Shift<br>CL to<br>right  |
| 11       | 2+20<br>0    | 1                   |            | Lumbini<br>Buddhist<br>University | Sal                 | Shorea<br>robusta           | 198                          | 63.<br>03      | Can<br>be<br>saved | Shift<br>CL to<br>right  |
| 12       | 2+24<br>0    | 1                   |            | Lumbini<br>Buddhist<br>University | Sal                 | Shorea<br>robusta           | 259                          | 82.<br>44      | Can<br>be<br>saved | Shift<br>CL to<br>right  |

| S.                | Chai       | -                       | of trees | l, Devdaha<br>Land    | Nam  | Scientifi   | Average  |          | C114/0 | Domor    |
|-------------------|------------|-------------------------|----------|-----------------------|------|-------------|----------|----------|--------|----------|
|                   |            |                         |          |                       |      |             | Average  | Db       | Cut/S  | Remar    |
| No                | nage       | to be cu                | it down  | Ownershi              | e of | c Name      | circumfe | h        | ave    | ks       |
| •                 |            |                         |          | p/                    | Tree |             | rence    | (cm      |        |          |
|                   |            | Left                    | Right    | Name of<br>the Forest |      |             | (cm)     | )        |        |          |
| 13                | 2+25       |                         | 1        | Lumbini               | Sal  | Shorea      | 300      | 95.      | Can    | Shift    |
|                   | 0          |                         |          | Buddhist              |      | robusta     |          | 49       | be     | CL to    |
|                   |            |                         |          | University            |      |             |          |          | saved  | right    |
| 14                | 2+26       |                         | 1        | Lumbini               | Sal  | Shorea      | 290      | 92.      | Cut    | As CL    |
|                   | 0          |                         |          | Buddhist              |      | robusta     |          | 31       |        | shifted  |
|                   |            |                         |          | University            |      |             |          |          |        | to right |
| 15                | 2+27       | 1                       |          | Lumbini               | Sal  | Shorea      | 237      | 75.      | Can    | Shift    |
|                   | 0          |                         |          | Buddhist              |      | robusta     |          | 44       | be     | CL to    |
|                   |            |                         |          | University            |      |             |          |          | saved  | right    |
| 16                | 2+35       | 1                       |          | Lumbini               | Sal  | Shorea      | 170      | 54.      | Can    | Shift    |
|                   | 0          |                         |          | Buddhist              |      | robusta     |          | 11       | be     | CL to    |
|                   |            |                         |          | University            |      |             |          |          | saved  | right    |
| 17                | 2+36       | 1                       |          | Lumbini               | Sal  | Shorea      | 166      | 52.      | Can    | Shift    |
|                   | 0          |                         |          | Buddhist              |      | robusta     |          | 84       | be     | CL to    |
|                   |            |                         |          | University            |      |             |          |          | saved  | right    |
| 18                | 2+37       | 1                       |          | Lumbini               | Sal  | Shorea      | 205      | 65.      | Can    | Shift    |
|                   | 0          |                         |          | Buddhist              |      | robusta     |          | 25       | be     | CL to    |
|                   |            |                         |          | University            |      |             |          |          | saved  | right    |
| 19                | 2+42       | 1                       |          | Lumbini               | Sal  | Shorea      | 198      | 63.      | Can    | Shift    |
|                   | 0          |                         |          | Buddhist              |      | robusta     |          | 03       | be .   | CL to    |
|                   |            |                         |          | University            |      | <i></i>     |          | <u> </u> | saved  | right    |
| 20                | 2+44       | 1                       |          | Lumbini               | Sal  | Shorea      | 268      | 85.      | Can    | Shift    |
|                   | 0          |                         |          | Buddhist              |      | robusta     |          | 31       | be     | CL to    |
| 0.4               | 70 En el e | <b>f</b> 1 1 m in 1 m m |          | University            | 441  | 4           |          |          | saved  | right    |
| 2 <b>+4</b><br>21 | 2+53       | of Univers              |          | nd start of se        | Sal  | Shorea      | 260      | 82.      | Cut    | Lies in  |
| 21                | 0          |                         | Ĩ        |                       | Jai  | robusta     | 200      | 76       | Out    | FW       |
| 22                | 2+56       |                         | 1        |                       | Epip | Terminal    | 300      | 95.      | Cut    | Lies in  |
| ~~                | 0          |                         |          |                       | hyte | ia          | 000      | 49       | Out    | FW       |
|                   | Ŭ          |                         |          |                       | Bar  | elliptica ( |          |          |        |          |
|                   |            |                         |          |                       | grow | Dead)       |          |          |        |          |
|                   |            |                         |          |                       | n on | ,           |          |          |        |          |
|                   |            |                         |          |                       | Asna |             |          |          |        |          |
| 23                | 2+65       | 1                       |          |                       | Dum  | Ficus       | 100      | 31.      | Cut    | Lies in  |
|                   | 0          |                         |          |                       | ri   | racemos     |          | 83       |        | FW       |
|                   |            |                         |          |                       |      | а           |          |          |        |          |
| 24                | 2+66       | 1                       |          |                       | Sal  | Shorea      | 100      | 31.      | Cut    | Lies in  |
|                   | 0          |                         |          |                       |      | robusta     |          | 83       |        | FW       |
| 25                | 2+68       | 1                       |          |                       | Sal  | Shorea      | 100      | 31.      | Cut    | Lies in  |
|                   | 0          |                         |          |                       |      | robusta     |          | 83       |        | FW       |
| 26                | 3+77       | 1                       |          |                       | Man  | Mangifer    | 80       | 25.      | Cut    | Lies in  |
|                   | 0          |                         |          |                       | go   | a indica    |          | 46       |        | FW       |
|                   |            |                         |          |                       | Tree |             |          |          |        |          |
| 27                | 3+78       | 1                       |          |                       | Man  | Mangifer    | 66       | 21.      | Cut    | Lies in  |
|                   | 0          |                         |          |                       | go   | a indica    |          | 01       |        | FW       |
|                   |            |                         |          |                       | Tree |             |          |          |        |          |
| 28                | 3+79       | 1                       |          |                       | Man  | Mangifer    | 120      | 38.      | Cut    | Lies in  |
|                   | 0          |                         |          |                       | go   | a indica    |          | 20       |        | FW       |
|                   | 1          | 1                       | 1        |                       | Tree | 1           |          | 1        |        | 1        |

| Ban      | chauki-l     | MayaDevil          | Park Roac          | l, Devdaha             |                     |                           |                              |                |              |               |
|----------|--------------|--------------------|--------------------|------------------------|---------------------|---------------------------|------------------------------|----------------|--------------|---------------|
| S.<br>No | Chai<br>nage | Number<br>to be cu | of trees<br>t down | Land<br>Ownershi<br>p/ | Nam<br>e of<br>Tree | Scientifi<br>c Name       | Average<br>circumfe<br>rence | Db<br>h<br>(cm | Cut/S<br>ave | Remar<br>ks   |
|          |              | Left               | Right              | Name of<br>the Forest  |                     |                           | (cm)                         | )              |              |               |
| 29       | 3+80<br>0    | 1                  |                    |                        | Nee<br>m            | Azadirac<br>hta<br>indica | 76                           | 24.<br>19      | Cut          | Lies in<br>FW |
| 30       | 3+82<br>0    | 1                  |                    |                        | Baka<br>ino         | Melia<br>azedara<br>ch    | 60                           | 19.<br>10      | Cut          | Lies in<br>FW |
| 31       | 3+84<br>0    | 1                  |                    |                        | Man<br>go<br>Tree   | Mangifer<br>a indica      | 160                          | 50.<br>93      | Cut          | Lies in<br>FW |
| 32       | 3+85<br>0    | 1                  |                    |                        | Man<br>go<br>Tree   | Mangifer<br>a indica      | 90                           | 28.<br>65      | Cut          | Lies in<br>FW |
| 33       | 3+90<br>0    | 1                  |                    |                        | Baka<br>ino         | Melia<br>azedara<br>ch    | 110                          | 35.<br>01      | Cut          | Lies in<br>FW |
| 34       | 3+91<br>0    | 1                  |                    |                        | Baka<br>ino         | Melia<br>azedara<br>ch    | 90                           | 28.<br>65      | Cut          | Lies in<br>FW |
| 35       | 3+94<br>0    | 1                  |                    |                        | Nee<br>m            | Azadirac<br>hta<br>indica | 110                          | 35.<br>01      | Cut          | Lies in<br>FW |
|          | Total        | 28                 | 7                  |                        |                     |                           |                              |                |              |               |

| War      | d 8 Haat     | baza         | ar- Ma    | yaDevi Marga Ro                    | oad, Devda      | aha                       |                                      |                 |                    |                                      |
|----------|--------------|--------------|-----------|------------------------------------|-----------------|---------------------------|--------------------------------------|-----------------|--------------------|--------------------------------------|
| S.<br>No | Chai<br>nage |              |           | Land<br>Ownership/                 | Name<br>of Tree | Scientific<br>Name        | Average<br>circumf<br>erence<br>(cm) | Dbh<br>(cm<br>) | Cut/S<br>ave       | Remark<br>s                          |
|          |              | L<br>ef<br>t | Rig<br>ht | Name of the<br>Forest              |                 |                           |                                      |                 |                    |                                      |
|          |              |              |           | of Lumbini Budd<br>side from 0+210 |                 | rsity (Previo             | ously Budd                           | ha Maw          | vali CF);          | Both side                            |
| 1        | 0+14<br>0    | 1            |           | Lumbini<br>Buddhist<br>University  | Sal             | Shorea<br>robusta         | 470                                  | 149.<br>61      | Cut                | in CW                                |
| 2        | 0+34<br>0    | 1            |           | Lumbini<br>Buddhist<br>University  | Sal             | Shorea<br>robusta         | 320                                  | 101.<br>86      | Cut                | in CW                                |
| 3        | 0+37<br>0    |              | 1         | Lumbini<br>Buddhist<br>University  | Asna            | Terminali<br>a elliptica  | 245                                  | 77.9<br>9       | To be<br>Saved     | Not in<br>CW                         |
| 4        | 0+40<br>0    |              | 1         | Lumbini<br>Buddhist<br>University  | Asna            | Terminali<br>a elliptica  | 227                                  | 72.2<br>6       | To be<br>Saved     | Not in<br>CW                         |
| 5        | 0+52<br>0    | 1            |           | Lumbini<br>Buddhist<br>University  | Sal             | Shorea<br>robusta         | 200                                  | 63.6<br>6       | Can<br>be<br>saved | lf<br>footpath<br>, won't<br>survive |
| 6        | 0+53<br>0    | 1            |           | Lumbini<br>Buddhist<br>University  | Asna            | Terminali<br>a elliptica  | 224                                  | 71.3<br>0       | Can<br>be<br>saved | lf<br>footpath<br>, won't<br>survive |
| 7        | 0+55<br>0    |              | 1         | Lumbini<br>Buddhist<br>University  | Asna            | Terminali<br>a elliptica  | 270                                  | 85.9<br>4       | Cut                | In CW                                |
| 8        | 0+60<br>0    | 1            |           | Lumbini<br>Buddhist<br>University  | Asna            | Terminali<br>a elliptica  | 270                                  | 85.9<br>4       | Cut                | In CW                                |
|          |              |              | nbini     | Buddhist Univer                    | -               |                           |                                      |                 |                    |                                      |
| 9        | 1+16<br>0    | 1            |           | _                                  | Peepal          | Ficus<br>religiosa        | 222                                  | 70.6<br>6       | Cut                | In CW                                |
| 10       | 1+17<br>0    | 1            |           | _                                  | Bar             | Ficus<br>benghale<br>nsis | 96                                   | 30.5<br>6       | Cut                | Not in<br>CW                         |
| 11       | 1+18<br>0    | 1            |           | _                                  | Shami           | Prosopis<br>cineraria     | 72                                   | 22.9<br>2       | Cut                | Not in<br>CW                         |
| 12       | 2+18<br>0    |              | 1         | -                                  | Bakaino         | Melia<br>azedarac<br>h    | 104                                  | 33.1<br>0       | Cut                | In CW                                |
| 13       | 2+19<br>0    |              | 1         | Roadside                           | Peepal          | Ficus<br>religiosa        | 102                                  | 32.4<br>7       | Cut                | In CW                                |
| 14       | 2+34<br>0    |              | 1         | Roadside                           | Bhellar         | Trewia<br>nudiflora       | 218                                  | 69.3<br>9       | Cut                | Not in<br>CW                         |
| 15       | 2+52<br>0    | 1            |           | Roadside                           | Bakaino         | Melia<br>azedarac<br>h    | 80                                   | 25.4<br>6       | Cut                | Not in<br>CW                         |

| War      | d 8 Haat     | baza                   | ar- Ma    | yaDevi Marga Ro                   | oad, Devd                               | aha                    |                                      |                 |              |             |
|----------|--------------|------------------------|-----------|-----------------------------------|---|------------------------|--------------------------------------|-----------------|--------------|-------------|
| S.<br>No | Chai<br>nage | of<br>to<br>cut<br>dov | vn<br>Rig | Land<br>Ownership/<br>Name of the | Name<br>of Tree                         | Scientific<br>Name     | Average<br>circumf<br>erence<br>(cm) | Dbh<br>(cm<br>) | Cut/S<br>ave | Remark<br>s |
|          |              | ef<br>t                | ht        | Forest                            |   |                        |                                      |                 |              |             |
| 16       | 2+98<br>0    | 1                      |           | Roadside                          | Other<br>tree<br>(used<br>as<br>fodder) | -                      | 57                                   | 18.1<br>4       | Cut          |             |
| 17       | 3+38<br>0    |                        | 1         | Roadside                          | Peepal                                  | Ficus<br>religiosa     | 130                                  | 41.3<br>8       | Cut          |             |
| 18       | 3+46<br>0    |                        | 1         | Roadside                          | Bakaino                                 | Melia<br>azedarac<br>h | 120                                  | 38.2<br>0       | Cut          |             |
| 19       | 3+48<br>0    |                        | 1         | Roadside                          | Bakaino                                 | Melia<br>azedarac<br>h | 130                                  | 41.3<br>8       | Cut          |             |
| 3+50     | 00 end p     | oint                   |           |                                   |   |                        |                                      |                 |              |             |
|          | Total        | 1<br>0                 | 9         |                                   |   |                        |                                      |                 |              |             |

| Driv     | ertole-S     | hivap        | our Ro                          | oad, Tilottama        |                                 |                                      |                     |              |             |  |
|----------|--------------|--------------|---------------------------------|-----------------------|---------------------------------|--------------------------------------|---------------------|--------------|-------------|--|
| S.<br>No | Chai<br>nage | r<br>tree    | mbe<br>of<br>es to<br>cut<br>wn | Land<br>Ownership/    | Name of Scientific<br>Tree Name | Average<br>circumfe<br>rence<br>(cm) | Db<br>h<br>(cm<br>) | Cut/S<br>ave | Remark<br>s |  |
|          |              | L<br>ef<br>t | Ri<br>gh<br>t                   | Name of the<br>Forest |                                 |                                      |                     |              |             |  |
| 1        | 0+26<br>0    |              | 1                               | Private               | Mango                           | Mangifera<br>indica                  | 163                 | 51.<br>88    | Cut         |  |
| 2        | 0+32<br>0    |              | 1                               |                       | Mango                           | Mangifera<br>indica                  | 146                 | 46.<br>47    | Cut         |  |
| 3        | 0+34<br>0    |              | 1                               |                       | Mango                           | Mangifera<br>indica                  | 82                  | 26.<br>10    | Save<br>d   |  |
| 4        | 0+34<br>6    |              | 1                               |                       | Mango                           | Mangifera<br>indica                  | 60                  | 19.<br>10    | Save<br>d   |  |
| 5        | 0+50<br>0    |              | 1                               |                       | Bakaino                         | Melia<br>azedarach                   | 68                  | 21.<br>65    | Cut         |  |
| 6        | 0+54<br>0    |              | 1                               |                       | Sarifa                          | Annona<br>squamosa                   | <30                 | <10          | Cut         |  |
| 7        | 0+60<br>0    | 1            |                                 |                       | Neem                            | Azadiracht<br>a indica               | <30                 | <10          | Save<br>d   |  |
| 8        | 0+90<br>0    | 1            |                                 |                       | Shami                           | Prosopis<br>cineraria                | <30                 | <10          | Cut         |  |
| 9        | 0+90<br>3    | 1            |                                 |                       | Kalki Phul                      | Callistemo<br>n citrinus             | <30                 | <10          | Cut         |  |

| Driv     | ertole-S     | hivap                                       | our Ro             | oad, Tilottama        |                           |  |                                      |                     |              |                            |
|----------|--------------|---|--------------------|-----------------------|---------------------------|--|--------------------------------------|---------------------|--------------|----------------------------|
| S.<br>No | Chai<br>nage | Numbe<br>r of<br>trees to<br>be cut<br>down |                    | Land<br>Ownership/    | Name of<br>Tree           | Scientific<br>Name   | Average<br>circumfe<br>rence<br>(cm) | Db<br>h<br>(cm<br>) | Cut/S<br>ave | Remark<br>s                |
|          |              | L<br>ef<br>t                                | Ri<br>gh<br>t      | Name of the<br>Forest |                           |  |                                      |                     |              |                            |
| 10       | 0+92<br>0    | 1   |                    |                       | Kalki Phul                | Callistemo<br>n citrinus                                     | <30                                  | <10                 | Cut          |                            |
| 11       | 0+96<br>0    | 1   |                    |                       | Kalki Phul                | Callistemo<br>n citrinus                                     | <20                                  | <10                 | Cut          |                            |
| 12       | 1+00<br>0    | 1   |                    |                       | Peepal                    | Ficus<br>religiosa   | <10                                  | <5                  | Cut          |                            |
| 13       | 1+02<br>0    | 1   |                    |                       | Dabdabe                   | Garuga<br>pinnata  | 138                                  | 43.<br>93           | Cut          |                            |
| 14       | 1+02<br>4    | 1   |                    |                       | Dabdabe                   | Garuga<br>pinnata  | 66                                   | 21.<br>01           | Cut          |                            |
| 15       | 1+03<br>9    | 1   |                    |                       | Dabdabe                   | Garuga<br>pinnata  | 90                                   | 28.<br>65           | Cut          |                            |
| 16       | 1+04<br>0    | 1   |                    |                       | Dabdabe                   | Garuga<br>pinnata  | 120                                  | 38.<br>20           | Cut          |                            |
| 17       | 1+05<br>7    | 1   |                    |                       | Kabhro                    | Ficus lacor  | 248                                  | 78.<br>94           | Cut          |                            |
| 18       | 1+12<br>0    | 1   |                    |                       | Kalki Phul                | Callistemo<br>n citrinus                                     | <10                                  | <5                  | Cut          |                            |
| 19       | 1+12<br>3    | 1   |                    |                       | Kalki Phul                | Callistemo<br>n citrinus                                     | <10                                  | <5                  | Cut          |                            |
| 20       | 1+14<br>5    | 1   |                    |                       | Bakaino                   | Melia<br>azedarach   | 110                                  | 35.<br>01           | Cut          |                            |
| 21       | 1+15<br>8    | 1   |                    |                       | Amba,<br>Sarifa,<br>Amala | Psidium<br>guajava,<br>Annona<br>squamosa<br>,<br>Phyllanthu | <30                                  | <10                 | Cut          |                            |
| 22       | 1+21         | 1   |                    |                       | Kalki Phul                | s emblica<br>Callistemo                                      | <10                                  | <5                  | Cut          |                            |
| 23       | 0            | 1   |                    |                       | Neem                      | n citrinus<br>Azadiracht                                     | <10                                  | <5                  | Cut          |                            |
| 24       | 0            | 1   |                    |                       | Neem                      | a indica<br>Azadiracht                                       | <10                                  | <5                  | Cut          |                            |
| 25       | 5<br>1+26    | 1   |                    |                       | Neem                      | a indica<br>Azadiracht                                       | 69                                   | 21.                 | Cut          |                            |
|          | 0            |   |                    |                       |                           | a indica   |                                      | 96<br>37.           |              |                            |
| 26       | 1+48<br>3    | 1   |                    |                       | Ashoka                    | Saraca<br>asoca  | 117                                  | 37.<br>24           | Save<br>d    | Lies in<br>footpath<br>end |
| 1+56     | 60 to 1+6    | 6 <b>20</b> : <sup>-</sup>                  | Total <sup>·</sup> | 10 pole size A        | shoka trees i             | n right side=  | Can be sav                           | /ed                 |              |                            |
| 27       | 1+66<br>0    |   | 1                  |                       | Imli                      | Tamarindu<br>s indica  | 94                                   | 29.<br>92           | Cut          |                            |
| 28       | 1+81<br>0    | 1   |                    |                       | Katahar                   | Artocarpus<br>heterophyl<br>lus                              | 150                                  | 47.<br>75           | Cut          |                            |

| Driv     | ertole-S     | hivap                                       | our Ro        | oad, Tilottama        |                          |   |                                      |                     |                |   |
|----------|--------------|---|---------------|-----------------------|--------------------------|---|--------------------------------------|---------------------|----------------|---|
| S.<br>No | Chai<br>nage | Numbe<br>r of<br>trees to<br>be cut<br>down |               | •                     | Name of<br>Tree          | Scientific<br>Name  | Average<br>circumfe<br>rence<br>(cm) | Db<br>h<br>(cm<br>) | Cut/S<br>ave   | Remark<br>s   |
|          |              | L<br>ef<br>t                                | Ri<br>gh<br>t | Name of the<br>Forest |                          |   |                                      |                     |                |   |
| 29       | 1+84<br>0    |   | 1             |                       | Bakaino                  | Melia<br>azedarach  | 96                                   | 30.<br>56           | Cut            |   |
| 30       | 1+19<br>0    |   | 1             |                       | Neem                     | Azadiracht<br>a indica  | 120                                  | 38.<br>20           | Cut            |   |
| 31       | 2+12<br>0    |   | 1             |                       | Neem                     | Azadiracht<br>a indica  | 94                                   | 29.<br>92           | Cut            |   |
| 32       | 2+15<br>8    | 1   |               |                       | Bakaino                  | Melia<br>azedarach  | 63                                   | 20.<br>05           | Cut            |   |
| 33       | 2+16<br>0    | 1   |               |                       | Mango                    | Mangifera<br>indica   | 117                                  | 37.<br>24           | Cut            |   |
| 34       | 2+30<br>0    |   | 1             |                       | Kadam                    | Neolamarc<br>kia<br>cadamba   | 48                                   | 15.<br>28           | Cut            |   |
| 35       | 2+31<br>0    | 1   |               |                       | Katahar                  | Artocarpus<br>heterophyl<br>lus   | 80                                   | 25.<br>46           | Cut            |   |
| 36       | 2+32<br>0    | 1   |               |                       | Bakaino                  | Melia<br>azedarach  | 60                                   | 19.<br>10           | Cut            |   |
| 37       | 2+68<br>0    |   | 1             |                       | Katahar                  | Artocarpus<br>heterophyl<br>lus   | 142                                  | 45.<br>20           | Cut            |   |
| 38       | 2+75<br>0    |   | 1             |                       | Mango                    | Mangifera<br>indica   | 90                                   | 28.<br>65           | Cut            |   |
| 39       | 2+98<br>0    |   | 1             |                       | Katahar                  | Artocarpus<br>heterophyl<br>lus   | 54                                   | 17.<br>19           | Cut            |   |
| 40       | 2+98<br>6    |   | 1             |                       | Katahar                  | Artocarpus<br>heterophyl<br>lus   | 40                                   | 12.<br>73           | Cut            |   |
| 41       | 4+44<br>0    | 1   |               |                       | Peepal                   | Ficus<br>religiosa  | 310                                  | 98.<br>68           | Cut            |   |
| 42       | 4+46<br>0    | 3   |               |                       | Bar,<br>Peepal,<br>Shami | Ficus<br>benghalen<br>sis, Ficus<br>religiosa,<br>Prosopis<br>cineraria |                                      |                     | To be<br>saved | Not in<br>CW, in<br>footpath<br>(Should<br>be<br>saved<br>during<br>constru<br>ction) |
| 43       | 4+52<br>0    | 1   |               |                       | Peepal                   | Ficus<br>religiosa  | 330                                  | 105<br>.04          | Cut            |   |
| 44       | 4+66<br>0    | 1   |               |                       | Jamun                    | Syzgium<br>cumini   | 180                                  | 57.<br>30           | Cut            |   |
|          | Total        | 3<br>1                                      | 15            |                       |                          |   |                                      |                     |                |   |

| Pattl     | Patthardanda-Tinau, Tilottama |          |                           |                        |                       |                        |                                   |             |              |             |  |
|-----------|-------------------------------|----------|---------------------------|------------------------|-----------------------|------------------------|-----------------------------------|-------------|--------------|-------------|--|
| S.<br>No. | No. age                       |          | nber<br>trees<br>be<br>vn | Land<br>Ownership<br>/ | Name of<br>Tree       | Scientific<br>Name     | Average<br>circumfer<br>ence (cm) | Dbh<br>(cm) | Cut/S<br>ave | Rema<br>rks |  |
|           |                               | Le<br>ft | Rig<br>ht                 | Name of<br>the Forest  |                       |                        |                                   |             |              |             |  |
| 1         | 0+220                         | 1        |                           | Roadside               | Ashoka                | Saraca<br>asoca        | 50                                | 15.9<br>2   | Cut          |             |  |
| 2         | 0+223                         | 1        |                           | Roadside               | Ashoka                | Saraca<br>asoca        | 50                                | 15.9<br>2   | Cut          |             |  |
| 3         | 0+299                         | 1        |                           | Roadside               | Ashoka                | Saraca<br>asoca        | 60                                | 19.1<br>0   | Cut          |             |  |
| 4         | 0+230                         | 1        |                           | Roadside               | Ashoka                | Saraca<br>asoca        | 46                                | 14.6<br>4   | Cut          |             |  |
| 5         | 0+470                         | 1        |                           | Roadside               | One type<br>of Cherry | Muntingia<br>calabura  | 67                                | 21.3<br>3   | Cut          |             |  |
| 6         | 0+860                         |          | 1                         | Roadside               | Neem                  | Azadiracht<br>a indica | 60                                | 19.1<br>0   | Cut          |             |  |
| 7         | 0+880                         | 1        |                           | Roadside               | Neem                  | Azadiracht<br>a indica | 80                                | 25.4<br>6   | Cut          |             |  |
|           | Total                         | 6        | 1                         |                        |                       |                        |                                   |             |              |             |  |

|          |              |          |                        | ng road, Saina                  | -                             | O al a satifi                                    | <b>A</b>                     | Diala           | 0            | Devee        |
|----------|--------------|----------|------------------------|---------------------------------|-------------------------------|--|------------------------------|-----------------|--------------|--------------|
| S.<br>No | Chai<br>nage | of       | nber<br>trees<br>e cut | Land<br>Ownership/              | Name of<br>Tree               | Scientifi<br>c Name                              | Average<br>circumfe<br>rence | Dbh<br>(cm<br>) | Cut/S<br>ave | Remark<br>s  |
|          |              | dow      | /n                     |                                 |                               |  | (cm)                         | -               |              |              |
|          |              | Le<br>ft | Rig<br>ht              | Name of the<br>Forest           |                               |  |                              |                 |              |              |
| 1        | 1+33<br>0    |          | 1                      | _                               | Epiphyte<br>peepal on<br>Asna | Terminali<br>a elliptica                         | >280                         | >89             | Cut          |              |
| 1+7      | 60 to 3+8    | 840: K   | Kancha                 | an CF on the le                 | ft                            | <u>.</u>   |                              |                 |              |              |
| 2        | 2+52<br>0    |          | 1                      | Kanchan CF                      | Sal                           | Shorea<br>robusta                                | 350                          | 111.<br>41      | Cut          | within<br>CW |
| 3        | 2+88<br>0    | 1        |                        | Kanchan CF                      | Sal                           | Shorea<br>robusta                                | 300                          | 95.4<br>9       | Save         | Can be saved |
| 4        | 2+89<br>0    | 1        |                        | Kanchan CF                      | Asna                          | Terminali<br>a elliptica                         | 260                          | 82.7<br>6       | Save         |              |
| 3+8      | 75 to 3+9    | 915 U    | nder C                 | Construction B                  | ridge                         |  |                              |                 |              |              |
| 5        | 5+56<br>0    | 1        |                        | Jhimjhime &<br>Bhulkepani<br>CF | Sal                           | Shorea<br>robusta                                | 350                          | 111.<br>41      | Save         |              |
| 6        | 6+56<br>0    | 1        |                        | Jhimjhime &<br>Bhulkepani<br>CF | Sal                           | Shorea<br>robusta                                | 310                          | 98.6<br>8       | Save         |              |
| 7        | 6+76<br>0    |          | 1                      | Jhimjhime &<br>Bhulkepani<br>CF | Sal                           | Shorea<br>robusta                                | 310                          | 98.6<br>8       | Save         |              |
| 8        | 6+77<br>0    | 1        |                        | Jhimjhime &<br>Bhulkepani<br>CF | Sal                           | Shorea<br>robusta                                | 250                          | 79.5<br>8       | Cut          | In CW        |
| 9        | 6+78<br>0    |          | 1                      | Jhimjhime &<br>Bhulkepani<br>CF | Sal                           | Shorea<br>robusta                                | 280                          | 89.1<br>3       | Save         |              |
| 10       | 6+82<br>0    | 1        |                        | Jhimjhime &<br>Bhulkepani<br>CF | Sal                           | Shorea<br>robusta                                | 270                          | 85.9<br>4       | Save         |              |
| 11       | 6+90<br>5    |          | 1                      | Jhimjhime &<br>Bhulkepani<br>CF | Sal                           | Shorea<br>robusta                                | 275                          | 87.5<br>4       | Save         |              |
|          |              | 2        |                        | -                               | Bar,<br>Peepal                | Ficus<br>benghale<br>nsis,<br>Ficus<br>religiosa | N/A                          |                 | Save         |              |
| 12       | 7+20<br>0    |          | 1                      | Jhimjhime &<br>Bhulkepani<br>CF | Sal                           | Shorea<br>robusta                                | 280                          | 89.1<br>3       | Save         |              |
| 13       | 8+01<br>0    |          | 2                      | _                               | Bar<br>Peepal<br>Chaupari     | Ficus<br>benghale<br>nsis,<br>Ficus<br>religiosa | N/A                          |                 | Save         | Out of<br>CW |
| 14       | 8+03<br>0    |          | 1                      | Private                         | Mango                         | Mangifer<br>a indica                             | N/A                          |                 | Cut          |              |

| Panl     | bari to S                 | aljha | ndi Riı          | ng road, Saina | maina           |                     |                                      |                 |              |            |    |
|----------|---------------------------|-------|------------------|----------------|-----------------|---------------------|--------------------------------------|-----------------|--------------|------------|----|
| S.<br>No | No nage of the to be down |       | o be cut<br>lown |                | Name of<br>Tree | Scientifi<br>c Name | Average<br>circumfe<br>rence<br>(cm) | Dbh<br>(cm<br>) | Cut/S<br>ave | Remar<br>s | 'k |
|          |                           | Le    | Rig              | Name of the    |                 |                     |                                      |                 |              |            |    |
|          |                           | ft    | ht               | Forest         |                 |                     |                                      |                 |              |            |    |
| 15       | 8+86                      | 1     |                  | Roadside       | Sal             | Shorea              | 260                                  | 82.7            | Save         |            |    |
|          | 0                         |       |                  |                |                 | robusta             |                                      | 6               |              |            |    |
| 16       | 8+86                      | 1     |                  | Roadside       | Sal             | Shorea              | 270                                  | 85.9            | Save         | Out o      | of |
|          | 2                         |       |                  |                |                 | robusta             |                                      | 4               |              | CW         |    |
|          | Total                     | 10    | 9                |                |                 |                     |                                      |                 |              |            |    |

| Dui       | Muhan cl     | howk   | to Ta   | Ihi Ring Road                     | , Sainama       | ina                    |                                   |             |              |              |
|-----------|--------------|--|---------|-----------------------------------|-----------------|------------------------|-----------------------------------|-------------|--------------|--------------|
| S.<br>No. | Chain<br>age | Number<br>of trees<br>to be<br>cut<br>down<br>Le Rig |         | Land<br>Ownership<br>/<br>Name of | Name<br>of Tree | Scientific<br>Name     | Average<br>circumfere<br>nce (cm) | Dbh<br>(cm) | Cut/S<br>ave | Rem<br>arks  |
|           |              | ft   | ht      | the Forest                        |                 |                        |                                   |             |              |              |
| 1         | 0+020        |  | 1       |                                   | Bakaino         | Melia<br>azedarach     | 100                               | 31.8<br>3   | Cut          | Not in<br>CW |
| 2         | 0+120        |  | 1       |                                   | Neem            | Azadiracht<br>a indica | 97                                | 30.8<br>8   | Cut          | In CW        |
| 3         | 0+110        | 1  |         |                                   | Bakaino         | Melia<br>azedarach     | 90                                | 28.6<br>5   | Cut          | In CW        |
| 4         | 0+130        | 1  |         |                                   | Sissoo          | Dalbergia<br>sissoo    | 80                                | 25.4<br>6   | Cut          | In CW        |
| 5         | 0+160        | 1  |         |                                   | Jamun           | Syzgium<br>cumini      | 101                               | 32.1<br>5   | Cut          | Not in<br>CW |
| 6         | 0+180        | 1  |         |                                   | Dabdab<br>e     | Garuga<br>pinnata      | 103                               | 32.7<br>9   | Cut          | Not in<br>CW |
| 0+38      | 30 to to 0   | +460   | : Kano  | chan Bridge                       |                 |                        |                                   | ·           | ·            |              |
| 7         | 1+820        |  | 1       |                                   | Peepal          |                        |                                   |             | Save         | Not in<br>CW |
| 2+97      | 70 to 3+0    | 10 Pa  | ahili K | hola Bridge                       |                 |                        |                                   |             |              |              |
|           | Total        | 4  | 3       |                                   |                 |                        |                                   |             |              |              |

| Bus      | Termina      | al Ace       | cess F                          | Road, Lumbir           | ni Sanskri      | tik                      |                                      |             |              |             |
|----------|--------------|--------------|---------------------------------|------------------------|-----------------|--------------------------|--------------------------------------|-------------|--------------|-------------|
| S.<br>No | Chai<br>nage | r<br>tree    | nbe<br>of<br>es to<br>cut<br>vn | Land<br>Ownershi<br>p/ | Name<br>of Tree | Scientific<br>Name       | Average<br>circumfe<br>rence<br>(cm) | Dbh<br>(cm) | Cut/S<br>ave | Remark<br>s |
|          |              | L<br>ef<br>t | Ri<br>ght                       | Name of the Forest     |                 |                          |                                      |             |              |             |
| 1        |              | 1            |                                 | Roadside/<br>Private   | Mango           | Mangifera<br>indica      | 150                                  | 47.7<br>5   | Cut          |             |
| 2        |              | 1            |                                 | Roadside/<br>Private   | Mango           | Mangifera<br>indica      | 127                                  | 40.4<br>3   | Cut          |             |
| 3        |              |              | 1                               | Roadside/<br>Private   | Mango           | Mangifera<br>indica      | 88                                   | 28.0<br>1   | Cut          |             |
| 4        |              |              | 1                               | Roadside/<br>Private   | Amaro           | Spondias<br>pinnata      | 120                                  | 38.2<br>0   | Cut          |             |
| 5        |              | 1            |                                 | Roadside/<br>Private   | Neem            | Azadirachta<br>indica    | 127                                  | 40.4<br>3   | Cut          |             |
| 6        |              | 1            |                                 | Roadside/<br>Private   | Kadam           | Neolamarcki<br>a cadamba | 80                                   | 25.4<br>6   | Cut          |             |
| 7        |              | 1            |                                 | Roadside/<br>Private   | Neem            | Azadirachta<br>indica    | 82                                   | 26.1<br>0   | Cut          |             |
| 8        |              | 1            |                                 | Roadside/<br>Private   | Neem            | Azadirachta<br>indica    | 85                                   | 27.0<br>6   | Cut          |             |
| 9        |              |              | 1                               | Roadside/<br>Private   | Saijan          | Moringa<br>oleifera      | 90                                   | 28.6<br>5   | Cut          |             |

| S.       | Chai |              |                                 | Road, Lumbir           | Name    | Scientific            | Average                              | Dhh         | Cut/S          | Domark                            |
|----------|------|--------------|---------------------------------|------------------------|---------|-----------------------|--------------------------------------|-------------|----------------|-----------------------------------|
| 5.<br>No | nage | r<br>tree    | mbe<br>of<br>es to<br>cut<br>wn | Land<br>Ownershi<br>p/ | of Tree | Name                  | Average<br>circumfe<br>rence<br>(cm) | Dbh<br>(cm) | Cut/S<br>ave   | Remark<br>s                       |
|          |      | L<br>ef<br>t | Ri<br>ght                       | Name of the Forest     |         |                       |                                      |             |                |                                   |
| 10       |      | 1            |                                 | Roadside/<br>Private   | Peepal  | Ficus<br>religiosa    | 300                                  | 95.4<br>9   | To be<br>saved | Religiou<br>s<br>significa<br>nce |
| 11       |      | 1            |                                 | Roadside/<br>Private   | Neem    | Azadirachta<br>indica | 20                                   | 6.37        | Cut            |                                   |
| 12       |      |              | 1                               | Roadside/<br>Private   | Bhellar | Trewia<br>nudiflora   | 67                                   | 21.3<br>3   | Cut            |                                   |
| 13       |      | 1            |                                 | Roadside/<br>Private   | Bhellar | Trewia<br>nudiflora   | 65                                   | 20.6<br>9   | Cut            |                                   |
| 14       |      |              | 1                               | Roadside/<br>Private   | Babur   | Acacia<br>nilotica    | 144                                  | 45.8<br>4   | Cut            |                                   |
| 15       |      |              | 1                               | Roadside/<br>Private   | Babur   | Acacia<br>nilotica    | 90                                   | 28.6<br>5   | Cut            |                                   |
| 16       |      | 1            |                                 | Roadside/<br>Private   | Mango   | Mangifera<br>indica   | 165                                  | 52.5<br>2   | Cut            |                                   |
| 17       |      | 1            |                                 | Roadside/<br>Private   | Mango   | Mangifera<br>indica   | 135                                  | 42.9<br>7   | Cut            |                                   |
| 18       |      | 1            |                                 | Roadside/<br>Private   | Mango   | Mangifera<br>indica   | 109                                  | 34.7<br>0   | Cut            |                                   |
| 19       |      | 1            |                                 | Roadside/<br>Private   | Guava   | Psidium<br>guajava    | 120                                  | 38.2<br>0   | Cut            |                                   |
| 20       |      |              | 1                               | Roadside/<br>Private   | Neem    | Azadirachta<br>indica | 138                                  | 43.9<br>3   | Cut            |                                   |
| 21       |      |              | 1                               | Roadside/<br>Private   | Neem    | Azadirachta<br>indica | 94                                   | 29.9<br>2   | Cut            |                                   |
| 22       |      | 1            |                                 | Roadside/<br>Private   | Jamun   | Syzgium<br>cumini     | 92                                   | 29.2<br>8   | Cut            |                                   |
| 23       |      | 1            |                                 | Roadside/<br>Private   | Simal   | Bombax<br>ceiba       | 254                                  | 80.8<br>5   | Save           | Protecte<br>d tree                |
| 24       |      | 1            |                                 | Roadside/<br>Private   | Sissoo  | Dalbergia<br>sissoo   | 75                                   | 23.8<br>7   | Cut            |                                   |
| 25       |      |              | 1                               | Roadside/<br>Private   | Simal   | Bombax<br>ceiba       | 105                                  | 33.4<br>2   | Save           | Protecte<br>d tree                |
| 26       |      |              | 1                               | Roadside/<br>Private   | Simal   | Bombax<br>ceiba       | 120                                  | 38.2<br>0   | Save           | Protecte<br>d tree                |
| 27       |      |              | 1                               | Roadside/<br>Private   | Simal   | Bombax<br>ceiba       | 100                                  | 31.8<br>3   | Save           | Protecte<br>d tree                |
| 28       |      | 1            |                                 | Roadside/<br>Private   | Imli    | Tamarindus<br>indica  | 173                                  | 55.0<br>7   | Cut            |                                   |
| 29       |      |              | 1                               | Roadside/<br>Private   | Mango   | Mangifera<br>indica   | 270                                  | 85.9<br>4   | Cut            |                                   |
| 30       |      | 1            |                                 | Roadside/<br>Private   | Mango   | Mangifera<br>indica   | 152                                  | 48.3<br>8   | Cut            |                                   |
| 31       |      | 1            |                                 | Roadside/<br>Private   | Sissoo  | Dalbergia<br>sissoo   | 450                                  | 143.<br>24  | Cut            |                                   |


| Bus      | Termina      | al Aco       | cess F                          | Road, Lumbin           | ni Sanskrit            | tik                |                                      |             |                    |                                   |
|----------|--------------|--------------|---------------------------------|------------------------|------------------------|--------------------|--------------------------------------|-------------|--------------------|-----------------------------------|
| S.<br>No | Chai<br>nage | r            | nbe<br>of<br>es to<br>cut<br>vn | Land<br>Ownershi<br>p/ | Name<br>of Tree        | Scientific<br>Name | Average<br>circumfe<br>rence<br>(cm) | Dbh<br>(cm) | Cut/S<br>ave       | Remark<br>s                       |
|          |              | L<br>ef<br>t | Ri<br>ght                       | Name of the Forest     |                        |                    |                                      |             |                    |                                   |
| 32       |              |              | 1                               | Roadside/<br>Private   | Peepal<br>Chaup<br>ari | Ficus<br>religiosa | 540                                  | 171.<br>89  | To be<br>Save<br>d | Religiou<br>s<br>significa<br>nce |
|          | Total        | 19           | 13                              |                        |                        |                    |                                      |             |                    |                                   |

| Urba     | an Road      | ls, Si   | iddha | rthanagar Mu                                    | inicipality     |                      |                                  |             |              |                    |
|----------|--------------|--|-------|---|-----------------|----------------------|----------------------------------|-------------|--------------|--------------------|
| S.<br>No | Chai<br>nage | Nur<br>r<br>tree<br>to<br>cut<br>dov<br>L<br>ef<br>t | be    | Land<br>Ownershi<br>p/<br>Name of<br>the Forest | Name<br>of Tree | Scientifi<br>c Name  | Average<br>circumference<br>(cm) | Dbh<br>(cm) | Cut/<br>Save | Remar<br>ks        |
| Sug      | ar Mill_/    | All Li   | ink R | oads  |                 |                      | L                                |             |              | I                  |
| 1        |              |  |       | Roadside  | Simal           | Bombax<br>ceiba      | 1.2                              | 0.38        | Save         | Protect<br>ed tree |
| 2        |              |  |       | Roadside  | Simal           | Bombax<br>ceiba      | 1.25                             | 0.40        | Save         | Protect<br>ed tree |
| Darl     | khaswa       |  |       | •   |                 |                      |                                  |             |              |                    |
| 3        |              | 8  |       | Roadside  | Sissoo          | Dalbergi<br>a sissoo | Pole size                        | <10         | Cut          | lies in<br>CW      |
| Ben      | ipur_ea      | st   |       |   |                 |                      |                                  |             |              |                    |
| 4        |              | 3  |       | Roadside  | Mango           | Mangifer<br>a indica | 80-85                            |             | Cut          | lies in<br>CW      |

#### Appendix 2: COVID 19 Guideline

#### A. PREPARATION BEFORE WORK

- Worksite and camp will be secured with gated fence
- Photo Identity Card will be issued to all workers with unique identification number
- Preparation will be made for daily medical screening (thermal check and symptoms assessment) of all workers and report to H&SO
- COVID Marshal will measure temperature by wearing facemask and gloves for their gang of workers before leaving camp



• Worker with high fever and frequent cough will not be allowed to work. The worker will

be asked to stay in quarantine (for residential worker) or sent back home (non-residential worker).

|   | COVID-19 लक्षणहरू   |  |
|---|---|--|
| सबैभन्दासामान्यल  | सामान्यतयाकमैदेखिनेलक्षणहरू:  | गम्भीरलक्षणहरू:  |
| <b>क्षणहरू</b> :<br>– ज्वरोआउने<br>– सुक्खाखोकीला<br>ग्ने<br>– थकाइलाग्ने | <ul> <li>पीडाहुनेवादुख्ने</li> <li>घाँटीदुख्ने</li> <li>पखालालाग्ने</li> <li>आँखापोल्ने</li> <li>टाउकोदुख्ने</li> <li>स्वादवागन्धथाहानहुने</li> <li>छालामादागहुनेवाहातवाखुट्टाकाऔँ</li> </ul> | <ul> <li>सासफेर्नगाह्रोहुनेवापटकपटक<br/>सासफेर्नुपर्ने</li> <li>छातीदुख्रेवाछातीमादबाबपर्ने</li> <li>बोल्नवाहिँडडुलगर्ननसक्ने</li> </ul> |
|   | लाकोरङउड्ने   |  |
|   | ॥ईंमागम्भीरलक्षणहरूदेखिएमातुरुन्तैचिकि<br>गनिआफ्नोडाक्टरवास्वास्थ्यसुविधाप्रदायक  |  |

- COVID Test (PCR Test) will be conducted for thestaff and workerswho have the symptom related to covid-19 (if required)
- Register record will be maintained

- Quarantine and isolation tents will be established at sufficient distance in the camp from regular shelters
- Specific and separate worksite will be assigned to the new group of workers away from regular workers for a minimum of 14 days to minimize risk
- Work will be arranged in shifts to avoid crowding of workers. Teams will be divided based on (i) workers residing in the same camp (ii) workers residing outside the camp (iii) new group of workers etc.
- Consumption of liquor and chewable like Khaini, Surti, Paan etc. (those generating urge for frequent spitting) will be strictly restricted inside office and work areas

### B. PROCEDURE AT ENTRY

- Guards will be oriented by the H&SO on (i) checking temperature, (ii) observing health symptoms, (iii) record personal details and travel history, and (iv) taking emergency procedure, if required
- Unauthorized person and visitors will not be allowed to enter
- All new group of workers will be allowed to enter the site only after showing COVID Test certificate from authorized government hospital issued within the last 7 days, which will be checked by the Assistant Health Worker at the Medical Center
- Guards will wear prescribed PPEs at all the times and regularly disinfect their hand
- Visitor having COVID symptoms will be sent back, and immediately call HW from Medical Center for staff and worker showing symptoms
- Personnel should maintain a distance of 1 meter at all times following the floor-marking wherever queue is required
- Guard will direct vehicles supplying materials to the delivery zone

Guard will inform the visitors on fulltime use of mask and hand washing/sanitizing

### C. MINIMIZEWORKER AND COMMUNITY CONTACT

The Contractor will be fully responsible to ensure taking all preventive measures and safety precautions for COVID-19 risks such as following:

- Project Manager will work closely with the Site In-charge and Resident Engineer for planning special measures and expedite work implementation at high risk areas and areas requiring work in close proximity with the communities
- Physical barricades will be made mandatory to separate and minimize contact between workers and local people
- Arrangements will be made to minimize movement of workers from barricaded work areas and camps and visiting settlement areas
- ork sites will be separated into working zones to keep the groups of workers physically separated. Not more than 20 workers will be allowed to work in one group. A group





leader will be identified as COVID Marshal and given orientation to keep close watch of workers and trigger emergency protocol in emergency case

• Emphasis will be given to establish sufficient size of labor camp to keep all workers inside the camp to minimize contact with community.

## D. TRAVEL TO WORK SITE

The workers will observe precaution and the contractor will arrange following measures for arranging transport for workers to the worksite:

- Travel between sites and labor camps will be arranged through official vehicle
- All workers will wear facemask when travelling in a shared vehicle, including the driver who will wear mask and glove
- Driver will sanitize had regularly and before & after every trip
- Only 40% capacity of vehicle will be used and a seat will be kept empty in between passengers
- Windows will be opened for natural ventilation
- Workers will stay facing away from each other while in the vehicle
- Vehicle will be cleaned and disinfected thoroughly after every shift- with emphasis on handles, steering wheel, gear etc.
- All workers prior to entering the vehicle and exiting will sanitize their hands
- Prior to entering the vehicles all nonresidential staff and workers must self-certify that they do not have any COVID-19 symptoms

# Appendix 3: Minutes of Consultations at Western Urban Corridor Towns

## Devdaha Municipality Roads

|                  |                           | जिमको उपस्थितिमा सम्पन्न भयो ।      |            |
|------------------|---------------------------|-------------------------------------|------------|
| पस्थितीः<br>क.स. | नाम थर                    | पद                                  | दस्रखत     |
| 2.               | श्री विद्या लक्ष्मी गुरुङ | उप प्रमुख                           | afamy      |
| 2                | श्री टिकाराम शर्मा        | उप-सचिव                             | - At       |
| 3.               | श्री गणेश डुम्रे          | नगर प्रवक्ता/ वडा अच्यक्ष वडा नं, ५ | and        |
| ×                | श्री दिपक प्रसाद नेपाल    | वडा अध्यक्ष, वडा नं. १              | - aunic    |
| 4.               | श्री दल बहादर राकसकोटी    | वडा अध्यक्ष, वडा नं. २              | - then the |
| Ę.,              | श्री यज्ञ प्रसाद अर्थाल   | वडा अध्यक्ष, वडा नं. ३              |            |
| 6.               | श्री दमन नाथ रेग्मी       | वडा अध्यक्ष, वडा में. ४             | - ARDEWL   |
| ٤.               | श्री खेम बहादुर थापा मगर  | वहा अध्यक्ष, वडा नं. ६              | (holy; )   |
| ٩.               | श्री कृष्ण प्रसाद अधिकारी | वडा अध्यक्ष, वडा ने. ७              | At         |
| 90.              | श्री हरि प्रसाद पाण्डेय   | वडा अध्यक्ष, बडा नं. ८              | - Cont     |
| .99              | श्री मोहन बहादुर जि.सी.   | बडा अध्यक्ष, वडा नं. ९              | mtz        |
| 82.              | श्री यक बहादुर सुनार      | बडा अध्यक्ष, बडा नं. १०             | 4 *        |
| <b>१३</b> .      | श्री दुधनाथ यादव          | बडा अध्यक्ष, वडा न. ११              |            |
| 28.              | श्री डेग बहादर सुनार      | वडा अध्यक्ष, वडा ने. १२             |            |
| 84.              | श्रि चन्द्र बहादर भाट,    | अधिकृत आठौँ                         | R          |
| <u> १</u> ६.     | वर्ष तिवारी               | प्रज्ञती स्मायको<br>सचिव            | Both       |
| <i>₹</i> 19.     | 307 4143121               | STORE: WALTO Era.                   | E          |
| 86.              | 4219 9 2191               | aperfi vicuna) for                  | 8. Oping   |
| 29               | Pacer que                 | 41 2 DI & SIBN # 1. "               | At -       |
| 20.              | भारत रेन्द्रि-            | अहरास हालकाउंस                      | but        |
| .88              | ठा प्रायाह क्यीपाले       | वार्ड संदृत्य                       | see        |
| <b>?</b> ?       | स्रमाद राखडा              | वार्ड संप्राय                       | 2411       |
| 23.              |                           | वा ड ११ कार्य भारिता                | Suides     |

36 गाहा भागा साहन कालीक कन इ.स. सदस्य 28 28. ्रीष राषणाल गोठारी इतिजाहिषट 24 the's मामेरडोट नम्द र्डिल यहिल्ला कर्ति कर कि 20 edi-1 HIN 26. र नगा नगर हारा देनाय and Hard Hary Dana 20. रेक्स नारामण कार्यकारी जाउँकन यमत्वम राज्य वाम्प आध्यक्रमण 34 जन म गुकड जिमार्गना विश्वाम नया पुरित किरावा भौभी थुः 24 अग्युरिसता परिवर्गन वातावरण कार्यप्रामका Alfestick Tig Rati Faranz dimarel Past 32. 88 राजक्रमार टादन इतिजारेकर (साले) JA-219ET र्वटहीत (नि-दुस्त) जाण उपलब्दा गराजी, 9) 2) कार्गतेन संरयता, उत्तरको लगत राख्ने, 3) सामाधिक तथा यातावरी जाश आसर सम्बन्धमा, ४) भलही पुल दिखि तगरपालिखा जोरने वाटी सम्बन्धमा, रितर्हाय तं १ यस् देवदह कार्यालिक सिल्मी र रियामी किंगा दे ( में कार्य किर्मात जारियेने - राहपय कार्या कार्य कार्य कार्य कार्य किर्मान ार्कीय रिहाराट छिठलम्छ स्नहन्ती गया की यहे निर לור היעיד בול הור גר הינה ומי נשוב אואר בריב ואר אות रितर्णय जारिया। निर्वाय ते इ. उक्त म्यान्य क्याएत छात्य वाही निमार्श गीरे छेडरिव परे क्रोनिक संरथना एवम् इखहरही रूजी तथार (असर पति आर) डपलखा गराउते साल्या भिरि 2002 फालगुन प्रदर्श मित्र सम्पन गर्ने भिर्वाय अभियो । तिर्गय ने व. इस आओजनाकी कार्या तथन के परिस्तन्त्रे आभाषि क तथा

वातावर्शिय अस्रहरूको पहियान आरि युनी मिति २०७९ फाल्युन वर्ष भित्र उपलब्ध अरार्ग्न मिलीय अरियो । mut निगार्थन: ४. भारती की साम पाहिस पुल दीरप मेंडिकल कलें ज सह सम्म को बाटी निमार्का जली दुसे इसेट, Retaining wan लगाई सड़क की व्यतह उत्त जाराई इछाटी उठान हुन बाट जोगाई निमार्का कार्य जन पने काली निर्काय जारेगी | m

amy अगज मिर्गते 2068 रनाल फाल्युन 2051ते का रिन 2141 सिर्जना सामुदायी वन उपमान्छ। स्मेहह्य देवदह-७ ग कार्यवाहर अस्याभ आ शालिकराम निवारी ज्यूकी अस्य हाता मा मेठक वसी RUDP(WUC) आयोजना पान मिलाइ 15, हुदे बुद्ध समिट माभादवी अगमित्रमग सम्बद्धामा निम्नु प्रदूर्गाव साहित हला छल 77014 71221 रोहबर नडार्थ्यस अगि कुर्टा प्रसाद अगिकारी. ZMIL 345010 21 In Provid Prail - at at 3722181 8586992000 Mr41 SELGO20255 9. रमामव -12001 22/417 2. 10 3686928882 HIMTRY HIS ON --A-A-A 3. - ATUTENET BEXGOXET2X 11 11 STIG & YAIG × 4444 SCX60328X8 374 GINISIM X. 11 Sal 11 242/71 34410 E. 12 Honder 216 " ALLO 61 11 11 affy of yill GOK 12 2 1 UNAN MINS 8. 17-11 -facologal stalle 2112 90 11 11 21171 8/06 99 11 ÈHT 11 3मा जमाल 92 39 HENIAEG 9. HINGENI THEATENI Andrei 2. Frotulio RUDP(WUC) 3-1141-15 (ST-RUDP(WUC)) HEATA 9 HILD EMBE 514 हरे जुड स्रवि HASIST वनचीळी 29 41247 5128 5141-941 371211-5711 80 42) 412-42 GAGE HIOTAOZANY ZUBIAS वाल कल्ला तर्ज अग्राडी के स्कालफ्रे (हर्न स्टाइड) Zage Fiotoo 8731 71747 311914 द मिग वन विवाकी MI ofa og Ra तर्भ स्जात सामुहासिद वन क्षेत्र रहेको में, सो क्षेत्रमा - वाम - 315 सामुदायींड वन रस्ट / सामिली 311415191 A on

Pragati CF along Banchauki-Mayadevi Park-Mildanda-Buddha Circuit Road

कर्म पनि बाधा अवरोधन नगरि आमोजना र्यजन्मालन रूवे वामन्वियन्त्रा स्वर्थाण जार्म प्रतिवहता सर्व-सामत निर्वाप मारे भी। उन्छ अगमाजनग - april HENTO 2 7129-8141 Ect 5 0 3161 र्मन स्वा करान हुन गरना हरव डाह दाउरा स्मामुरायिन कन स्माहको हुनुपर्ने सम्बन्धमां स्मान मिनेए जारिफे र वन सेवावार सम्रहले कि निम्मानसार विक्तीवितरण क्रिस्मित निर्नेप जारिमो / क्रिमि 57 314 195410

#### Lumbini Sanskritik Municipality

आज मित्र २०७८/११/03 जलेका दिन लुग्रिकी सांस्कृतिक नजरपालिका वडा ने 90 का नगर प्रारूख, स्री संगल दीन मुसलमान ज्यूको अख्यक्षतामा रसियाली किंग्स केंग्रेको west Urban Corndor (WUC) अन्तर्गतको लमिबनी संस्कृतिन नपा मा प्रस्तावित आयोजनाख्य खारे विमन अमोजिम अपरेधती तथा तिर्णय जारियो । उपरिधति : 9. भी सजस्त्रीन मुसलमात लं मिवनी संरक्तीन नगर समस्य -र सी केल्पना टरिजन उप नगर ममस्त Karth इ.श्री तलसी राम लामिछाने समन्तय अधिकत ४ भी विनोद कहाँर ३. भी आहिष यादव ६. भी हेम निधि रामी ७ भी स्किरा चिनकार तडा अस्यदा - तडा 90 ERMC BEERS IS The F Henish वागविरण विज्ञ सामाजिक विज्ञ ट. भी चना वा. गर्दे. fold 1 analarot consultant dym 3 आयुहिमला पोखरेल अस्ताव: 9- बन्सपार्कको जागा सम्मबन्धमा ! २. प्रस्तातित पाँच पोखरीको पहुँच मार्ग्राको जग्गाको विषयमा । इ. तापी तकसा उपलब्ध, उाराउने रूप्रबन्धमा । ४ वडा स्तरीय आम भोला समबन्धमा । निर्णय : 9. नगरपालिकाले आजको मितिबाट १ छप्ता किन्न जापी विभागसँग क्सान्वय जरि प्रस्तावित वस पर्मनो जाउगा साथे वरिपरिको क्रालोहस्को क्षेत्रफल स्कीन उरि २००८ आयोजनालई उपलब्ध उसाउने निर्णय उरियो। २. उत्ते प्रस्तावमा दलफल उपि स्कु छपा मेत्र न पा बाट पुरुष मण्मि जाउरा को विषयमा, यूनिन उरि २००८ आयोजनालई उपलब्ध उने निर्णय उरियो। 2. मस्तावित, पाँच पोस्ही र त्यसका पहुँच मणे, वस पार्क र ्यसको पदव मार्ग, रखीवल प्रकिको लापी तकसा र प्रत्येक आयोज्याको स्त्राप्तल -= 2000 ->

त्रस्त महत्व : १ आयोजनानो जाउगमो चार किल्ला यविन मेर्न २ आयोजनाको कार्यन्वयन निर्णयहरूः १. उत्ते प्रस्नावमा दलफल आर्या यस उलोब्हन पनिमों चार फिल्ला यकिन अर्थ नापी नमस्या सहित आयोजना को फो क्षेत्रफल यस NUC आपोजना लाई रेक हेप्ता भिन्न नआरपालिना, वडा नं १२ बाट उपलब्ध उलाङने निर्णय गरीयाँ, रेक हेप्ता भिन्न नआरपालिना, वडा नं १२ बाट उपलब्ध उलाङने निर्णय गरीयाँ, रे उत्ते प्रस्तवमा दलफल आर्पा आयोजनाने कार्यन्वय नले कर्सेलाई ट्यातिज्ञात उस्मर नपर्ने र सबै स्थानीय सहमात अस्यो सार्थ आयोजना कार्यन्वयन आर्पा स्थानीय सबैके सहयोज जर्म निर्णय जर्मीयो । निर्णयहरू :

### Sainamiana Municipality- Sub-projects

आज किसे 2008 द्वाल मात & ग्रेका दिन CELLUGATET ZIEREN PAIE 33 (AAB TANAT 21173 BAT ENDY Dientma ton & joidon HURATE HURIDAL TAINAIL 1-191 79.00 Edital Tamer Hadicon (Concept (mp: 03 Hr ac aint Aulus I Tentimes 3412AWAR BINOSH Thinky Toraunoby NUM CHOIEE Yara ZINI 164 51 Stephenn Julion arithe Moon organ ad BUIERIA TOT JER Swit- windance 40125 PAULT 20 12 B 1412 - 57013 Banne THE HAT PER C1+ 5/0 W D report HO 12 9129 Aan 入司 ding - yar go 2114-00 Gtulite AP 2. E. ISB- HEWER - Subsch MIDLIE 265 lot-ZIN YER NHET -ROF 99 27016 CHIPS JULE 1025 gis Juic \*\* - 1 70% 42.81 ans well yuter - muisa 2 M2A 0102 .. 108 Stages (milen - 2107 Fraz THAT etter - Blausioner ZAELA - 1021-मेनी दार्ख- यन इफ्लानिय Rabi 147 dill - dialazor lagi पोखरेल - वातावरण विन STUTAHAT अकोक साही - को है: व्य सिन्न क्रमा आक्य 31174047 सोतिया भण्डारो विमेकील इंटिज लिणर 4 Sinco Lim - land scape Architecture Bilet Goulon - nulle 0

रंड-गराका रंग्सी सीममेला- 99 CT-WH Real alle Hai Star 99 TRINT usumer st acracel anderes are feer asing. THENIA, GRIVA day Thomas בולוחדר שובעורים לי עליפוב שנטונסד אתואיו mand site the main and and the form There share and there is that the stand 2. Bringen sentin By Gre Fren Apor Brack The Best Best Car Sucrear on Substan FINICIA PAIENTE SIGNATION TICON THE I That that Frist Hora 1 5. त्रव्यपानिकाकी प्रत्यावित आजीतना स्वा रेखाकी gen toing ulitate 25 sunder silis Thety untint 8. TETAL ALTA TENT De Tom And A Content का गाही के गाला किन्द्र गाला गिर्दा राही acian Batar stand SITHER THE FORTHER SETTERET STATE And and MINHAN JEXICHE MALLY THE इताले - योला कार्यात्वयनमा कुर्न दिविद्यां त्रहेडी. Thair wight E. JEINET ER PAT ES INTERIO SAMET निष्टीवर्वी सामिक उत्प्रकारिक उत्पालन रहेकी रहेकी स्त्रिस्टिट रार्त - तिकीक पारियो। 6. HEARDE BINTER TOTALE STARTE STARTE THIMSLEY BRITA WAR THE TEST THE

THEIR HIDRE FEIZE C DESTRAS Sunteres guirant Just Sugard TESE & WINKINGKE TO TOWNE STATE us Ar ar ar ar an an and an ar STILL The dirty reiser friend filering for S. yeansy smaller analicaurer armore TRANS TAFUEL DEMARTED DISTA TIELAN मा बार्ग असूर उन्हें का उन्हें आहमान The The wild the 90. TELETAR AININAT BINIFANTET DISER and all the first werden were all they and the year sugar 5 - Star sugar ut The Brand Siener Jin Fair unter 99. TESTAZ STRATE STRATES STRATESTATIS BAIMPING TOPING THINGER THE PURCHES TOTOTAL PER POINT SERVE MARTINE That and other and one Focal person Find their orball 9.1. Jum gomilar Adversi Guran Didar This 2065 99 2 5th Tomas , acist - Tola / 01 22 Fuertoren A

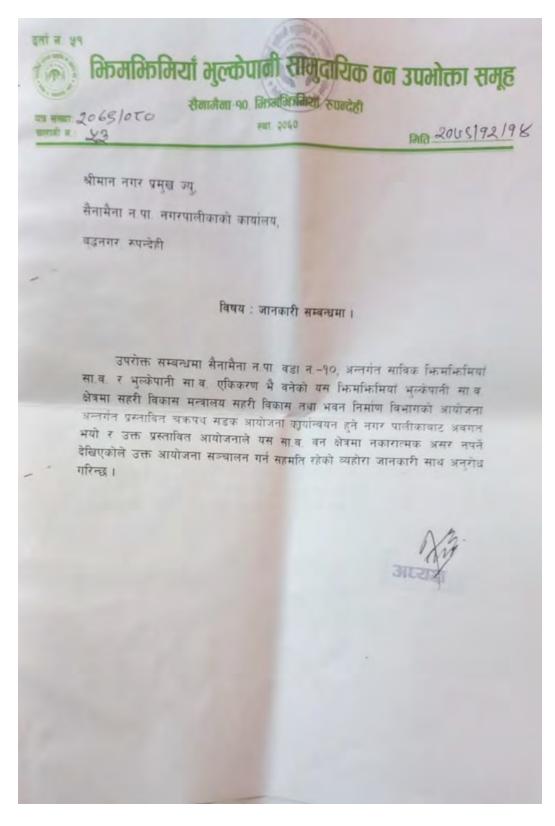
שונה היאה שמעוצו בדה אלי ושילום צרוצוצטמר היאו हार्टिश हर्टार्ग् होरे लाल व्यस्ट्रियेंग द्युको खर्म्यामामा कोल בין דידואה ואשעות בייוחיה של בעלענארא הלהלים שווציון milent @ आरम् : 2 ते लाल जराष्ट्र देश CALLOS ) BUIERTS ! Sit BITATI alle Herer 3-1211 क्रादार प्रवास्तीहीत -: वामाग्र (8 SIMALAC 8) ग्राट-सारित ! शो ज्रहसात ग्रादि D - 3 वाक्यान: - 81 पावमा - 40 टाहरी 国 シモのね: やうかをの日、き、 ि सदाय :- हो मतेम हारिमता D राष्ट्र ! - Rif होवनाल देवर सेंग Smy छ न्यव्या:- श्री अटत प्रयाद्य खाल सकुला (आ to Jupi'. Sit Jornan and ED राजमा : . हो झांतेत्रा थाछ BILLAM OB JUM! - Rit Freisterge Horn कि अप्ला - रेने अर्थमान लोहा YCHAES! - O - TOUN ZIENEIN E ATOEL QUORELINI, TOOTHES : לאשתינים -כושנים בזאריושוא במיואה שנט בלאואאו השינטואאו का के प्रम हुद दुक्माहत, दार्तमा, महेह, वादामाठी खाद राम दर्गाडी - राइएका भोजना उग्निक्स जाले थाय या हरेने के हिन्दी के वत्र प्रभ र्णते हुल मुझ्य तथा बत्या जात कांड के किंशिनके आश्र नपने -אולשוש בובטום שובשוני ושושיבי סובואה אוא עלש-ענאחא Inora Ducan 1

अगज मित्रि २०७६190102 जतेका दिल यहा - अर्न आहती भागिक लत्त अपनी करता आह का अल्पाझ - मी हिम आर्मालको अल्पासतामा वर्शको वैरुद्धले तपात्रिल तेले ताराष्ट्रा की निम्हा प्रतिविद्य मागी हलापता आ 57122 मलाला अयो VIATG 18 TRIUT Chis((e). 01 THOTO STUIM ATYCHIE) र्शन राम प्रसाद सुमाल GS1 31 8213 ATAT UTRO SITUT -11 मिया-11 - 54 अन्द्रान्ड कुमार ग्रेमाल रेम लारायले 1 ह TTTO 1919 PEGRICTH LACITO gt-chaffo लामेला तर पार होरे - राम्राश र्मितहहागा ! 161014 TICI OF 9 FIRIT Conther MITT SRAMMIE STG रपालीकाको - तत्रपार्ग लिमाठी तागा तित्ति। ति आर हते अत्तन्त्रामा यहेकोले रज्ञानिश डो मिली लगा लेखा मामिति हतारी. ising न (नामात्रे सल्लाहलार रनामति को भौति उमा उत्त तितारामा हलागुला तन्त गत जार्म समार का ला द्यार दोन जिन तर द रेल 95 के मि विस्तार जादी डोलिन ~1371 MARIN निहाने हैं। मातेखले आसि or st म हाति तोकसाहि भे प्रतिकृत अपिर कार्य - 502 मार देव हो हार प्रति हो प्रायमा भारताने -

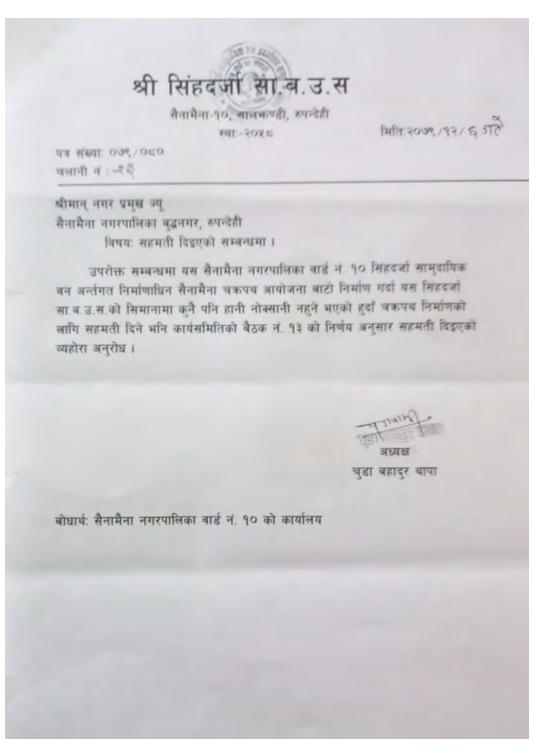
Minutes of meeting from Shanti CFUG regarding at ward 11 of Sainamaina municipality

सहयोग जार्दा करने पति लादी तिएकोले। मानग उल्लोग्रेश ता शब्दहरूव तो पालारा जाद खरा होता तिएमालली को पुवित्वमा शब्दहरात के लिस्टन के लिस्टन के हिएयोग् । रही सहयोग का लिस्टन के लिस्टन के द्वाप् ! राष्ट्री का का का लिस्टन की द्वाप्

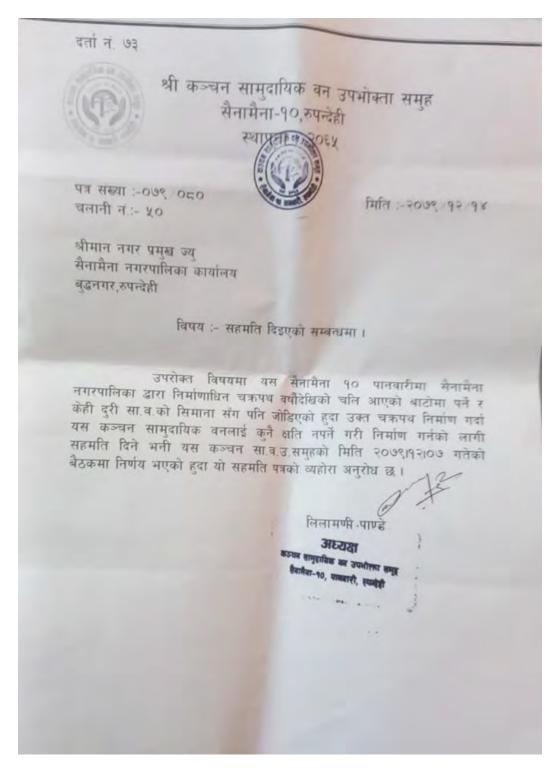
Recommendation Letter from Jhimjhimiya-Bhulkepani CFUG situated along the proposed Panbari-Saljhandi Ring Road, ward 10, Sainamaina Municipality



## Recommendation Letter from Singha Darja CFUG situated along the proposed Panbari-Saljhandi Ring Road, ward 10, Sainamaina Municipality

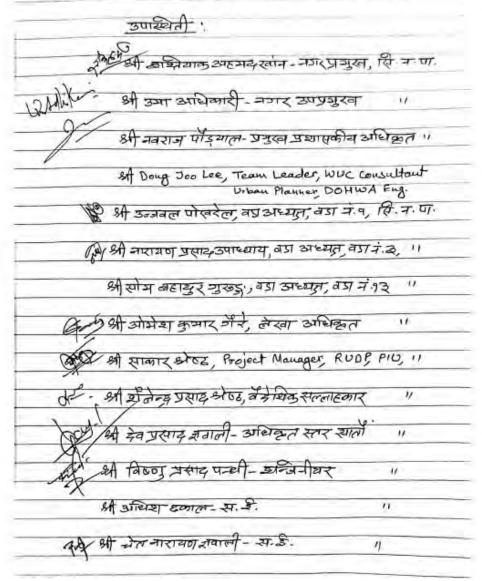


## Recommendation Letter from Kanchan CFUG situated along the proposed Panbari-Saljhandi Ring Road, ward 10, Sainamaina Municipality



### Siddharthanagar Municipality

आज भिगते 2062/90/0K जतेका दिन गरा सिड्रार्थनगर-साराजिलाका नगर प्रजयत अपि बाह्यिमाक सम्प्रदर्गत नगर्मा राग्यातिका Wuc Sile visit Schedule for Fensibility study www. रहमा आगमा लागि WUC consultant का प्रतिप्रियी संग्रामो इल्लाप्त तथा उत्तर किंगा लाग्निक देहाय टाब्राजियको उपस्थितीया सम्पन्न भयो /



SA Lim Silvor, Loudecape Architect, WVC consultant st Burry such Bish + Aler Manger 3 sA soniya Bhondari Livi Engineer sange Kuiph Shukga Architect SA रिकेश न्यित्रकार वाताव (क) विज्ञ SA 7(Par A Ayushmita Pothrel Environment Expert Ashox Shaki SWM Expert SA Pars stran, Architect Restado SA TRIBAS SIZIATE, JOIN 4-A, Danda Corridor अ रीनक अग्रवाल 10 11 Parts की बाइग्राह को घ, खनीय सन्वित, नगर प्रमुख, सिन पा straics mat - AG. A. Wigz SA STET JESE, Stack Holder, 18.7. 4.3 अ अहमी कोइराला-स्वकीय सम्तिष, 34 प्रमुख, रि जः पा

#### Tilottama Municipality

נפיהועדובה ואה ליהא עוד המה ובהו במוצמוצטע הואה הוא अल्लिम् इाडमरहोल देखेल जिपपुर राम्यडे स्टम स्टार्म मार्टेन्ना की विष्यामा राष्ट्र पडाठा मडा आहे भेरे हरना प्रयाद केर्द्रा भाई हर्मा काण्छ हिसार्वीसन कार्याणन हरामा हे रह वमोनियके विषणमा हलाइल जीतिमे। content. 9. In stor wing wison as menn acosts? 2. Pot granding Thing TSHIGEY don's 3. रेकी जुनम महाहर रवाम काणा . K. It grove grat " onimi \* SA ZUIGAT GRUIG MERIS Dre 5. जी कुका नहादू आधिकारी trat 6.-59 रविलाल पोठ्डेए . - -. किरी राज प्रमा ag. Hira S. PERT GOTET 90. stoler 200 37.2.5 99. attac xax mi (m म्पट स्वरली al youd nosil 92. Rig 93 . Gazyih Duryin Alt 98. लाहमा गर्द्र no 92. अन्मीना पाठन Dourd . 95. TONIEI 46. ERMIN aset 2 Adles 45 5-5 वाहादुर व्यापा 2-2 Jaixi VIOS GINIGHINOITAN WUC to 98. मित्रेश न्यित्राता, वातावरण विद्वा ७०० लिस lo. 290 Tata those ast frees 38.

1012 07.9. मिलानेनमा नगरपाल्का अन्तर्गत द्राइम्स्टेल रेखि स्थिष्ठर सामको कुछ दल्सोलालेकी लागि रास् कामा पर्न सडक्मा रहेका र्सोछारमालाहादु एंग वाटी किमी प्रहामा हुई नाहा प्रह्यन अरहेकी व्याय कापता जग्मा परेमा पनि उत्त जग्मा पारो किमागमा द्वांच्छे दात रार्ते सहमाति लाडी विवित्त रोत निकाय संस्थासेन आजना मिले दावि स्वहार मिन स्वार्थि कल्फल चार्ने प्रहाय अगादी पढाउनको लगाने सहयोग वार्न Totolar STIZAT 1 Frost 7.2. यत होत्र के कर कारत तपत तथा वनके हर्ते की अग्रेष नरहक साले भा पत्र आवश्यक पती कारके हन यन रहेग आवर्था कलाकल के आ लगाने जालगढ़ गायुने किर्गाम् कार्टियो। Forory or: 2. TON TREESTS TENTS faizory 2150 aritore सिंगई बली, बली (दलित तथा अनजाली) पर्ने मर्छर हुदा 33 विषयलाई पनि 210 संयोद्यत andat anos 319240 anat

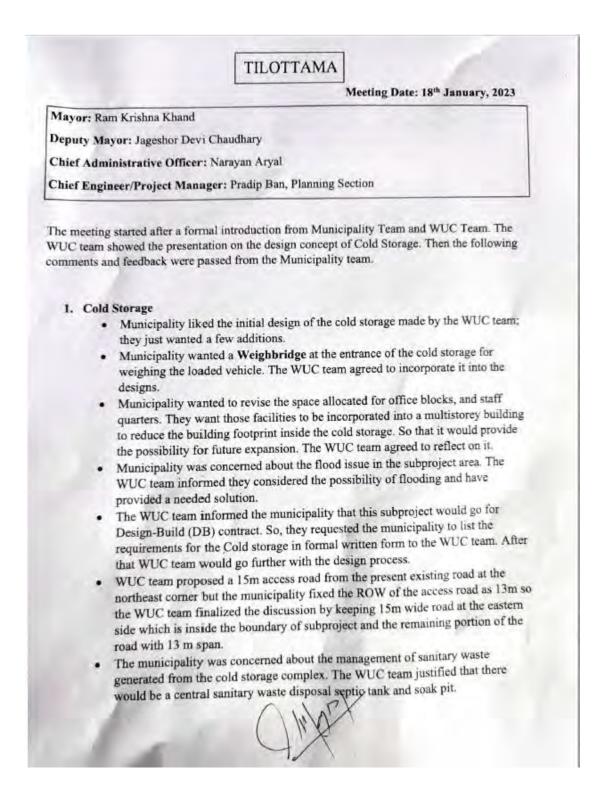
Recommendation Letter from Karahiya CF situated along the proposed Drivertole-Shivapur Road, Tilottama Municipality

फोन नं.: ०७१-४१६१४२ दर्ता नं.: ८/०४३/४४ करहिया सामुदायिक वन उपभोक्ता समुह १-४ तिलोत्तमा-११, दिपनगर, रुपन्देही स्था.: २०४२ मिति.....२०७९१११११४ पत्र संख्या : 0991050 चलानी न :- २४ প্রী मान् प्रमुख ज्यू, तिलोत्तमा नगर पालिका कार्यालय, विषय:-अनुमति दिइएको बारे । महोदय. उपर्युक्त सम्बन्धमा त्यस तिलोत्तमा नगर पालिका कार्यालयको पहलमा ड्राइवरटोल देखि शिवपुर सम्मको बाटो निर्मार्ण सुदृढीकरण गर्नको लागि यस करहिया सामुदायिक बनको बन क्षेत्रमा कुनै किसिमको हानिनोक्सानी नहुने किसिमले बाटो बिस्तार गर्नको लागि यस समुह बाट अनुमति दिइएको यसै पत्रसाथ अनुरोध गरिन्छ। 2 Deleten हरिलाल पाण्डे अध्यक्ष करहिया सा. ब. उ. सम्ह ७ - ९

Cold Storage Area

आज मिनि २०७९ साल १० मतिना ४ ताते विडोवारका दिन. तिलोतमा तणा वडा ते १७, का तणा उपप्रमुख औ जगेखर देती चौधरी ज्युको अध्यक्षातामा बैठन बसी यस भ्यार आयोगना अन्तर्गत निम्न प्रस्ताव माथि दलफल उत्ती निणीय उत्तियो ] उपरिधती १. जारेखर देवी चौधरी न पा अभूमस्व २ दान बहाइर चौधरी वडा अध्यक्ष-वडा ने १७८ ३. प्रदिप वन वरिक इ. ४ सन्त बहादि बरनेग वडा सप्रय 4. राम नेका लोनिया वडा स्यदस्य ६ राभा क्यारी राग JULY 4444 ७ समीला विख्यकमा वडा सारम्य ट. जगायरा चौधरी विकास अध्यक जणातिया टोल ९. तालमा पाल समाजसेवी वर्लीया मा वि. प्र १९ यनस्याता चौरारी ११ दिवि प्रसाद धास 1219 4. रमाजसव 21211-4 १२. शामनन्द्र पाल समाजसव 12 रुद्ध प्रसाद गौर समाजसेवी Suchoo 98 राम बहादर योधरी स्थानीय वासिन्य १४ रघू नाथ धास स्थानीय वान्यि १६ रेज नाथ पाल 24ानीय वासिन 90 क्षेप्रा योहरी 2910121 ditt १८ दया राम यौधर्ज 64. (m. 2013 वासन्दा प्रस्ताव: तिलेतमा वया १७ मा प्रस्ताचित Cold storage सम्बन्धमा मिर्णायः उक्त प्रस्ताव माधि दलपान गर्या प्रस्तावको कार्यन्यनले कर्सको ट्यक्तिगत जणाम. असर नपर्ने, कर्मनो आयआर्मनमा असर नपर्ने साथे करते पुनर्चासनो समस्या नभरमो , यस आयोजनानो कार्यन्वयून उपि रूथानीयमा आयआर्जनमो अक्सर . समेत स्वजना दने हुँया यथा सीध्र कार्यन्वयन उत्ति स्रबे रूथानीय संहमत अस्को निर्णय राषियो ।

#### Minutes of meeting of consultation conducted at municipality office



Date: 2023-1-18 The meeting of the WUC team with the Municipality team of Tilottama held at 4:00 PM, on Wednesday, January 18\*, 2023 in the Municipality office premise under the chairmanship of Mr. Ram Krishna Khand, the Mayor of Tilottama Municipality to discuss about the Cold storage design and the Land issues for the Subproject. The following members were present: Signature: Members present: Mayoz Ramkaishna Khad (MAP) Deputy mayas Josesher davi chandharry I scannel chief executive afficer Mrs Narayan Aryal Ward chairman Mr. Ramesh Dumre , Jon Ward chairman Mr. Ganech pathak 3 Section officer mos Site ghimire bhandeni Str. Engineer Mr. pradeep Ban Architect Kriph Shakyn Environment Byzand Ayushmily Pokhvel Juriling Landscape Architecture Siwoo Lim gom Riketh Chitnakar, Environment Expent. <u>Billet</u> Soniya Bnowndorn', Engineer songer Davelsoo Cie, TEAM LEADER 9333 Bibet Gautam, Archited

### Appendix 4: Sample Grievance Registration Form

(To be available in Nepali and English)

The \_\_\_\_\_\_Project welcomes complaints, suggestions, queries, and comments regarding project implementation. We encourage persons with grievance to provide their name and contact information to enable us to get in touch with you for clarification and feedback.

Should you choose to include your personal details but want that information to remain confidential, please inform us by writing/typing \*(CONFIDENTIAL)\* above your name. Thank you.

| Date   |   | Place of registration        | Project Tow    | n          |         |          |  |  |  |
|--|---|------------------------------|----------------|------------|---------|----------|--|--|--|
|  |   |                              | Draisate       |            |         |          |  |  |  |
|  |   |                              | Project:       |            |         |          |  |  |  |
| Contact information                                      | on/pe   | rsonal details               |                |            |         |          |  |  |  |
| Name   |   |                              | Gender         | * Male     | Age     |          |  |  |  |
|  |   |                              |                | * Female   | _       |          |  |  |  |
| Home address   |   |                              |                |            |         |          |  |  |  |
| Place  |   |                              |                |            |         |          |  |  |  |
| Phone no.  |   |                              |                |            |         |          |  |  |  |
| E-mail   |   |                              |                |            |         |          |  |  |  |
| Complaint/sugges   | stion/  | comment/question Please prov | ide the detail | s (who, wh | at, whe | ere, and |  |  |  |
| how) of your griev                                       | ance  | below:                       |                |            |         |          |  |  |  |
|  |   |                              |                |            |         |          |  |  |  |
| If included as attachment/note/letter, please tick here: |   |                              |                |            |         |          |  |  |  |
| How do you want  | How do you want us to reach you for feedback or update on your comment/grievance? |                              |                |            |         |          |  |  |  |
|  |   | -                            | -              | -          |         |          |  |  |  |

### FOR OFFICIAL USE ONLY

| Registered by: (Name of official registering grievand | ce)          |
|---|--------------|
|   |              |
| Mode of communication:                                |              |
| Note/letter   |              |
| E-mail  |              |
| Verbal/telephonic                                     |              |
| Reviewed by: (Names/positions of officials reviewin   | g grievance) |
|   |              |
| Action taken:   |              |
|   |              |
|   |              |
| Whether action taken disclosed:                       | Yes          |
|   | No           |
| Means of disclosure:                                  |              |
|   |              |

# Appendix 5: Sample Environmental Site Inspection Report

# Project Name Contract Number

| NAME:     | DATE:    |  |
|-----------|----------|--|
| TITLE:    | <br>DMA: |  |
| LOCATION: | GROUP:   |  |

## WEATHER:

| Project<br>Activity<br>Stage | Survey            |  |
|------------------------------|-------------------|--|
|                              | Design            |  |
|                              | Implementation    |  |
|                              | Pre-Commissioning |  |
|                              | Guarantee Period  |  |

| MONITORING ITEMS  | COMPLIANCE |
|---|------------|
| Compliance marked as Yes / No / Not applicable (NA) / Partially                       |            |
| Implemented (PI)  |            |
| EHS supervisor appointed by contractor and available on site                          |            |
| Construction site management plan (spoils, safety, schedule, equipment                |            |
| etc.,) prepared   |            |
| Traffic management plan prepared  |            |
| Dust is under control   |            |
| Excavated soil properly placed within minimum space                                   |            |
| Construction area is confined; no traffic/pedestrian entry observed                   |            |
| Surplus soil/debris/waste is disposed without delay                                   |            |
| Construction material (sand/gravel/aggregate) brought to site as & when required only |            |
| Tarpaulins used to cover sand & other loose material when transported by              |            |
| vehicles  |            |
| After unloading , wheels & undercarriage of vehicles cleaned prior to leaving         |            |
| the site  |            |
| No chance finds encountered during excavation   |            |
| Work is planned in consultation with traffic police                                   |            |
| Work is not being conducted during heavy traffic                                      |            |
| Work at a stretch is completed within a day (excavation, pipe laying &                |            |
| backfilling)  |            |
| Pipe trenches are not kept open unduly  |            |
| Road is not completely closed; work is conducted on edge; at least one line           |            |
| is kept open  |            |
| Road is closed; alternative route provided & public informed, information             |            |
| board provided  |            |
| Pedestrian access to houses is not blocked due to pipe laying                         |            |
| Spaces left in between trenches for access  |            |
| Wooden planks/metal sheets provided across trench for pedestrian                      |            |
| No public/unauthorized entry observed in work site                                    |            |

| MONITORING ITEMS  | COMPLIANCE |
|---|------------|
| Children safety measures (barricades, security) in place at works in        |            |
| residential areas   |            |
| Prior public information provided about the work, schedule and disturbances |            |
| Caution/warning board provided on site                                      |            |
| Guards with red flag provided during work at busy roads                     |            |
| Workers using appropriate PPE (boots, gloves, helmets, ear muffs etc)       |            |
| Workers conducting or near heavy noise work is provided with ear muffs      |            |
| Contractor is following standard & safe construction practices              |            |
| Deep excavation is conducted with land slip/protection measures             |            |
| First aid facilities are available on site and workers informed             |            |
| Drinking water provided at the site   |            |
| Toilet facility provided at the site  |            |
| Separate toilet facility is provided for women workers                      |            |
| Workers camps are maintained cleanly  |            |
| Adequate toilet & bath facilities provided                                  |            |
| Contractor employed local workers as far as possible                        |            |
| Workers camp set up with the permission of PIU                              |            |
| Adequate housing provided   |            |
| Sufficient water provided for drinking/washing/bath                         |            |
| No noisy work is conducted in the nights                                    |            |
| Local people informed of noisy work   |            |
| No blasting activity conducted  |            |
| Pneumatic drills or other equipment creating vibration is not used near     |            |
| old/risky buildings   |            |

# Signature

# Sign off

Name Position Name Position